PENNSYLVANIA BULLETIN

Volume 33 Number 51 Saturday, December 20, 2003 • Harrisburg, Pa. Pages 6197—6396

Agencies in this issue: The Governor The Courts Department of Aging Department of Agriculture Department of Banking Department of Education Department of Environmental Protection Department of General Services Department of Health Department of Labor and Industry **Department of Revenue** Fish and Boat Commission Independent Regulatory Review Commission Insurance Department Legislative Reference Bureau Pennsylvania Infrastructure Investment Authority Pennsylvania Municipal Retirement Board Pennsylvania Public Utility Commission Public School Employees' Retirement Board State Board of Education State Board of Nursing State Employee's Retirement Board 1111 1877 State Police Detailed list of contents appears inside.

PRINTED ON 100% RECYCLED PAPER



| Latest Pennsylvania Code Reporter (Master Transmittal Sheet): No. 349, December 2003 | CHANGE NOTICE If Information on mailing labels incorrect, please make changes in space provided below and mail to: FRY COMMUNICATIONS, INC. Attnn: Pennsylvania Bulletin 800 W. Church Rd. Mechanicsburg, PA 17055-3198 | CUSTOMER NUMBER (6 digit number above name) | NAME OF INDIVIDUAL | OFFICE NAME-TITLE | ADDRESS (Number and Street) | (City) (State) (Zip Code) | |
|---|--|---|--------------------|-------------------|-----------------------------|---------------------------|--|
| L | | | | | | | |

PENNSYLVANIA



BULLETIN

(ISSN 0162-2137)

Commonwealth of Pennsylvania, Legislative Reference Bureau, 647 Main Capitol Building, State & Third Streets, Harrisburg, Pa. 17120, under the policy supervision and direction of the Joint Committee on Documents pursuant to Part II of Title 45 of the Pennsylvania Consolidated Statutes (relating to publication and effectiveness of Commonwealth Documents). Subscription rate \$82.00 per year, postpaid to points in the United States. Individual copies \$2.50. Checks for subscriptions and individual copies should be made payable to "*Fry Communications, Inc.*" Periodicals postage paid at Harrisburg, Pennsylvania.

Orders for subscriptions and other circulation matters should be sent to:

Fry Communications, Inc. Attn: *Pennsylvania Bulletin* 800 W. Church Rd. Mechanicsburg, PA 17055-3198

Postmaster send address changes to:

FRY COMMUNICATIONS Attn: Pennsylvania Bulletin 800 W. Church Rd. Mechanicsburg, Pennsylvania 17055-3198 (717) 766-0211 ext. 2340 (800) 334-1429 ext. 2340 (toll free, out-of-State) (800) 524-3232 ext. 2340 (toll free, in State)

published weekly by Fry Communications, Inc. for the

Copyright © 2003 Commonwealth of Pennsylvania ISBN 0-8182-0004-9

Editorial preparation, composition, printing and distribution of the *Pennsylvania Bulletin* is effected on behalf of the Commonwealth of Pennsylvania by FRY COMMUNICATIONS, Inc., 800 W. Church Road, Mechanicsburg, Pennsylvania 17055-3198.

THE GOVERNOR

PROCLAMATION

Proclamation of disaster emergency 6207

THE COURTS

JUDICIAL SYSTEM GENERAL PROVISIONS

LOCAL COURT RULES

Beaver County

Local rules of civil procedure; no. 10130 of 2001 6209

Carbon County

Dauphin County

| Promulgation | of local | rules; no. | 1793 S | 1989 | 6215 |
|--------------|----------|------------|--------|------|------|
|--------------|----------|------------|--------|------|------|

Westmoreland County

| Orphans' Court rules; no. 65- | 96-214 |
|-------------------------------|--------|
|-------------------------------|--------|

EXECUTIVE AGENCIES

DEPARTMENT OF AGING

Notices

| PACE/PACENET | co-payement | schedules | 6230 |
|--------------|-------------|-----------|----------|
| | | | |

DEPARTMENT OF AGRICULTURE

Notices

DEPARTMENT OF BANKING

Notices

| Action on applications | 6230 |
|---|------|
| Freedom Credit Union community charter applica- | |
| tion; doc. no. APP-2003-01 | 6233 |

DEPARTMENT OF EDUCATION

Notices

Professional Standards and Practices Commission; application of Lindalee Slegelmilch for reinstatement of teaching certificates; doc. no. RE-03-02... 6233

DEPARTMENT OF ENVIRONMENTAL PROTECTION Proposed Rulemaking

| Small sources of NO _x , cement kilns and large internal combustion engines | 6226 |
|---|--------------|
| Notices | |
| Applications, actions and special notices Clean water State revolving fund; Federal FY 2002 | 6233 |
| and 2003 project priority list Extension of general permits for the beneficial use of sewage sludge by land application (PAG-7, PAG-8 and PAG-9) | |
| DEPARTMENT OF GENERAL SERVICES | |
| Notices | |
| State contracts information | 6392 |
| DEPARTMENT OF HEALTH | |
| Notices | |
| Applications for exception: | |
| Abington Memorial Hospital | |
| Chestnut Hill Hospital | 6283 |
| Clarion Hospital Frick Hospital and Westmoreland Regional Hos- | 6283 |
| pital | 6284 |
| Gettysburg Hospital | 6284 |
| Miners Medical Center | 6284 |
| SCCI Hospital | 6284 |
| St. Mary Medical Center Shamokin Area Community Hospital | 0200 6285 |
| Temple University School of Podiatric Medicine | |
| Ambulatory Surgical Center | 6285 |
| Wyomissing Hills Podiatric Surgical Center Requests for exception; long-term care nursing facil- | |
| ities | 6286 |
| Special supplemental nutrition program for women, infants and children (WIC Program) | 6286 |
| DEPARTMENT OF LABOR AND INDUSTRY | |
| Notices | |
| Current Prevailing Wage Act debarments | 6288 |
| Request for proposals to conduct telephone customer satisfaction surveys for Federally-funded workforce development programs | |
| DEPARTMENT OF REVENUE | |
| Rules and Regulations | |
| Corrective amendment to 61 Pa. Code § 32.2 | 6222 |
| Obsolete lottery regulations | 6224 |

Notices

Pennsylvania Magnificent 7's instant lottery game . . 6288 Realty Transfer Tax revised; 2002 common level ratio real estate valuation factors 6292

FISH AND BOAT COMMISSION

Notices

| Designatio | n of wild | trout stream | IS | 6292 |
|------------|-----------|--------------|--------------|------|
| Proposed | special | regulation | designations | and |
| redesign | ations | | | 6374 |

Now Available Online at http://www.pabulletin.com

INDEPENDENT REGULATORY REVIEW COMMISSION ..

| Notices Actions taken by the Commission | Order Physical ar tion requ |
|--|--|
| INSURANCE DEPARTMENT Notices | Service of r Telecommu Wholesale |
| Nationwide Mutual Fire Insurance Company; home- owners rate revision; rate filing | services p PUBLIC S BOARD |
| Review procedure hearings under the Unfair Insur- ance Practices Act | Notices Hearings so STATE BO |
| LEGISLATIVE REFERENCE BUREAU Notices | Notices Meetings so |
| Documents filed but not published 6379 PENNSYLVANIA INFRASTRUCTURE INVESTMENT AUTHORITY | STATE BC Rules and Oral orders |
| Notices Clean water State revolving fund; Federal FY 2002 and 2003 project priority list | STATE EM Notices |
| PENNSYLVANIA MUNICIPAL RETIREMENT BOARD Notices Hearings scheduled | Hearings so STATE PO Proposed |
| | |

PENNSYLVANIA PUBLIC UTILITY COMMISSION

Notices

| Order | 6381 |
|---|------|
| Physical and cyber security program self certifica- | |
| tion requirements for public utilities | 6382 |
| Service of notice of motor carrier applications Telecommunications (2 documents) | 6388 |
| Wholesale rate for resale of telecommunications | 0000 |
| services provided by Verizon Pennsylvania Inc | 6388 |
| PUBLIC SCHOOL EMPLOYEES' RETIREMENT BOARD | |
| Notices | |
| Hearings scheduled | 6390 |
| STATE BOARD OF EDUCATION | |
| Notices | |
| Meetings scheduled for 2004 | 6390 |
| STATE BOARD OF NURSING | |
| Rules and Regulations | |
| Oral orders | 6219 |
| STATE EMPLOYEES' RETIREMENT BOARD | |
| Notices | |
| Hearings scheduled | 6390 |
| STATE POLICE | |
| | |
| Proposed Rulemaking | |
| Administration of the Bureau of Liquor Control Enforcement; age compliance check program | |
| Administration of the Bureau of Liquor Control | |

READER'S GUIDE TO THE PENNSYLVANIA BULLETIN AND PENNSYLVANIA CODE

Pennsylvania Bulletin

The *Pennsylvania Bulletin* is the official gazette of the Commonwealth of Pennsylvania. It is published every week and includes a table of contents. A cumulative subject matter index is published quarterly.

The *Pennsylvania Bulletin* serves several purposes. First, it is the temporary supplement to the *Pennsylvania Code*, which is the official codification of agency rules and regulations and other statutorily authorized documents. Changes in the codified text, whether by adoption, amendment, repeal or emergency action must be published in the *Pennsylvania Bulletin*. Further, agencies proposing changes to the codified text do so in the *Pennsylvania Bulletin*.

Second, the *Pennsylvania Bulletin* also publishes: Governor's Executive Orders; State Contract Notices; Summaries of Enacted Statutes; Statewide and Local Court Rules; Attorney General Opinions; Motor Carrier Applications before the Public Utility Commission; Applications and Actions before the Department of Environmental Protection; Orders of the Independent Regulatory Review Commission; and other documents authorized by law.

The text of certain documents published in the *Pennsylvania Bulletin* is the only valid and enforceable text. Courts are required to take judicial notice of the *Pennsylvania Bulletin*.

Adoption, Amendment or Repeal of Regulations

Generally an agency wishing to adopt, amend or repeal regulations must first publish in the *Pennsylvania Bulletin* a Notice of Proposed Rulemaking. There are limited instances where the agency may omit the proposal step; they still must publish the adopted version.

The Notice of Proposed Rulemaking contains the full text of the change, the agency contact person, a fiscal note required by law and background for the action.

The agency then allows sufficient time for public comment before taking final action. An adopted proposal must be published in the *Pennsylvania* *Bulletin* before it can take effect. If the agency wishes to adopt changes to the Notice of Proposed Rulemaking to enlarge the scope, they must repropose.

Citation to the Pennsylvania Bulletin

Cite material in the *Pennsylvania Bulletin* by volume number and page number. Example: Volume 1, *Pennsylvania Bulletin*, page 801 (short form: 1 Pa.B. 801).

Pennsylvania Code

The *Pennsylvania Code* is the official codification of rules and regulations issued by Commonwealth agencies and other statutorily authorized documents. The *Pennsylvania Bulletin* is the temporary supplement to the *Pennsylvania Code*, printing changes as soon as they occur. These changes are then permanently codified by the *Pennsylvania Code Reporter*, a monthly, loose-leaf supplement.

The *Pennsylvania Code* is cited by title number and section number. Example: Title 10 *Pennsylvania Code*, § 1.1 (short form: 10 Pa.Code § 1.1).

Under the *Pennsylvania Code* codification system, each regulation is assigned a unique number by title and section. Titles roughly parallel the organization of Commonwealth government. Title 1 *Pennsylvania Code* lists every agency and its corresponding *Code* title location.

How to Find Documents

Search for your area of interest in the *Pennsylvania Code*.

The *Pennsylvania Code* contains, as Finding Aids, subject indexes for the complete *Code* and for each individual title, a list of Statutes Used As Authority for Adopting Rules and a list of annotated cases. Source Notes give you the history of the documents. To see if there have been recent changes, not yet codified, check the List of *Pennsylvania Code* Chapters Affected in the most recent issue of the *Pennsylvania Bulletin*.

The *Pennsylvania Bulletin* also publishes a quarterly List of Pennsylvania Code Sections Affected which lists the regulations in numerical order, followed by the citation to the *Pennsylvania Bulletin* in which the change occurred.

SUBSCRIPTION INFORMATION: (717) 766-0211 GENERAL INFORMATION AND FINDING AIDS: (717) 783-1530

Printing Format

Material proposed to be added to an existing rule or regulation is printed in **bold face** and material proposed to be deleted from such a rule or regulation is enclosed in brackets [] and printed in **bold face**. Asterisks indicate ellipsis of *Pennsylvania Code* text retained without change. Proposed new or additional regulations are printed in ordinary style face.

Fiscal Notes

Section 612 of The Administrative Code of 1929 (71 P. S. § 232) requires that the Office of Budget prepare a fiscal note for regulatory actions and administrative procedures of the administrative departments, boards, commissions or authorities receiving money from the State Treasury stating whether the proposed action or procedure causes a loss of revenue or an increase in the cost of programs for the Commonwealth or its political subdivisions; that the fiscal note be published in the *Pennsylvania Bulletin* at the same time as the proposed change is advertised; and that the fiscal note shall provide the following information: (1) the designation of the fund out of which the appropriation providing for expenditures under the action or procedure shall be made; (2) the probable cost for the fiscal year the program is implemented; (3) projected cost estimate of the program for each of the five succeeding fiscal years; (4) fiscal history of the program for which expenditures are to be made; (5) probable loss of revenue for the fiscal year of its implementation; (6) projected loss of revenue from the program for each of the five succeeding fiscal years; (7) line item, if any, of the General Appropriation Act or other appropriation act out of which expenditures or losses of Commonwealth funds shall occur as a result of the action or procedures; (8) recommendation, if any, of the Secretary of the Budget and the reasons therefor.

The required information is published in the foregoing order immediately following the proposed change to which it relates; the omission of an item indicates that the agency text of the fiscal note states that there is no information available with respect thereto. In items (3) and (6) information is set forth for the first through fifth fiscal years; in that order, following the year the program is implemented, which is stated. In item (4) information is set forth for the current and two immediately preceding years, in that order. In item (8) the recommendation, if any, made by the Secretary of Budget is published with the fiscal note. See 4 Pa. Code § 7.231 *et seq.* Where "no fiscal impact" is published, the statement means no additional cost or revenue loss to the Commonwealth or its local political subdivision is intended.

Reproduction, Dissemination or Publication of Information

Third parties may not take information from the *Pennsylvania Code* and *Pennsylvania Bulletin* and reproduce, disseminate or publish such information except as provided by 1 Pa. Code § 3.44. 1 Pa. Code § 3.44 reads as follows:

§ 3.44. General permission to reproduce content of Code and Bulletin.

Information published under this part, which information includes, but is not limited to, cross references, tables of cases, notes of decisions, tables of contents, indexes, source notes, authority notes, numerical lists and codification guides, other than the actual text of rules or regulations may be reproduced only with the written consent of the Bureau. The information which appears on the same leaf with the text of a rule or regulation, however, may be incidentally reproduced in connection with the reproduction of the rule or regulation, if the reproduction is for the private use of a subscriber and not for resale. There are no other restrictions on the reproduction of information published under this part, and the Commonwealth hereby consents to a reproduction.

List of Pa. Code Chapters Affected

The following numerical guide is a list of the chapters of each title of the *Pennsylvania Code* affected by documents published in the *Pennsylvania Bulletin* during 2003.

1 Pa. Code (General Provisions) **Proposed Rulemaking** 301 3501 305 3501 307 3501 309 3501 311 3501 4 Pa. Code (Administration) **Adopted Rules** 6 4886, 5070 **Proposed Rulemaking Statements of Policy** 1 (with correction) 4787, 5083, 5322, 5931 7 Pa. Code (Agriculture) **Adopted Rules** 45 6137 46 6137 53 6137 55 6137 59 4445 61 6

| 61 | |
|--|---------|
| 63 | |
| 78 | |
| 79 | |
| 80 | |
| 81 | |
| 106 | |
| Statements of Policy | |
| 133 | 2172 |
| 17 Pa. Code (Conservation and Nat Adopted Rules | , |
| 23 | |
| 51 | 4669 |
| 22 Pa. Code (Education) | |
| · · · · · · · · · · · · · · · · · · · | |
| Adopted Rules | 255 283 |
| Adopted Rules 4 | |
| Adopted Rules | |
| Adopted Rules 4 | 2980 |

| 12. | | | | | | | | | | | | | | | | | | | | | | | | | | 5 | 7: | 3 | 5 |
|-----|--|--|--|--|--|--|--|--|--|--|--|---|---|---|--|--|--|--|--|--|--|--|--|--|------|---|----|----|---|
| 14. | | | | | | | | | | | | | • | | | | | | | | | | | | | 4 | 3(| 0 | 6 |
| 73. | | | | | | | | | | | | • | • | • | | | | | | | | | | | | 2 | 88 | 8 | 5 |
| 215 | | | | | | | | | | | | | • | | | | | | | | | | | | | | 88 | 82 | 2 |

25 Pa. Code (Environmental Protection)

| Adopted Kules | |
|-----------------------------|------|
| 86 | 3608 |
| 93 1226, 1227, 5415, 5418, | 5420 |
| 109 | 5916 |
| 130 (with correction) 5297, | 5618 |

Proposed Rulemaking

| 86 | | 4554 |
|---|-------|------|
| 89 | | 4554 |
| 93 (with correction) | | |
| 109 (with correction) 1234, 1239, 1350, 3 | 3609, | 3730 |
| 121 | | 6226 |
| 129 | | |
| 145 | | |
| 215 | | |
| 216 | | |
| 217 | | 4393 |
| 218 | | |
| 219 | | 4393 |
| 220 | | |
| 221 | | |
| 223 | | |
| 224 | | |
| 225 | | |
| 226 | | |
| 227 | | 4393 |
| 228 | | 4393 |
| 230 | | |
| 240 | | |
| 271 | | |
| 287 | | 2880 |

Proposed Statements of Policy

| 28 | Pa. | Code | (Health | and | Safety) |
|----|-----|------|---------|-----|---------|
|----|-----|------|---------|-----|---------|

Adopted Rules

| 912 | | | | • | • | • | • | • | • | • | • | • | • | • | • | • | • | • | • | • | • | | | • | • | • | • | • | • | • | • | • | • | • | • | • | 2 | 28 | 65 | 5 |
|------|------|--|--|---|---|---|---|---|---|---|---|---|---|---|---|---|---|---|---|---|---|--|--|---|---|---|---|---|---|---|---|---|---|---|---|---|---|-----|----|---|
| 1101 | | | | | • | | | | | | | | | | | | | | | | | | | | | | | | | | | | | | | | 4 | 190 |)(|) |
| 1103 | | | | | • | | | | | | | | | | | | | | | | | | | | | | | | | | 4 | 4 | 9 | 0 | 0 | , | 5 | 508 | 8(|) |
| 1105 | | | | • | • | | | | | | | | | | | | | | | | | | | | | | | | | | | | | | | | 4 | 190 | 00 |) |
| 1107 | | | | • | • | | | | | | | | | | | | | | | | | | | | | | | | | | | | | | | | 4 | 190 | 00 |) |
| 1109 | | | | | | | | | | | | | | | | | | | | | | | | | | | | | | | | | | | | | 4 | 190 |)(|) |
| 1113 | | | | | | | | | | | | | | | | | | | | | | | | | | | | | | | | | | | | | 4 | 190 | 00 |) |

Proposed Rulemaking

| 25 | | 169 |
|------|--|-----|
| 1001 | | 450 |
| 1003 | $\dots \dots $ | 450 |
| | $\dots \dots $ | |
| 1007 | $\dots \dots $ | 450 |
| 1051 | | 450 |

Statements of Policy

PENNSYLVANIA BULLETIN, VOL. 33, NO. 51, DECEMBER 20, 2003

6204

| 31 Pa. Code (Insurance) Adopted Rules | |
|--|---|
| 115 | |
| 165 | . 24 |
| Proposed Rulemaking | |
| 84d | |
| | 1917 |
| 34 Pa. Code (Labor and Industry) | |
| Adopted Rules | 25 |
| 101 | |
| 37 Pa. Code (Law) | |
| Adopted Rules | |
| 11 | |
| 13 | |
| 21 4 | 1074 |
| 31 | |
| 33 | |
| 51 4 | 1074 |
| 53 | |
| 55 | |
| 58 4 | 1074 |
| 59 | |
| 421 | |
| 431 1 | |
| Proposed Rulemaking | |
| 23 | |
| 20 | 5227 |
| 41 | 6228 |
| 41 | 6228 1246 |
| 41 6 203 1 49 Pa. Code (Professional and Vocational Standards) | 6228 1246 |
| 41 | 3228 1246 |
| 41 6 203 1 49 Pa. Code (Professional and Vocational Standards) Adopted Rules 9 21 | 5228 1246) . 28 5219 |
| 41 6 203 1 49 Pa. Code (Professional and Vocational Standards) Adopted Rules 9 21 29 5 | 5228 1246 . 28 5219 5916 |
| 41 6 203 1 49 Pa. Code (Professional and Vocational Standards) Adopted Rules 9 21 29 5 31 5 | 5228 1246 . 28 5219 5916 5920 |
| 41 6 203 1 49 Pa. Code (Professional and Vocational Standards) Adopted Rules 9 21 29 5 | 5228 1246 . 28 5219 5916 5920 2869 |
| 41 6 203 1 49 Pa. Code (Professional and Vocational Standards) Adopted Rules 9 21 29 531 36 358, 2476, 2 49 1 | 5228 1246 . 28 5219 5916 5920 2869 |
| 41 6 203 1 49 Pa. Code (Professional and Vocational Standards) Adopted Rules 9 21 29 53 36 358, 2476, 2 49 1 Proposed Rulemaking 1 | 3228 1246 . 28 3219 5916 5920 2869 1346 4685 |
| 41 6 203 1 49 Pa. Code (Professional and Vocational Standards) Adopted Rules 9 21 29 53 36 358, 2476, 24 49 1 Proposed Rulemaking 1 1 4 3 4 | 5228 1246 . 28 5219 5916 5920 2869 1346 1685 1685 |
| 41 6 203 1 49 Pa. Code (Professional and Vocational Standards) Adopted Rules 9 21 29 53 36 358, 2476, 2 49 1 Proposed Rulemaking 1 1 4 3 4 9 4 | 5228 1246 . 28 5219 5916 5920 2869 1346 1685 1685 1116 |
| 41 6 203 1 49 Pa. Code (Professional and Vocational Standards) Adopted Rules 9 21 29 5 31 5 36 358, 2476, 2 49 1 Proposed Rulemaking 1 13 1358, 4 15 5 | 3228 3228 3219 5916 5920 2869 1346 4685 1116 4569 5740 |
| 41 6 203 1 49 Pa. Code (Professional and Vocational Standards) Adopted Rules 9 21 29 5 31 5 36 358, 2476, 2 49 1 Proposed Rulemaking 1 13 1358, 4 15 1 19 1124, 4 | 3228 3228 1246 3219 5916 5920 2869 1346 4685 4685 1116 4569 5740 4687 |
| 41 6 203 1 49 Pa. Code (Professional and Vocational Standards) Adopted Rules 9 21 29 5 31 5 36 358, 2476, 2 49 1 Proposed Rulemaking 1 13 1358, 4 15 1 19 1124, 4 21 4 | 5228 5228 5219 5916 5920 2869 1346 1685 1116 1569 5740 1687 1462 |
| 41 6 203 1 49 Pa. Code (Professional and Vocational Standards) Adopted Rules 9 21 29 5 31 5 36 358, 2476, 2 49 1 Proposed Rulemaking 1 13 1358, 4 15 1 19 1124, 4 21 4 23 1118, 1120, 4 31 1 | 3228 3219 5916 5920 2869 1346 4685 51116 4569 5740 4687 4462 4464 1359 |
| 41 6 203 1 49 Pa. Code (Professional and Vocational Standards) Adopted Rules 9 21 29 5 31 5 36 358, 2476, 2 49 1 Proposed Rulemaking 1 13 1358, 4 19 1124, 4 21 23 23 1118, 1120, 4 31 135 | 3228 3219 5916 5920 2869 1346 4685 51116 1569 5740 4687 4462 4464 1359 4571 |
| 41 6 203 1 49 Pa. Code (Professional and Vocational Standards) Adopted Rules 9 21 29 5 31 358, 2476, 2 49 1 Proposed Rulemaking 1 13 1358, 4 19 1124, 4 21 23 23 1118, 1120, 4 31 135 40 1715, 5 | 3228 3219 5916 5920 2869 1346 4685 51116 1569 5740 4687 4462 4464 1359 4571 |
| 41 6 203 1 49 Pa. Code (Professional and Vocational Standards) Adopted Rules 9 21 29 53 36 358, 2476, 249 49 1 Proposed Rulemaking 1 13 1358, 476, 49 19 1124, 42 21 23 13 1358, 4176, 54 149 11124, 42 15 1118, 1120, 43 16 1118, 1120, 43 1715, 5 5 Statements of Policy | 3228 3219 5916 5920 2869 1346 4685 4685 1116 4569 5740 4462 4464 4359 4571 5771 5742 |
| 41 6 203 1 49 Pa. Code (Professional and Vocational Standards) Adopted Rules 9 21 29 53 36 358, 2476, 249 49 1 Proposed Rulemaking 1 1 1 9 1 13 1358, 4 19 1124, 4 21 4 23 1118, 1120, 4 31 1715, 5 Statements of Policy 27 | 3228 3219 5916 5920 2869 1346 4685 4685 1116 4569 5740 4462 4464 4359 4571 5771 5742 |
| 41 6 203 1 49 Pa. Code (Professional and Vocational Standards) Adopted Rules 9 21 29 53 36 358, 2476, 249 49 1 Proposed Rulemaking 1 1 49 13 1358, 476, 249 149 11124, 476, 249 13 1358, 476, 249 149 11124, 476, 249 15 11124, 476, 249 16 11124, 476, 249 17 1118, 1120, 476, 249 18 1118, 1120, 476, 240 19 1118, 1120, 476, 240 1118, 1120, 476, 240 11118, 1120, 476, 240 1118, 1120, 476, 240 11118, 1120, 476, 240 1118, 1120, 476, 277 11118, 1120, 476, 240 1118, 1120, 476, 277 11118, 1120, 476, 240 1118, 1120, 476, 277 11118, 1120, 476, 240 1118, 1120, 476, 277 11118, 1120, 476, 240 11118, 1120, 476, 276, 276, 276, 276, 276, 276, 276, 2 | 3228 3219 5916 5920 2869 1346 4685 4685 1116 4569 5740 4462 4464 4359 4571 5771 5742 |
| 41 6 203 1 49 Pa. Code (Professional and Vocational Standards) Adopted Rules 9 21 29 6 31 6 36 358, 2476, 2 49 358, 2476, 2 49 1 Proposed Rulemaking 1 1 1358, 4 15 1358, 4 19 1124, 4 21 23 40 1715, 5 Statements of Policy 27 27 5 52 Pa. Code (Public Utilities) Adopted Rules | 3228 3228 3219 5916 5920 2869 1346 4685 51116 4569 5740 4687 4462 4464 1359 1571 5742 5202 |
| 41 6 203 1 49 Pa. Code (Professional and Vocational Standards) Adopted Rules 9 21 29 53 36 358, 2476, 249 49 1 Proposed Rulemaking 1 1 49 13 1358, 476, 249 149 11124, 476, 249 13 1358, 476, 249 149 11124, 476, 249 15 11124, 476, 249 16 11124, 476, 249 17 1118, 1120, 476, 249 18 1118, 1120, 476, 240 19 1118, 1120, 476, 240 1118, 1120, 476, 240 11118, 1120, 476, 240 1118, 1120, 476, 240 11118, 1120, 476, 240 1118, 1120, 476, 277 11118, 1120, 476, 240 1118, 1120, 476, 277 11118, 1120, 476, 240 1118, 1120, 476, 277 11118, 1120, 476, 240 1118, 1120, 476, 277 11118, 1120, 476, 240 11118, 1120, 476, 276, 276, 276, 276, 276, 276, 276, 2 | 5228 5228 5219 5916 5920 2869 1346 4685 5740 4685 5740 1571 5742 5202 5923 |
| 41 6 203 1 49 Pa. Code (Professional and Vocational Standards) Adopted Rules 9 21 29 53 36 358, 2476, 249 49 1 Proposed Rulemaking 1 1 1358, 2476, 249 9 14 9 15 13 1358, 2476, 249 149 15 15 1358, 2476, 249 16 1358, 2476, 249 17 1100, 247 18 1124, 247 19 1124, 247 21 1118, 1120, 247 21 1118, 1120, 247 21 1118, 1120, 247 22 1118, 1120, 247 23 1118, 1120, 247 240 1715, 557 Statements of Policy 27 27 52 52 Pa. Code (Public Utilities) Adopted Rules 57 57 57 | 3228 3228 1246 3219 5916 5920 2869 1346 4685 4685 1116 4685 4685 |

Proposed Rulemaking

| 53 | |
|----|-------------------|
| 54 | |
| 57 | (with correction) |
| | |

55 Pa. Code (Public Welfare) Adopted Rules 183

| Adopted Rules | |
|------------------------|---|
| 183 | 1 |
| 1101 (with correction) | 1 |
| 4225 | 1 |
| 4226 | 1 |

58 Pa. Code (Recreation) Adopted Rules

| 51 |
|--|
| |
| 53 1228 |
| 61 1229, 5705 |
| 63 1468, 4447, 5704 |
| 65 1229, 3496, 4074, 5705, 6061 |
| 69 |
| 71 |
| 73 |
| 75 |
| 77 |
| |
| 91 |
| 93 1348 |
| 97 5925, 6061 |
| 109 |
| 111 1231, 3496 |
| 117 |
| 131 |
| 135 |
| |
| 137 (with correction) 1470, 1471 |
| 139 2872, 2878 |
| 141 (with correction)1473, 2749, 2751, 2752, 2753, |
| 2871, 5316, 5317, 5318 |
| 143 1475, 2753, 5314, 5319 |
| 147 1714, 2748, 2754, 5314, 5320 |
| 147 1714, 2740, 2754, 5514, 5520 |

Proposed Rulemaking

| 51 |
|---|
| 01 |
| 61 |
| 63 2757, 2762, 3126, 3992, 5081, 5927 |
| 65 1479, 2757, 2760, 3127, 3992, 4076, 5927 |
| 69 1479, 2757, 3127, 3992 |
| 71 2762 |
| 73 2762 |
| 75 1479 |
| 77 |
| 91 |
| 93 5081, 5927 |
| 97 |
| 105 |
| 109 |
| 111 |
| 117 |
| 131 |
| 135 |
| |
| 137 4680 |
| 139 |
| 141 1103, 1351, 1353, 1355, 1357, 2590, 2591, |
| 2881, 2882, 4680 |
| 143 1357, 1484, 2589, 2883 |
| 147 1350, 2589, 2884, 4682 |
| 147b |
| 147c |
| |
| Statements of Dollary |

Statements of Policy

Proposed Statements of Policy

| 57 | |
|----|--|
| 57 | |

61 Pa. Code (Revenue) Adontad Bulas

| Adopted Rules |
|---------------|
| 32 |
| 34 2756 |
| 71 1842 |
| 85 1842 |
| 815 1845 |
| 817 6224 |
| 831 6224 |
| 867 6224 |
| 868 6224 |
| 869 6224 |
| 951 3124 |

64 Pa. Code (Securities)

Adopted Rules

| 102 | (with | correction). | | 3365, 3500 |
|-----|-------|--------------|------|----------------|
| 202 | (with | correction). | | 3365, 3500 |
| 203 | (with | correction). | | 3365, 3500 |
| 204 | (with | correction). | | 3365, 3500 |
| 207 | (with | correction). | | 3365, 3500 |
| 305 | (with | correction). | | 3365, 3500 |
| 606 | (with | correction). | | 3365, 3500 |
| | | | | |

Proposed Rulemaking

| i ioposeu mulemaning | |
|----------------------|-----|
| 102 | 884 |
| 202 | 884 |
| 203 | 884 |
| 204 | 884 |
| 207 | 884 |
| 305 | 884 |
| 606 | 884 |
| | |

67 Pa. Code (Transportation)

Adopted Rules

| 71 | 817 |
|-------|-----|
| 171 5 | 817 |
| 175 5 | 817 |
| 177 | 706 |
| 449 | 378 |

Proposed Rulemaking

| i roposeu Kulemaking | | | |
|--|--|--|--|
| 83 | | | |
| 175 4175 | | | |
| 201 | | | |
| 203 1930 | | | |
| 211 | | | |
| 212 | | | |
| Statements of Policy | | | |
| 102 1624 | | | |
| 204 1361, 5619 | | | |
| Proposed Statements of Policy 41 | | | |
| 41 2009 | | | |
| 201 Pa. Code (Rules of Judicial Administration) Adopted Rules | | | |
| 3 | | | |
| 7 634 | | | |
| 17 1926 | | | |
| 19 1711 | | | |
| 204 Pa. Code (Judicial System General Provisions) Adopted Rules | | | |
| Adopted Rules | | | |
| | | | |
| Adopted Rules | | | |

Proposed Rulemaking 81 3306, 5602 401 2468 207 Pa. Code (Judicial Conduct) **Adopted Rules Proposed Rulemaking** 210 Pa. Code (Appellate Procedure) **Adopted Rules** 35 2973, 5075 65 5075, 5913 67 2973 **Proposed Rulemaking** 15 2259 17 3603 33 3603 225 Pa. Code (Rules of Evidence) **Adopted Rules Proposed Rulemaking** 231 Pa. Code (Rules of Civil Procedure) **Adopted Rules** 200 634, 748, 1712, 2356, 2974, 4071, 5506 1000 748, 751, 1450, 1926, 2356, 2587, 2974, 5506 2350 1927 **Proposed Rulemaking** 1000 5174, 5175 2250 5175 PENNSYLVANIA BULLETIN, VOL. 33, NO. 51, DECEMBER 20, 2003

71 6208

6206

234 Pa. Code (Rules of Criminal Procedure) **Adopted Rules**

| 1 | 1324, 4287 |
|----|------------|
| 4 | |
| 7 | 1927, 4436 |
| 10 | 3363 |

Proposed Rulemaking

| 1 | |
|---|------|
| 2 | |
| | |
| 6 | |
| 7 | |

237 Pa. Code (Juvenile Rules)

Proposed Rulemaking

| r roposeu Kulemaking | | |
|--|--|--|
| 1 | | |
| 2 | | |
| 3 1581 | | |
| 4 | | |
| 5 1581 | | |
| 6 1581 | | |
| 8 1581 | | |
| 246 Pa. Code (Minor Court Civil Rules) | | |

Adopted Rules

| nuopteu nuies | |
|---------------|----|
| 100 | 67 |
| 200 46 | 63 |

| 300 | | | 3491, 4663 |
|-----|------|------|------------|
| 400 | | | |
| 500 | | | |

Proposed Rulemaking

| 000 ¹ | 8 | |
|------------------|---------|------|
| 200 | | 1892 |
| 300 | | 1892 |
| 400 | 4892, 5 | 6076 |
| 500 | | 1892 |
| 600 | | 753 |
| 1000 | | 753 |

249 Pa. Code (Philadelphia Rules)

3606, 5814

252 Pa. Code (Allegheny County Rules)

255 Pa. Code (Local Court Rules) Unclassified14, 17, 200, 341, 540, 635, 758 873, 874, 875, 878, 879, 880, 1221, 1450, 1713, 873, 874, 875, 878, 879, 880, 1221, 1430, 1713, 1838, 1929, 2045, 2047, 2168, 2270, 2272, 2374, 2375, 2376, 2474, 2588, 2857, 2858, 2862, 2864, 2977, 2978, 3123, 3494, 3728, 3729, 4073, 4159, 4439, 4666, 4785, 4897, 5077, 5078, 5176, 5295, 5296, 5412, 5413, 5512, 5513, 5514, 5515, 5525, 5526, 5412, 5413, 5512, 5513, 5514, 5515, 5525, 5526, 5412, 5413, 5512, 5513, 5514, 5515, 5525, 5526, 5412, 5413, 5512, 5513, 5514, 5515, 5525, 5526, 5412, 5413, 5512, 5513, 5514, 5515, 5525, 5526, 5412, 5413, 5512, 5513, 5514, 5515, 5525, 5526, 5412, 5413, 5512, 5513, 5514, 5515, 5525, 5526, 5412, 5413, 5512, 5513, 5514, 5515, 5525, 5526, 5412, 5413, 5512, 5513, 5514, 5515, 5525, 5526, 5412, 5413, 5512, 5513, 5514, 5515, 5525, 5526, 5412, 5413, 5512, 5513, 5514, 5515, 5525, 5526, 5412, 5413, 5512, 5513, 5514, 5515, 5525, 5526, 5412, 5414, 5515, 5525, 5514, 5515, 5525, 5514, 5515, 5525, 5514, 5515, 5525, 5514, 5515, 5525, 5514, 5515, 5525, 5514, 5515, 5525, 5514, 5515, 5525, 5515, 5514, 5515, 5525, 5514, 5515, 5525, 5515, 5525, 5514, 5515, 5525, 5515, 5515, 5525, 5514, 5515, 5525, 5514, 5515, 5525, 5515, 5515, 5525, 5515, 5525, 5515, 5525, 5515, 5515, 5525, 5515, 5515, 5515, 5515, 5515, 5515, 5515, 5515, 5515, 5515, 5515, 5525, 5515, 5515, 5515, 5515, 5515, 5515, 5515, 5525, 5515, 5515, 5515, 5515, 5515, 5515, 5515, 5525, 5515, 5526, 5616, 5696, 5698, 5701, 5702, 5814, 5815, 6043, 6209, 6210, 6215, 6218

GOVERNOR'S OFFICE

Proclamation of Disaster Emergency

December 5, 2003

Whereas, investigations made at my direction have disclosed that localized and unusually high winds and heavy rains in parts of Southwestern Pennsylvania on November 19th and 20th have resulted in extensive damage to private homes and caused other adverse impacts upon the general population of Southwestern Pennsylvania; and

Whereas, as the storm waters receded, the extent of damage to private homes was revealed; and

Whereas, the serious impact of this storm and both the immediate and long-term effect on homeowners represents a major hardship requiring a comprehensive federal, state, and local partnership for effective recovery; and

Whereas, the emergency situation has been of such magnitude and severity as to render essential the Commonwealth's supplementation of county and municipal efforts and resources and the activation of all applicable state, county, and municipal emergency response plans.

Now Therefore, pursuant to the provisions of Subsection 7301(c) of the Emergency Management Services Code (35 Pa.C.S. § 7101 et seq.), I do hereby proclaim the existence of a disaster emergency in Greene County, and in accordance with the State Emergency Operations Plans, I direct all Commonwealth departments and agencies to utilize all available resources and personnel as is deemed necessary to cope with the magnitude and severity of this emergency situation.

Further, I have directed that the emergency response and recovery aspects of all the Commonwealth departments and agencies and all applicable county, municipal, and other disaster emergency response and recovery plans be activated and that all state, county, and municipal actions taken to implement those plans be coordinated through the Pennsylvania Emergency Management Agency.

Given under my hand and the Seal of the Governor, at the city of Harrisburg, this 5th day of December in the year of our Lord, two thousand three and of the Commonwealth, the two hundred and twenty-eighth.

Edund G. fondal

Governor

[Pa.B. Doc. No. 03-2382. Filed for public inspection December 19, 2003, 9:00 a.m.]

THE COURTS

Title 204—JUDICIAL SYSTEM GENERAL PROVISIONS

PART IV. ADMISSION TO PRACTICE LAW [204 PA. CODE CH. 71]

Amendment of Rule 402 of the Pennsylvania Bar Admission Rules; No. 321 Supreme Court Rules; Doc. No. 1

Order

Per Curiam:

And Now, this 9th day of December, 2003, Rule 402 of the Pennsylvania Bar Admission Rules is amended to read as follows.

To the extent that notice of proposed rulemaking would be required by Pennsylvania Rule of Judicial Administration No. 103 or otherwise, the immediate amendment of Pa. B.A.R. 402 is hereby found to be required in the interest of justice and efficient administration.

This Order shall be processed in accordance with Pennsylvania Rule of Judicial Administration No. 103(b) and shall be effective immediately.

Annex A

TITLE 204. JUDICIAL SYSTEM GENERAL PROVISIONS

PART IV. ADMISSION TO PRACTICE LAW

CHAPTER 71. PENNSYLVANIA BAR ADMISSION RULES

Subchapter D. MISCELLANEOUS PROVISIONS

Rule 402. Confidentiality.

Except as otherwise prescribed in these rules, the actions and records of the Board shall not be open to inspection by the public. The Board may, however, publish a list of the names of applicants who successfully completed the bar examination administered by the Board, and may [,]:

(1) upon request from the dean of a law school, furnish the law school with the names of applicants from the law school who did not successfully complete the bar examination, provided the law school has agreed to only use such information internally within the law school and not to disclose the names of students who failed the bar examination to any person or organization outside of the law school, and

(2) upon written request from a state or county bar association located within this commonwealth, furnish such bar association with the names and addresses of those applicants who have successfully completed the bar examination administered by the board and who have not objected to the release of such information, provided the bar association has agreed to only use such information for purposes of offering applicants membership in and services provided by or through the bar association.

[Pa.B. Doc. No. 03-2383. Filed for public inspection December 19, 2003, 9:00 a.m.]

PART VII. ADMINISTRATIVE OFFICE OF PENNSYLVANIA COURTS

[204 PA. CODE CH. 211]

Promulgation of Consumer Price Index and Judicial Salaries pursuant to Act 51 of 1995; No. 259 Judicial Administration; Doc. No. 1

Order

Per Curiam:

And Now, this 4th day of December, 2003, pursuant to Article V, Section 10(c) of the Pennsylvania Constitution and Section 1721 of the Judicial Code, 42 Pa.C.S. § 1721, it is hereby Ordered that the Court Administrator of Pennsylvania is authorized to obtain and publish in the Pennsylvania Bulletin the percentage increase in the Philadelphia-Wilmington-Atlantic City, PA-NJ-DE-MD, Consumer Price Index for All Urban Consumers (CPI-U) for the most recent 12-month period and the judicial salary amounts effective January 1, 2004, as required by Act 51 of 1995, amending the Public Official Compensation Law, Act of September 30, 1983 (P. L. 160, No. 39), 65 P. S. § 366.1 et seq.

Annex A

TITLE 204. JUDICIAL SYSTEM PROVISIONS PART VII. ADMINISTRATIVE OFFICE OF PENNSYLVANIA COURTS

CHAPTER 211. JUDICIAL SALARIES

Pursuant to Article V, Section 10(c) of the Pennsylvania Constitution and Section 1721 of the Judicial Code, 42 Pa.C.S. § 1721, the Supreme Court of Pennsylvania has authorized the Court Administrator to obtain and publish in the *Pennsylvania Bulletin* the percentage increase in the Consumer Price Index for the most recent 12-month period and the judicial salaries effective January 1, 2004, as required by Act 51 of 1995, amending the Public Official Compensation Law, Act of September 30, 1983 (P. L. 160, No. 39), 65 P. S. § 366.1 et seq. See, No. 259 Judicial Administration Docket No. 1.

The Court Administrator of Pennsylvania reports that the percentage of increase in the Philadelphia-Wilmington-Atlantic City, PA-NJ-DE-MD, Consumer Price Index for All Urban Consumers (CPI-U), for the 12-month period ending October 2003, was 2.4 percent. (See, U. S. Department of Labor, Bureau of Labor Statistics, Series CUURA102SAO, Tuesday, November 18, 2003).

The Court Administrator of Pennsylvania also reports that the following judicial salaries are adopted to implement Act 51 of 1995:

Section 2.1. Judicial salaries **effective January 1**, **2004**.

(a) *Supreme Court.*—The annual salary of the Chief Justice of the Supreme Court shall be \$146,813 and the annual salary of each of the other justices of the Supreme Court shall be \$142,936.

(b) *Superior Court.*—The annual salary of the President Judge of the Superior Court shall be \$140,549 and the annual salary of the other judges of the Superior Court shall be \$138,459.

(c) *Commonwealth Court.*—The annual salary of the President Judge of the Commonwealth Court shall be \$140,549. The annual salary of each of the other judges of the Commonwealth Court shall be \$138,459.

(d) *Courts of common pleas.*—

(1) The annual salary of a president judge of a court of common pleas shall be fixed in accordance with the following schedule:

(i) Allegheny County, \$126,523.

(ii) Philadelphia County, \$127,120.

(iii) Judicial districts having six or more judges, \$125,330.

(iv) Judicial districts having three to five judges, \$124,733.

(v) Judicial districts having one or two judges, \$124,135.

(vi) Administrative judges of the divisions of the Court of Common Pleas of Philadelphia County with divisions of six or more judges, \$125,330.

(vii) Administrative judges of the divisions of the Court of Common Pleas of Philadelphia County with divisions of five or less judges, \$124,733.

(viii) Administrative judges of the divisions of the Court of Common Pleas of Allegheny County with divisions of six or more judges, \$125,330.

(ix) Administrative judges of the divisions of the Court of Common Pleas of Allegheny County with divisions of five or less judges, \$124,733.

(2) The other judges of the courts of common pleas shall be paid an annual salary of \$124,135.

(e) *Philadelphia Municipal Court.*—The President Judge of the Philadelphia Municipal Court shall receive an annual salary of \$122,942. The annual salary for the other judges of the Philadelphia Municipal Court shall be \$120,854.

(f) *Philadelphia Traffic Court.*—The President Judge of the Philadelphia Traffic Court shall receive an annual salary of \$65,650. The annual salary for the other judges of the Philadelphia Traffic Court shall be \$65,054.

(g) *District justices.*—A district justice shall receive an annual salary payable by the Commonwealth of \$61,472.

(h) Senior judges.—The compensation of the senior judges pursuant to 42 Pa.C.S. § 4121 (relating to assignment of judges) shall be \$380 per day. In any calendar year the amount of compensation which a senior judge shall be permitted to earn as a senior judge shall not when added to retirement income paid by the Commonwealth for such senior judge exceed the compensation payable by the Commonwealth to a judge then in regular active service on the court from which said senior judge retired. A senior judge who so elects may serve without

being paid all or any portion of the compensation provided by this section.

[Pa.B. Doc. No. 03-2384. Filed for public inspection December 19, 2003, 9:00 a.m.]

Title 255—LOCAL COURT RULES

BEAVER COUNTY

Local Rules of Civil Procedure; No. 10130 of 2001

Order

Beaver County Local Rule Nos. 229(A) and 229(B) are amended to read as follows.

This Order and the following amended rules shall be effective thirty (30) days after publication in the *Pennsylvania Bulletin.* The Court Administrator of Beaver County shall submit seven (7) certified copies of this Order and the following rules to the Administrative Office of Pennsylvania Courts, two (2) certified copies to the Legislative Reference Bureau for publication in the *Pennsylvania Bulletin*, one (1) certified copy to the Civil Procedural Rules Committee of the Pennsylvania Supreme Court, one (1) certified copy with the Beaver County Law Library and one (1) with the Prothonotary of Beaver County to be kept for public inspection and copying.

By the Court

ROBERT E. KUNSELMAN, President Judge

L.R. 229A

(F) Upon receipt of the Rule to Show Cause, the Petition and its supporting documentation required by paragraph (E)(2) above, the Released Party shall have twenty (20) days to file an Answer to the Rule and thereafter shall conduct discovery and appear for a hearing, if the Court deems it necessary. If the Court finds that the Released Party has violated this local rule and that there is no material dispute as to the terms of the settlement or the terms of the release, the Court shall impose sanctions in the form of simple interest calculated at the rate equal to the prime rate as listed in the first edition of the Wall Street Journal published for the calendar year last preceding the date on which the Petition was filed, running from the twenty-first day to the date of delivery of the settlement funds; reasonable attorneys' fees incurred in the preparation and presentation of the Petition and any subsequent action related thereto; and such other sanction as the Court deems necessary, including liquidated damages not in excess of 10% of the settlement funds.

L.R. 229B

(F) Upon receipt of the Rule to Show Cause, the Petition and its supporting documentation required by paragraph (E) above, the Non-prevailing Party shall have twenty (20) days to file an Answer to the Rule and thereafter shall conduct discovery and appear for a hearing, if the Court deems necessary. If the Court finds that the Non-prevailing Party has violated this local rule and that there is no material dispute as to the terms of the award, the Court shall impose sanctions in the form of simple interest calculated at the rate equal to the

PENNSYLVANIA BULLETIN, VOL. 33, NO. 51, DECEMBER 20, 2003

prime rate as listed in the first edition of the Wall Street Journal published for the calendar year last preceding the date on which the Petition was filed, running from the thirty-fifth day to the date of delivery of the award; reasonable attorneys' fees incurred in the preparation and presentation of the Petition and any subsequent action related thereto; and such other sanction as the Court deems necessary, including liquidated damages not in excess of 10% of the award.

[Pa.B. Doc. No. 03-2385. Filed for public inspection December 19, 2003, 9:00 a.m.]

CARBON COUNTY

Amendment of Local Rules of Civil Procedure L1915.4—Prompt Disposition of Custody Cases; Mandatory Education Program for Parents in Custody Matters and L1915.4-1—Alternative Hearing Procedures for Partial Custody or Visitation Cases; No. 01-1115

Administrative Order 22-2003

And Now, this 5th day of December, 2003, in order to administratively provide mandatory education program dates and procedures for 2004, it is hereby

Ordered and Decreed that effective immediately, the Carbon County Court of Common Pleas hereby Amends Local Rule of Civil Procedure L1915.4 governing the prompt disposition of custody cases and the mandatory education program for parents in custody matters and Local Rule of Civil Procedure L1915.4-1 governing Alternative Hearing Procedures for Partial Custody or Visitation Cases.

The Carbon County District Court Administrator is *Ordered* and *Directed* to do the following:

1. File seven (7) certified copies of this Administrative Order with the Administrative Office of Pennsylvania Courts.

2. File two (2) certified copies and one (1) diskette with the Legislative Reference Bureau for publication in the *Pennsylvania Bulletin*.

3. File one (1) certified copy with the Pennsylvania Civil Procedural Rules Committee.

4. Forward one (1) copy for publication in the Carbon County Law Journal.

5. Forward one (1) copy to the *Carbon County Law Library*.

6. Keep continuously available for public inspection a copy of the Order in the Prothonotary's Office.

By the Court

RICHARD W. WEBB, President Judge

Rule L1915.4 Prompt Disposition of Custody Cases. Mandatory Education Program for Parents in Custody Matters.

1. Upon the filing of any claim for custody, the moving party shall deposit with the Prothonotary the sum of \$300.00 unless excused by the Court.

2. All actions commenced under these rules shall be scheduled for an initial conference. The initial conference

shall be held to focus on issues of fact and law and to explore the possibility of a negotiated settlement and consent order.

3. A continuance of the initial conference may be granted by the Court upon good cause shown.

4. If the parties agree on a custodial arrangement, two hundred dollars shall be refunded to the depositing party and a consent order shall be entered in substantially the same form as set forth in "Form A" following Carbon County Local Rule L1915.7.

5. If the parties are unable to agree, the hearing officer shall immediately schedule a hearing.

6. At the conclusion of the pre-hearing conference, the hearing officer shall prepare a recommended Interim Order which said officer believes is in the best interest of the child(ren) and forward it to the Court within 10 days of the pre-hearing conference. The Interim Order shall require the parties to file a Pre-Trial Memorandum with the Prothonotary's Office within five (5) days prior to hearing, and shall contain the following:

(A) A clear concise statement of the principal custody issues to be resolved by the Court;

(B) Principles of law to be applied;

(C) List of witnesses to be called and exhibits;

(D) Listing of any evidentiary disputes; and Legal Argument.

(E) Proposed Findings of Fact.

(F) Proposed Custody Order.

7. In all custody proceedings where the interests of children under the age of eighteen (18) are involved, the parties shall attend and complete one 4-hour session entitled "Education Program for Divided Families," referred to in these local rules as "Program."

8. In all custody proceedings, each complaint or petition shall be in compliance with Local Rule L206.1 or Local Rule L205.3.

9. At the time of the filing of the Complaint/Petition, the Attorney or unrepresented party shall attach the Court Order requiring attendance at the Program as set forth in Exhibit "1," a registration form, and Program description.

10. The parties shall register BY MAIL for the Program within fifteen (15) days after he or she is served with the Court Order. NO RESERVATIONS WILL BE TAKEN OVER THE TELEPHONE.

11. Every party shall attend the Program within sixty (60) days from the date of the Order requiring attendance. Any request for an extension of time to complete the Program shall be made to the Court.

12. The fee for the Program is \$35.00 per party and must be submitted with the registration form. Certified check or money order will be accepted for payment. Checks and money orders shall be made payable to the Kathryn James. NOTE: NO PERSONAL CHECKS OR CASH WILL BE ACCEPTED. NO REFUNDS GIVEN.

13. No final hearing shall be held or final order entered until all parties have attended and completed the Program, unless the Court waives the requirement upon petition filed for good cause shown. Refusal of the nonmoving party to attend the Program shall be considered good cause by the Court. Failure to comply with the

PENNSYLVANIA BULLETIN, VOL. 33, NO. 51, DECEMBER 20, 2003

Order may result in the dismissal of the action, striking of pleadings, or other appropriate action, including sanctions for contempt.

14. Upon filing of the Certificate of Completion, the Prothonotary shall provide a copy to Court Administration.

15. Copies of this Rule, Program Registration Form, and Program Description shall be available in the Prothonotary's Office of the Court of Common Pleas of Carbon County.

Exhibit "1"

IN THE COURT OF COMMON PLEAS OF CARBON COUNTY, PENNSYLVANIA CIVIL ACTION - LAW

vs. : NO. : CUSTODY ACTION

ORDER OF COURT

You are ORDERED to attend a program entitled "Education Program for Divided Families" in connection with the above-captioned custody action. You must register for the Program using the registration form attached within fifteen (15) days of the date that you receive this Order. Further, you must attend and complete the Program within sixty (60) days from the date of this Order.

FAILURE TO ATTEND AND COMPLETE THE PRO-GRAM IN ACCORDANCE WITH THE INSTRUCTIONS ATTACHED TO THIS ORDER WILL BE BROUGHT TO THE ATTENTION OF THE COURT AND MAY RESULT IN A FINDING OF CONTEMPT AND THE IMPOSITION OF SANCTIONS BY THE COURT.

No final hearing shall be held or final order entered where there are children under the age of eighteen (18) until all parties have attended the Program or by leave of Court.

YOU SHOULD TAKE THIS PAPER TO YOUR LAW-YER AT ONCE. IF YOU DO NOT HAVE A LAWYER OR CANNOT AFFORD ONE, GO TO OR TELEPHONE THE OFFICE SET FORTH BELOW TO FIND OUT WHERE YOU CAN GET LEGAL HELP.

> North Penn Legal Services 122-124 Iron Street Lehighton, PA 18235 (610) 377-5400 www.northpennlegal.org

AMERICANS WITH DISABILITIES ACT OF 1990

The Court of Common Pleas of Carbon County is required by law to comply with the Americans with Disabilities Act of 1990. For information about accessible facilities and reasonable accommodations available to disabled individuals having business before the Court, please contact the District Court Administrator's Office at (570) 325-8556. All arrangements must be made at least seventy-two (72) hours prior to any hearing or business before the Court. You must attend the scheduled Program.

BY THE COURT:

DATED: _

EDUCATION PROGRAM FOR DIVIDED FAMILIES

In cases involving custody of minor children, mandatory attendance at one 4-hour session entitled "Education

Program for Divided Families" is required. MINOR CHIL-DREN SHALL NOT BE BROUGHT TO THE PROGRAM.

PROGRAM CONTENT

The Program focuses on the impact of divorce on parents and children, with an emphasis on fostering a child's emotional health and well being during the periods of stress. The program is informative, supportive, and directs people desiring additional information or help to appropriate resources.

The Program addresses the following items:

A. Impact of Divorce on Parents and Children: tasks adults face; tasks children face; common reactions of children of different ages; and do's and don'ts of parenting.

B. Identifying and dealing with feelings such as anger toward your children, from your children, and toward your ex-spouse, as well as the healing process.

C. Open Discussion: explaining divorce, visitation problems, new relationships, parents at war with co-parent, etc.

WHO

Kathryn M. James Masters In Education Family Living Educator P. O. Box 184 Brodheadsville, PA 18322 Telephone: (570) 992-2027

WHEN

The Program is offered every month on one (1) Saturday from 9:00 A.M. until 1:00 P.M.

WHERE

The Program will be presented at the Carbon County Conservation District building located at 5664 Interchange Road, Lehighton, PA 18235 (located next to the Pennsylvania State Police Barracks on Route 209 North building is between Gensis Day Care and the PA State Police Barracks). Directions: From the south (Palmerton, Lehighton), take 209 North (about 5 miles past the Turnpike entrance); From the northwest (Jim Thorpe, Lansford, Summit Hill) take 209 North; and from the north (Weatherly, Beaver Meadows) take 93 South to 209 North.

ATTENDANCE

Attendance at the Program is required of parties in a custody case where the interests of children under the age of eighteen (18) years are involved and is ordered by the Court. Additional interested persons may attend the seminar upon prior approval of the provider with the payment of ten (\$10.00) dollars.

PRESENTERS

A qualified counselor selected by the Court of Common Pleas of Carbon County will present the program.

NOTIFICATION

A copy of the Order requiring the parties to attend the Program, a Registration Form, and Program Description will be provided to the parties by the Attorney or unrepresented party upon filing of a custody action.

FEES

A fee of \$35.00 per party is required and will be used to cover all program costs. The fee must be submitted with

PENNSYLVANIA BULLETIN, VOL. 33, NO. 51, DECEMBER 20, 2003

J.

the registration form directly to the Provider. Certified check or money order will be accepted as payment. NO PERSONAL CHECKS OR CASH WILL BE ACCEPTED. NO REFUNDS GIVEN.

REGISTRATION

Register by MAIL, only. The provider must receive the registration form and program fee at least seven (7) days prior to the selected date. Each party shall attend the Program without further notification by the Court. Any changes in scheduling must be arranged through the provider.

VERIFICATION OF ATTENDANCE

Upon presentation of photo identification, the provider will record the party as "present" and shall provide to the Prothonotary of Carbon County a Certificate of Completion, which shall be filed of record. The Provider will give a Certificate of Attendance to each person who successfully completes the Program.

EVALUATION

Each participant shall complete a written evaluation of the Program upon the conclusion of the session. Said evaluation forms shall be presented to the Court upon request.

> Kathryn M. James Masters In Education Family Living Educator P. O. Box 184 Brodheadsville, PA 18322 Telephone: (570) 992-2027

REGISTER BY MAIL, ONLY: Choose the date you want to attend, complete the attached form, and send it with your certified check or bank money order payable to Kathryn James to:

> Kathryn M. James P. O. Box 184 Brodheadsville, PA 18322

If you have any questions regarding the program or scheduling, call: (570) 992-2027.

2004 Registration Form—Education Program for Divided Families Carbon County, Pennsylvania

The Program is held at the Carbon County Conservation District building located at 5664 Interchange Road, Lehighton, PA 18235 (located next to the Pennsylvania State Police Barracks on Route 209 North—building is between Gensis Day Care and the PA State Police Barracks).

You are required to attend one 4-hour Saturday session. The cost of the Program is \$35.00 per party.

Other guests can attend for an additional \$10.00 fee.

Photo identification is required.

Parking is available on site.

Register at least seven (7) days prior to the date you want. IF TEN (10) PARTICIPANTS ARE NOT REGIS-TERED, THE CLASS WILL BE CANCELLED AND YOU WILL NEED TO RE-SCHEDULE. <u>CONFIRMATIONS ARE NOT SENT</u>. Come to the program you choose, unless notified that the class is full. Class may be cancelled due to bad weather. You will be informed of this cancellation by telephone and given a new class date. Class dates are subject to change. If you cannot attend the class you registered and paid for, you must call Kathryn James at (570) 992-2027 to let her know of the change in plans. If the cancellation is made a week prior to the scheduled date, you may attend the next scheduled class at no additional charge. IF NO NOTICE OF CANCELLATION IS GIVEN OR IT IS NOT MADE ONE WEEK PRIOR TO CLASS, YOU MUST PAY AN ADDITIONAL \$10.00 TO TAKE THE NEXT CLASS.

Children SHALL NOT be brought to the Program.

Please be prompt. Latecomers are not admitted and must reschedule.

In case of a snowstorm, listen to the radio and/or television for cancellations—WLSH 1410 A.M., or TV WYOU—News 22. Call (570) 992-2027 to reschedule.

Docket Number: of custody case _____ Docket Number MUST be filled in for attendance credit. Please indicate County of jurisdiction: _____

Your Name: _

Guest: _

(Name and Relationship to Child)

Your Address: ______ State: ______ Zip: _____

Telephone Number: _____ (Home) _____ (Work)

SATURDAYS-9:00 A.M. TO 1:00 P.M.

| Jan. 3, 2004 | |
|----------------|--|
| Feb. 7, 2004 | |
| March 6, 2004 | |
| April 3, 2004 | |
| May 1, 2004 | |
| June 5, 2004 | |
| July 10, 2004 | |
| August 7, 2004 | |
| Sept. 4, 2004 | |
| Oct. 2, 2004 | |
| Nov. 6, 2004 | |
| Dec. 4, 2004 | |

Send completed registration form and fee by certified check or money order payable to Kathryn James to:

Kathryn M. James P. O. Box 184 Brodheadsville, PA 18322 Telephone: (570) 992-2027

NO PERSONAL CHECKS OR CASH WILL BE AC-CEPTED. NO REFUNDS GIVEN.

Rule L1915.4-1 Alternative Hearing Procedures for Partial Custody or Visitation Cases

1. Upon the filing of any claim for partial custody or visitation, the moving party shall deposit with the Prothonotary the sum of \$300.00 unless excused by the Court.

2. All actions commenced under these rules shall be scheduled for an initial conference. The initial conference shall be held to focus on issues of fact and law and to explore the possibility of a negotiated settlement and consent order.

3. A continuance of the initial conference may be granted by the Court upon good cause shown.

4. If the parties agree on a custodial arrangement, two hundred dollars shall be refunded to the depositing party and a consent order shall be entered in substantially the same form as set forth in "Form A" following Carbon County Local Rule L1915.7.

PENNSYLVANIA BULLETIN, VOL. 33, NO. 51, DECEMBER 20, 2003

5. If the parties are unable to agree, the hearing officer shall immediately schedule a hearing.

6. The moving party shall be responsible to secure the services/attendance of an outside court reporter for said hearing and shall be responsible for the payment of said outside court reporter unless the Court places the payment responsibility on the other party.

7. Within 10 days of the conclusion of the hearing, the hearing officer shall file and serve a copy upon all parties a report stating the reasons for the recommendation along with a proposed order including a specific schedule of partial custody or visitation.

8. If exceptions are filed, no exceptions shall be argued before the Court unless written briefs have been filed. The moving party shall file three (3) copies of a brief and exceptions with the Prothonotary's Office no later than ten (10) days after filing of the hearing officer's report, and forthwith serve one (1) copy of the brief upon each adverse party or counsel of record. Each adverse party or his counsel of record shall file in the appropriate filing office three (3) copies of a brief in answer, not later than five (5) days after receipt of moving party's brief and forthwith serve a copy thereof upon all opposing parties or their counsel of record. All briefs shall be prepared in conformity with Local Rule L210. Transcription of the proceedings shall be filed of record by the party raising the objections. The cost of transcription shall be borne by the party filing the original exceptions unless otherwise ordered by the Court.

9. Argument shall be held within 45 days of the date that the last party files exceptions.

10. In all custody proceedings where the interests of children under the age of eighteen (18) are involved, the parties shall attend and complete one 4-hour session entitled "Education Program for Divided Families," referred to in these local rules as "Program."

11. In all custody proceedings, each complaint or petition shall be in compliance with Local Rule L206.1 or Local Rule L205.3.

12. At the time of the filing of the Complaint/Petition, the attorney and/or unrepresented party shall attached to the Complaint/Petition and provide all parties with the Court Order requiring attendance at the Program as set forth in Exhibit "1," a registration form, and Program description.

13. The parties shall register BY MAIL for the Program within fifteen (15) days after he or she is served with the Court Order. NO RESERVATIONS WILL BE TAKEN OVER THE TELEPHONE.

14. Every party shall attend the Program within sixty (60) days from the date of the Order requiring attendance. Any request for an extension of time to complete the Program shall be made to the Court.

15. The fee for the Program is \$35.00 per party and must be submitted with the registration form. Certified check or money order will be accepted for payment. Checks and money orders shall be made payable to the Kathryn James. NOTE: NO PERSONAL CHECKS OR CASH WILL BE ACCEPTED. NO REFUNDS GIVEN.

16. No final hearing shall be held or final order entered until all parties have attended and completed the Program, except by leave of Court. Refusal of the non-moving party to attend the Program shall be considered good cause by the Court. Failure to comply with the Order may result in the dismissal of the action, striking of pleadings, or other appropriate action, including sanctions for contempt.

17. Upon filing of the Certificate of Completion, the Prothonotary shall provide a copy to Court Administration.

18. Copies of this Rule, Program Registration Form, and Program Description shall be available in the Prothonotary's Office of the Court of Common Pleas of Carbon County.

Exhibit "1"

IN THE COURT OF COMMON PLEAS OF CARBON COUNTY, PENNSYLVANIA CIVIL ACTION - LAW

NO.

VS.

: CUSTODY ACTION

ORDER OF COURT

:

You are ORDERED to attend a program entitled "Education Program for Divided Families" in connection with the above-captioned custody action. You must register for the Program using the registration form attached within fifteen (15) days of the date that you receive this Order. Further, you must attend and complete the Program within sixty (60) days from the date of this Order.

FAILURE TO ATTEND AND COMPLETE THE PRO-GRAM IN ACCORDANCE WITH THE INSTRUCTIONS ATTACHED TO THIS ORDER WILL BE BROUGHT TO THE ATTENTION OF THE COURT AND MAY RESULT IN A FINDING OF CONTEMPT AND THE IMPOSITION OF SANCTIONS BY THE COURT.

No final hearing shall be held or final order entered where there are children under the age of eighteen (18) until all parties have attended the Program or by leave of Court.

YOU SHOULD TAKE THIS PAPER TO YOUR LAW-YER AT ONCE. IF YOU DO NOT HAVE A LAWYER OR CANNOT AFFORD ONE, GO TO OR TELEPHONE THE OFFICE SET FORTH BELOW TO FIND OUT WHERE YOU CAN GET LEGAL HELP.

> North Penn Legal Services 122-124 Iron Street Lehighton, PA 18235 (610) 377-5400 www.northpennlegal.org

AMERICANS WITH DISABILITIES ACT OF 1990

The Court of Common Pleas of Carbon County is required by law to comply with the Americans with Disabilities Act of 1990. For information about accessible facilities and reasonable accommodations available to disabled individuals having business before the Court, please contact the District Court Administrator's Office at (570) 325-8556. All arrangements must be made at least seventy-two (72) hours prior to any hearing or business before the Court. You must attend the scheduled Program.

DATED: ____

J.

EDUCATION PROGRAM FOR DIVIDED FAMILIES

BY THE COURT:

In cases involving custody of minor children, mandatory attendance at one 4-hour session entitled "Education

Program for Divided Families" is required. MINOR CHIL-DREN SHALL NOT BE BROUGHT TO THE PROGRAM.

PROGRAM CONTENT

The Program focuses on the impact of divorce on parents and children, with an emphasis on fostering a child's emotional health and well being during the periods of stress. The program is informative, supportive, and directs people desiring additional information or help to appropriate resources.

The Program addresses the following items:

A. Impact of Divorce on Parents and Children: tasks adults face; tasks children face; common reactions of children of different ages; and do's and don'ts of parenting.

B. Identifying and dealing with feelings such as anger toward your children, from your children, and toward your ex-spouse, as well as the healing process.

C. Open Discussion: explaining divorce, visitation problems, new relationships, parents at war with co-parent, etc.

WHO

Kathryn M. James Masters In Education Family Living Educator P. O. Box 184 Brodheadsville, PA 18322 Telephone: (570) 992-2027

WHEN

The Program is offered every month on one (1) Saturday from 9:00 A.M. until 1:00 P.M.

WHERE

The Program will be presented at the Carbon County Conservation District building located at 5664 Interchange Road, Lehighton, PA 18235 (located next to the Pennsylvania State Police Barracks on Route 209 North building is between Gensis Day Care and the PA State Police Barracks). Directions: From the south (Palmerton, Lehighton), take 209 North (about 5 miles past the Turnpike entrance); From the northwest (Jim Thorpe, Lansford, Summit Hill) take 209 North; and from the north (Weatherly, Beaver Meadows) take 93 South to 209 North.

ATTENDANCE

Attendance at the Program is required of parties in a custody case where the interests of children under the age of eighteen (18) years are involved and is ordered by the Court. Additional interested persons may attend the seminar upon prior approval of the provider with the payment of ten (\$10.00) dollars.

PRESENTERS

A qualified counselor selected by the Court of Common Pleas of Carbon County will present the program.

NOTIFICATION

A copy of the Order requiring the parties to attend the Program, a Registration Form, and Program Description will be provided to the parties by the Attorney or unrepresented party upon filing of a custody action.

FEES

A fee of \$35.00 per party is required and will be used to cover all program costs. The fee must be submitted with the registration form directly to the Provider. Certified check or money order will be accepted as payment. NO PERSONAL CHECKS OR CASH WILL BE ACCEPTED. NO REFUNDS GIVEN.

REGISTRATION

Register by MAIL, only. The provider must receive the registration form and program fee at least seven (7) days prior to the selected date. Each party shall attend the Program without further notification by the Court. Any changes in scheduling must be arranged through the provider.

VERIFICATION OF ATTENDANCE

Upon presentation of photo identification, the provider will record the party as "present" and shall provide to the Prothonotary of Carbon County a Certificate of Completion, which shall be filed of record. The Provider will give a Certificate of Attendance to each person who successfully completes the Program.

EVALUATION

Each participant shall complete a written evaluation of the Program upon the conclusion of the session. Said evaluation forms shall be presented to the Court upon request.

> Kathryn M. James Masters In Education Family Living Educator P. O. Box 184 Brodheadsville, PA 18322 Telephone: (570) 992-2027

REGISTER BY MAIL, ONLY: Choose the date you want to attend, complete the attached form, and send it with your certified check or bank money order payable to Kathryn James to:

> Kathryn M. James P. O. Box 184 Brodheadsville, PA 18322

If you have any questions regarding the program or scheduling, call: (570) 992-2027.

2004 Registration Form—Education Program for Divided Families Carbon County, Pennsylvania

The Program is held at the Carbon County Conservation District building located at 5664 Interchange Road, Lehighton, PA 18235 (located next to the Pennsylvania State Police Barracks on Route 209 North—building is between Gensis Day Care and the PA State Police Barracks).

You are required to attend one 4-hour Saturday session. The cost of the Program is \$35.00 per party.

Other guests can attend for an additional \$10.00 fee.

Photo identification is required.

Parking is available on site.

Register at least seven (7) days prior to the date you want. IF TEN (10) PARTICIPANTS ARE NOT REGIS-TERED, THE CLASS WILL BE CANCELLED AND YOU WILL NEED TO RE-SCHEDULE. <u>CONFIRMATIONS ARE NOT SENT</u>. Come to the program you choose, unless notified that the class is full. Class may be cancelled due to bad weather. You will be informed of this cancellation by telephone and given a new class date. Class dates are subject to change.

If you cannot attend the class you registered and paid for, you must call Kathryn James at (570) 992-2027 to let her know of the change in plans. If the cancellation is made a week prior to the scheduled date, you may attend the next scheduled class at no additional charge. IF NO NOTICE OF CANCELLATION IS GIVEN OR IT IS NOT MADE ONE WEEK PRIOR TO CLASS, YOU MUST PAY AN ADDITIONAL \$10.00 TO TAKE THE NEXT CLASS.

Children SHALL NOT be brought to the Program.

Please be prompt. Latecomers are not admitted and must reschedule.

In case of a snowstorm, listen to the radio and/or television for cancellations—WLSH 1410 A.M., or TV WYOU—News 22. Call (570) 992-2027 to reschedule.

Docket Number: of custody case _____ Docket Number MUST be filled in for attendance credit. Please indicate County of jurisdiction: _____

Your Name: __ Guest: ____

(Name and Relationship to Child)

Your Address: _

City: _____ State: _____ Zip: _____

Telephone Number: _____ (Home) _____ (Work)

SATURDAYS—9:00 A.M. TO 1:00 P.M.

| Jan. 3, 2004 Feb. 7, 2004 | |
|---------------------------------|--|
| March 6, 2004 | |
| April 3, 2004 May 1, 2004 | |
| June 5, 2004 July 10, 2004 | |
| August 7, 2004 Sept. 4, 2004 | |
| Oct. 2, 2004 Nov. 6, 2004 | |
| Dec. 4, 2004 | |

Send completed registration form and fee by certified check or money order payable to Kathryn James to:

Kathryn M. James P. O. Box 184 Brodheadsville, PA 18322 Telephone: (570) 992-2027

NO PERSONAL CHECKS OR CASH WILL BE AC-CEPTED. NO REFUNDS GIVEN.

[Pa.B. Doc. No. 03-2386. Filed for public inspection December 19, 2003, 9:00 a.m.]

DAUPHIN COUNTY

Promulgation of Local Rules; No. 1793 S 1989

Order

And Now, this 4th day of December 2003, Dauphin County Local Rules of Civil Procedure 2039, 2039A, 2039B, 2206, and 2206A are promulgated as follows:

Rule 2039 Petitions for Approval of Minors' Compromises

(a)(1) Petitions for Approval of Settlement or Compromise in matters in which a minor has an interest shall be filed in the Orphans' Court Division where the minor resides if no suit has been previously filed or in the Prothonotary's Office under the docket number of the previously filed suit.

(2) The petition shall set forth:

(a) The factual background of the claim;

(b) The identification of the parties including the age of the minor and the addresses of the biological parents of the minor;

(c) Counsel's analysis of the liability and damages issues relevant to the determination of the reasonableness of the proposed settlement;

(d) Counsel's certification that the settlement is reasonable and in the best interest of the minor;

(e) The types and amounts of insurance coverage applicable to the claim and representation as to the efforts made to identify other collateral sources;

(f) Whether there are any unpaid liens, claims or debts. Where claims or debts have been waived, Petitioner shall attach as an exhibit written proof of waiver of such lien, claim or debt;

(g) A request for authorization of parent or natural guardian to sign the proposed release;

(h) A description of the type of account into which the settlement proceeds will be deposited;

(i) A statement of the proposed distribution of the settlement funds which includes the proposed percentage of counsel fees and an itemization of costs. The petitioner shall attach appropriate documentation in support of the itemized costs;

(j) Certification of the joinder of the parents or natural guardians in the proposed settlement.

(3) The petition shall contain the following exhibits:

(a) Copies of medical reports or records evidencing the diagnosis and prognosis of the minor's injuries;

(b) Investigative or police accident reports which provide background information regarding the incident which caused the minor's injuries;

(c) The counsel fee agreement with the parents or natural guardians of the minor executed by any attorney seeking recovery of counsel fees;

(4) Any amendments or supplements to the petition required by the court shall be filed of record.

(5) The Court may approve a petition without a hearing. If the Court schedules a hearing, the court may require the personal attendance and testimony of the guardian, the treating physician, the representative of the financial institution responsible for the investment of settlement funds or any other evidence which the court deems necessary to determine whether the proposed settlement adequately protects the minors interests.

(6) The Court may require a hearing on the issue of counsel fees if counsel seeks the recovery of fees in excess of 25% of the gross settlement amount. If a hearing on counsel fees is required, the court shall require the testimony of counsel primarily responsible for the preparation of the case.

(7) Except as otherwise required by the Court, the appearance of the minor shall not be required.

(8) The Petitioner shall attach a proposed order which includes the caption to the face of the petition substan-

PENNSYLVANIA BULLETIN, VOL. 33, NO. 51, DECEMBER 20, 2003

tially in the form found in local rule 2039A which sets forth:

(a) The court's authorization for the petitioner to enter into a settlement and release on behalf of the minor;

(b) Reference to the total amount of the settlement;

(c) A complete statement of the distribution of the settlement amount as set forth in the petition;

(d) Identification of the type of account to be utilized, which account shall comply with Pa.R.C.P. 2039, including a provision that no withdrawal shall be made from

Rule 2039A Form

AND NOW THIS ______ day of _____, 20 ___, upon consideration of the Petition for Approval of Minor's Settlement, it is hereby ordered that the Petitioner is authorized to enter into a settlement in the gross sum of ______. Petitioner is authorized to sign a release and to mark the matter settled, discontinued and ended as to the above defendant(s).

The settlement amount shall be distributed as follows:

TO: ______, attorney at law, \$ _____ for counsel fees;

TO: ______, attorney at law, \$ _____ for reimbursement of costs;

TO: ______, as Parent and Natural Guardian of ______, a minor, \$ ______ to be deposited into a restricted, federally insured account marked "No withdrawals prior to age 18 without prior court approval."

TOTAL AMOUNT OF DISTRIBUTION: \$

Counsel shall provide to the Court, within ten (10) days from the date of this order proof of such deposit.

:

:

:

:

:

BY THE COURT:

Rule 2039B Form

v.

______, Parent and Natural Guardian of ______, a minor, ______Plaintiff In the Court of Common Pleas Dauphin County, Pennsylvania

No:

Defendant

AFFIDAVIT OF DEPOSIT OF MINOR'S FUNDS

The undersigned, counsel for _______, parents and natural guardians of _______, a minor, hereby certifies that the net settlement amount of \$ _______ as set forth in this Court's order dated ______ was deposited by _______ into a restricted, federally insured account, marked "No withdrawals prior to age 18 without prior court approval" on _______. Account No. ______ is entitled: ______, a minor. Proof of deposit is attached hereto as Exhibit A.

Counsel for Parents and Natural Guardians of ______, a minor

any such account until the minor attains majority or by a prior order of court;

(e) A provision that counsel shall provide the court with an Affidavit of Deposit of Minor's Funds within ten days from the date of the order. Said affidavit shall be substantially in the form found in local rule 2039B.

(b) The Court shall, in appropriate cases, authorize the parent or natural guardian to deposit cash to be paid for the benefit of the minor into an interest bearing, restricted account, insured by the Federal government, which conforms to the provisions of Pa.R.C.P. 2039.

J.

Rule 2206 Petitions for Approval of Wrongful Death and Survival Settlements

(a) RESERVED

(b)(1) Petitions for Approval of Wrongful Death and Survival Settlements shall be filed in the Orphans' Court Division where the estate is being administered if no suit has been previously filed or in the Prothonotary's Office under the docket number of the previously filed suit.

(2) The petition shall set forth:

(a) A heading briefly identifying the purpose of the petition;

(b) The factual background of the claim;

(c) Whether the decedent died intestate; if the decedent died testate, a copy of the will shall be attached to the petition;

(d) Identification of the wrongful death beneficiaries;

(e) Whether any wrongful death beneficiaries are minors or incapacitated persons and whether a guardian has been appointed for the person or estate;

(f) Counsel's analysis of the liability and damages issues relevant to the determination of the reasonableness of the proposed settlement;

(g) The types and amounts of insurance coverage applicable to the claim and representation as to the efforts made to identify other collateral sources;

(h) The proposed apportionment between wrongful death and survival recoveries including the factual basis for said apportionment;

(i) Whether there are any unpaid liens, claims or debts.

(j) A statement of the proposed distribution of settlement funds, which includes the percentage of requested counsel fees and an itemization of costs. The petitioner shall attach appropriate documentation in support of the itemized costs;

(k) Certification of joinder of the beneficiaries in the terms of the proposed settlement and petition.

(3) The petition shall contain the following exhibits:

(a) Copies of accident, medical or expert reports related to the alleged cause of death of decedent;

(b) The counsel fee agreement between any counsel seeking recovery of counsel fees and the administrator, executor or beneficiaries on whose behalf approval of settlement is sought;

(c) A copy of correspondence from the Pennsylvania Department of Revenue approving the proposed allocation of settlement funds between the wrongful death and the survival actions.

(4) Any amendments or supplements to the petition required by the court shall be filed of record.

(5) The Court may approve a petition without a hearing. If the Court schedules a hearing, the court may require the personal attendance and testimony of the administrator or executor of the estate on whose behalf the settlement is sought, the representative of the financial institution responsible for the investment of settlement funds received by a minor or incapacitated person, or any other evidence which the court deems necessary to determine whether the proposed settlement adequately protects the interests of the decedent's estate or the distribution to minors or incapacitated persons.

(6) The Court may require a hearing on the issue of counsel fees. If a hearing on counsel fees is required, the court shall require the testimony of counsel primarily responsible for the preparation of the case.

(7) The Petitioner shall attach a proposed order which includes the caption to the face of the petition substantially in the form found in local rule 2206A which sets forth:

(a) The court's authorization for the petitioner to enter into a settlement and release;

(b) Reference to the total amount of the settlement;

(c) A complete statement of the distribution of the settlement amount as set forth in the petition;

In the Court of Common Pleas Dauphin County, Pennsylvania

No.

ORDER

:

AND NOW THIS ______ day of _____, 20 _____, upon consideration of the Petition to Settle Wrongful Death and Survival Actions, it is hereby ordered that the Petitioner is authorized to enter into a settlement in the gross sum of ______. Petitioner is authorized to sign a release and to mark the matter settled, discontinued and ended as to the defendant(s).

The settlement proceeds shall be distributed as follows:

TO: ______, attorney at law, \$ _____ for counsel fees;

Deceased

TO: ________, attorney at law, \$ ______ for reimbursement of costs;

The balance of the settlement is apportioned as follows:

Wrongful Death Action \$ _____

TO: (spouse)

Rule 2206A Form In Re: Estate of _____

TO: (child)

TO: (other)

Survival Action \$ _____

TO: ______, personal representative of the Estate of ___

BY THE COURT:

J.

These rules shall be effective 30 days after publication in the *Pennsylvania Bulletin*. By the Court

> JOSEPH H. KLEINFELTER, President Judge

[Pa.B. Doc. No. 03-2387. Filed for public inspection December 19, 2003, 9:00 a.m.]

WESTMORELAND COUNTY Orphans' Court Rules; No. 65-96-214

Order

And Now this 3rd day of December, 2003 it is *Hereby Ordered* that the following Westmoreland County Orphans' Court Rules are amended:

1. WO107 by adding subsection (g),

2. WO116 by adding subsection (g),

3. WO407 by adding subsections (a)(2)(G) and (a)(5), and

4. WO602 by adding subsection (k).

This Order will be effective thirty days after publication in the *Pennsylvania Bulletin*.

By the Court

DANIEL J. ACKERMAN, President Judge

Rule WO107. Pleadings

(g) Fees

All pleadings, accounts, reports and other documents filed with the register or clerk shall be subject to the schedule of filing fees established by the register or clerk from time to time, with the exception of guardians or court appointed attorneys in adoption proceedings, papers filed by the court or the Office of the Court Administrator, or papers filed by any office of Westmoreland County Government. In the event of true financial hardship, an individual that has been appointed as administrator, guardian, trustee, counsel, master, or auditor may file for in forma pauperis status by petition or other accepted local procedure, unless otherwise already addressed by order of court, for relief from such fees.

Rule WO116. Format of Pleadings and Documents

(g) Prior to granting letters testamentary or any form of letters of administration, the register shall require the petitioner to supply a certified original death certificate, evidencing the death of the person for whom such letters are being sought.

Rule WO407. Small Estates

(a) Personalty

(2)

(G) A letter from the Department of Public Welfare disclosing the amount, if any, of its claim for estate recovery.

(5) For estates of less than \$5,000.00, the court shall adopt an abbreviated procedure for settlement of a small estate by petition. The clerk shall make available such forms as are required to comply with such procedure.

Rule WO602. Petition to Compromise and Settle Minor's Claim

(k) A separate petition shall be filed for each minor, and the clerk shall assign separate file numbers to each such petition.

[Pa.B. Doc. No. 03-2387. Filed for public inspection December 19, 2003, 9:00 a.m.]

RULES AND REGULATIONS

Title 49—PROFESSIONAL AND VOCATIONAL STANDARDS

STATE BOARD OF NURSING

[49 PA. CODE CH. 21]

Oral Orders

The State Board of Nursing (Board) amends §§ 21.14, 21.141 and 21.145 (relating to administration of drugs; definitions; and functions of the LPN) to read as set forth in Annex A.

A. Effective Date

The final-form rulemaking will be effective upon publication in the *Pennsylvania Bulletin*.

B. Statutory Authority

The Board is authorized to establish rules and regulations for the practice of professional and practical nursing under section 2.1(k) of the Professional Nursing Law (63 P. S. § 212.1(k)) and section 17.6 of the Practical Nurse Law (63 P. S. § 667.6).

C. Background and Purpose

Current regulations of the Board prohibit a licensed practical nurse (LPN) from accepting an oral order for the administration of medication or therapeutic treatment unless the urgency of the medical circumstances requires immediate medication and therapeutic treatment. In the final-form rulemaking, the Board removes the prohibition in § 21.145 against an LPN accepting an oral order except in urgent circumstances, which the Board now regards as unnecessary and burdensome. The Board is also updating and clarifying § 21.14, which currently appears to limit the administration of medications to professional nurses (registered nurses (RNs)) only and limits the ability of an RN to accept orders from a practitioner other than a licensed doctor of the healing arts. Finally, the Board is amending § 21.141 to define the term "oral order."

D. Summary of Comments and Responses on Proposed Rulemaking

Notice of proposed rulemaking was published at 31 Pa.B. 6544 (December 1, 2001). Publication was followed by a 30-day public comment period, during which the Board received comments from 76 public commentators: The Hospital and Healthsystem Association of Pennsylvania (HAP); Pennsylvania Association of Non-Profit Home for the Aging (PANPHA); Pennsylvania Association of County Affiliated Homes; Pennsylvania Heath Care Association; Pennsylvania State Nurses Association (PSNA); Pennsylvania Medical Directors Association; Clearfield Hospital (Clearfield); Joanna K. Stuck, RN, BSN; Wilmac Corporation; Bonham Nursing Center (6); Martha Davis, RN; Lutheran Community at Telford (Telford); Pleasant Ridge Manor; Department of Military and Veterans Affairs, Pennsylvania Soldiers' and Sailors' Home (2); Oil City Presbyterian Home (Oil City); Erie Presbyterian Lodge; Cambridge Springs Presbyterian Home; Ridge Crest Nursing and Rehabilitation Center (Ridge Crest); University of Pittsburgh School of Nursing; University of Pittsburgh Medical Center, Division of Geriatric Medicine;

Peter Becker Community; County of Lehigh Cedarbrook Nursing Homes (Cedarbrook); Lock Haven Hospital; and numerous representatives of HCR ManorCare (47).

Following the close of the public comment period, the Board received comments from the House Professional Licensure Committee (HPLC) and the Independent Regulatory Review Commission (IRRC). The Senate Consumer Protection and Professional Licensure Committee (SCP/ PLC) did not comment. Responses to these comments are organized by subject.

§ 21.14. Administration of drugs.

IRRC questioned why the Board is including an LPN as a person who may administer a drug in this section of Subchapter A (relating to registered nurses), instead of Subchapter B (relating to practical nurses). The Board concurs and has deleted the reference to "a licensed practical nurse who is acting in accordance with § 21.145(b)."

§ 21.145. Functions of the LPN.

§ 21.145(b)—oral prescriptions or orders

IRRC and HAP recommend that the Board define "oral prescription or order" and be consistent when using this terminology. The Board's intent was to include both a situation in which the ordering practitioner delivers the order in the presence of the LPN and a situation in which the order is received over the telephone. The Board agrees that the terminology may be vague and confusing. To eliminate any confusion over the meaning of the words "prescription" and "order," the Board therefore removes reference to the word "prescription" and defines the term "oral order" in § 21.141 as "a spoken order issued by a practitioner authorized by law and by facility policy to issue orders for medical and therapeutic measures."

§ 21.145(b)—training and qualification of the LPN to accept oral orders

The HPLC, IRRC, the PSNA, Clearfield and the University of Pittsburgh School of Nursing have raised concerns about the level of training and instruction LPNs receive regarding their qualifications to accept oral orders and about the Board's conclusion that LPNs receive adequate instruction in pharmacology and critical thinking skills to accept oral orders. The HPLC and IRRC requested more specific information on which this conclusion is based, including curriculum requirements for LPN education programs.

Under section 5 of the Practical Nurse Law (63 P.S. § 655) and § 21.203 (relating to specific curriculum requirements for practical nursing programs), practical nursing programs must have a minimum of 1,500 hours of combined theory and clinical practice over at least a 12-month period. Section 21.203(c) and (d)(5) requires that pharmacology content be included in practical nursing education curriculum. Furthermore, Board criteria for approval of an intravenous (IV) therapy course, whether incorporated in the LPN curriculum or in an LPN IV therapy course, require content on "review of compatibility of drugs and solutions" as well as "drug actions, interactions, adverse reactions, preventions, and recognition of unexpected outcomes." (See Criteria for an Pennsylvania Board Approved Intravenous Therapy Education Program for the Student/Graduate/Licensed Practical Nurse.)

In response to a survey conducted by the Board in October 1997 of the 49 practical nursing programs in operation at that time, 2 of the programs indicated a distinct pharmacology course as part of the curriculum, 14 programs integrated pharmacology content and 33 programs included a distinct course as well as integrated content.

All of the LPN programs that responded to a related questionnaire in 1997 indicated pharmacotherapeutics, pharmacokinetics and pharmacodynamics are covered in the curriculum. Two programs awarded three academic credits, all others included from 20 to 120 contact hours of pharmacology content. Practical nurses are instructed how to transcribe physician orders from a chart as part of their curriculum.

Because nursing practice changes frequently, the National Council of State Boards of Nursing conducts a Nationwide job analysis study of newly licensed practical/vocational nurses at least every 3 years. Both the frequency of performance and the priority ratings provided by the respondents to the related activity statements become the basis for revision of the National Council Licensure Examination for Practical Nurses (NCLEX-PN) Test Plan. As of April 1999, 5—11% of the items on the NCLEX-PN Test Plan currently relate to pharmacological therapies. Likewise, 5-11% of the items on the NCLEX-RN Test Plan relate to pharmacological and parenteral therapies.

The administrators and representatives of several facilities, as well as the University of Pittsburgh Medical Center, Division of Geriatric Medicine, specifically commented on the ability of LPNs to accept oral orders, stating that LPNs are capable of receiving verbal orders and following the appropriate protocol in the clinical record and that practical nursing programs in this Commonwealth already give instruction in pharmacology to their students, including doses calculation, drug classification and usage (PANPHA, Oil City, Telford and Cedarbrook). Telford and Cedarbrook added that the facility would provide in-service training and supervision to the LPNs as needed.

The Board concludes that LPNs are adequately prepared to take and administer oral orders. LPNs are presently permitted to administer all written orders within their scope of practice and take and administer oral orders when the urgency of the medical circumstances requires immediate medication or therapeutic measures. The Board agrees with Ridge Crest who stated it has "always found it an enigma that LPNs were able to administer any and all medications from over the counter to controlled substances, but were not able to take an [oral] order to administer the same medications that they are qualified to administer."

§ 21.145(b)—limitation of proposed regulation to longterm care facilities

The HPLC questioned whether the acceptance of oral orders could be limited to long-term care facilities, questioning whether the same staffing concerns exist in hospitals and ambulatory surgical facilities. The HPLC requested the Board to evaluate a "limited authority" for LPNs to accept oral orders in long-term care facilities but not in hospitals and ambulatory surgical facilities. After considering the HPLC's comments and concerns, the Board declines consideration of an authority limited to certain types of facilities. Under the Professional Nursing Law (63 P. S. §§ 211–226) and the Practical Nurse Law (63 P. S. §§ 651–667.8), the Board establishes rules and regulations for the licensure and practice of professional and practical nursing in this Commonwealth. Under the Health Care Facilities Act (35 P. S. §§ 448.101-448.904b), the Department of Health (Department) is charged with licensing and regulating hospitals, nursing homes and ambulatory surgical facilities. Current Department regulations specify the health care practitioners who may receive oral or telephone orders in varying circumstances at each type of facility. See 28 Pa. Code §§ 107.62, 211.3 and 555.12 (relating to oral orders; oral and telephone orders; and oral orders). The Board may not alter Department regulations or assert jurisdiction over health care facilities contrary to what is mandated by statute. In light of its authority to regulate only nurses and not facilities, the Board has taken what it feels is a balanced approach in its regulations, permitting LPNs to accept oral orders if other agency regulations recognize the practice, the organization in which the LPN is employed permits the practice, the LPN can demonstrate that he has had the appropriate education and training and the LPN only accepts and acts on orders that are within the scope of practice for the LPN. If an organization or facility, for example, has a sufficient number of RNs and does not wish to permit LPNs to accept oral orders, it need not do so. The Board does not encourage the use of oral orders in all types of health care facilities, but wishes to remove unnecessary restrictions which may delay delivery of safe health care.

§ 21.145(b)(3)—questioning the order

Section 21.145(b)(3) requires the LPN to both question any order which is perceived as unsafe or contraindicated for the patient or which is not clear and to raise the issue with the ordering practitioner or other responsible person. Both IRRC and the HPLC requested an explanation as to whom the LPN is to question regarding an unclear or perceived unsafe or contraindicated order and the manner in which the LPN is to raise the issue. If the LPN questions an order perceived as unsafe or contraindicated, the LPN shall attempt to question the ordering practitioner first. If the ordering practitioner is not available, the LPN should raise the issue with an RN at the facility in a manner consistent with the protocols or policies of the facility. The Board has made this change in final-form rulemaking.

The Board declines to mandate a single specific procedure for questioning an order. The particular situation itself may determine how an apparently unclear, unsafe or contraindicated order might be clarified. Contact with the practitioner who issued the order may be by telephone or facsimile. If that practitioner is unavailable, an RN should be consulted to assist the LPN by consulting drug manuals, textbooks or other available resources. Sometimes a pharmacist or other responsible health care practitioner might be able to resolve the situation in conjunction with the RN and the LPN. A facility may well have a protocol or policy which reflects its own structure or needs. It is the experience of the professional members of the Board that questions regarding orders can almost always be answered to the satisfaction of all parties, including the ordering practitioner and the nurse.

§ 21.145(b)(5)-transcribing the oral order

Both IRRC and the HPLC point out that § 21.145(b)(5) deletes existing language that the countersignature of the physician shall be obtained in accordance with applicable Department regulations governing the licensed facility and request an explanation "as to why this requirement has been deleted." The elimination of the countersignature language in this paragraph would in no way eliminate the requirement for a countersignature contained in the applicable Department regulations. The Board was

attempting to eliminate what it felt was duplicative and unnecessary language referring to another agency's requirements. However, the Board will retain this reference to the Department facility regulations, modified to reflect the fact that practitioners other than physicians are authorized to issue oral orders.

E. Fiscal Impact and Paperwork Requirements

The final-form rulemaking will have no fiscal impact and will not impose additional paperwork on licensees, the private sector, the general public or the Commonwealth and its political subdivisions.

F. Sunset Date

The Board continuously monitors its regulations. Therefore, no sunset date has been assigned.

G. Regulatory Review

Under section 5(a) of the Regulatory Review Act (71 P. S. § 745.5(a)), on December 1, 2001, the Board submitted a copy of the notice of proposed rulemaking, published at 31 Pa.B. 6544, to IRRC and the Chairpersons of the SCP/PLC and the HPLC for review and comment.

Under section 5(c) of the Regulatory Review Act, IRRC and the Committees were provided with copies of the comments received during the public comment period, as well as other documents when requested. In preparing the final-form rulemaking, the Department has considered all comments from IRRC, the House and Senate Committees and the public.

Under section 5.1(j.2) of the Regulatory Review Act (71 P. S. § 745.5a(j.2)), on November 17, 2003, the final-form rulemaking was approved by the HPLC. On November 19, 2003, the final-form rulemaking was deemed approved by the SCP/PLC. Under section 5.1(e) of the Regulatory Review Act, IRRC met on November 20, 2003, and approved the final-form rulemaking.

H. Contact Person

Further information may be obtained by contacting Martha H. Brown, Counsel, State Board of Nursing, P. O. Box 2649, Harrisburg, PA 17105-2649, www.dos.state.pa. us/bpoa/site/default.asp.

I. Findings

The Board finds that:

(1) Public notice of proposed rulemaking was given under sections 201 and 202 of the act of July 31, 1968 (P. L. 769, No. 240) (45 P. S. §§ 1201 and 1202) and the regulations promulgated thereunder in 1 Pa. Code §§ 7.1 and 7.2.

(2) A public comment period was provided as required by law and all comments were considered.

(3) The final-form rulemaking does not enlarge the purpose of the proposed rulemaking published at 31 Pa.B. 6544.

(4) The final-form rulemaking is necessary and appropriate for administering and enforcing the authorizing acts identified in this preamble.

J. Order

The Board, acting under its authorizing statutes, orders that:

(a) The regulations of the Board, 49 Pa. Code Chapter 21, are amended by amending §§ 21.14, 21.141 and 21.145 to read as set forth in Annex A, with ellipses referring to the existing text of the regulation.

(*Editor's Note*: The amendment to § 21.141 was not included in the proposed rulemaking published at 31 Pa.B. 6544.)

(b) The Board shall submit this order and Annex A to the Office of General Counsel and the Office of the Attorney General as required by law.

(c) The Board shall certify this order and Annex A and deposit them with the Legislative Reference Bureau as required by law.

(d) This order shall take effect on publication in the *Pennsylvania Bulletin.*

JANET HUNTER SHIELDS, MSN, CRNP, CS,

Chairperson

(*Editor's Note*: For the text of the order of the Independent Regulatory Review Commission, relating to this document, see 33 Pa.B. 5994 (December 6, 2003).)

Fiscal Note: Fiscal Note 16A-5115 remains valid for the final adoption of the subject regulations.

Annex A

TITLE 49. PROFESSIONAL AND VOCATIONAL STANDARDS

PART I. DEPARTMENT OF STATE

Subpart A. PROFESSIONAL AND OCCUPATIONAL AFFAIRS

CHAPTER 21. STATE BOARD OF NURSING

Subchapter A. REGISTERED NURSES

RESPONSIBILITIES OF THE REGISTERED NURSE

§ 21.14. Administration of drugs.

(a) A licensed registered nurse may administer a drug ordered for a patient in the dosage and manner prescribed.

(b) A licensed registered nurse, responsible for administering a drug, may supervise a graduate nurse or a nursing student in an approved nursing education program in the administration of the drug. In this section, "supervise" means the licensed registered nurse is physically present in the area or unit where the student or unlicensed graduate is practicing. This definition is not intended to limit in any way the practice of practical nursing as defined in the Practical Nurse Law (63 P. S. §§ 651—667).

Subchapter B. PRACTICAL NURSES GENERAL PROVISIONS

§ 21.141. Definitions.

The following words and terms, when used in this subchapter, have the following meanings, unless the context clearly indicates otherwise:

Act—The Practical Nurse Law (63 P. S. §§ 651—667) which establishes standards for the education of practical nurses and the practice of practical nursing.

Approved—Approved by the Board.

Board—The State Board of Nursing of this Common-wealth.

LPN—Licensed practical nurse. A nurse licensed under this subchapter to practice in this Commonwealth.

Oral order—A spoken order issued by a practitioner authorized by law and by facility policy to issue orders for medical and therapeutic measures.

Patient (includes residents and clients)—A person, other than a spouse or immediate family member, who receives professional services from a licensed practical nurse, regardless of whether or not the nurse receives remuneration for the services.

Practice of practical nursing—The performance of selected nursing acts in the care of the ill, injured or infirm under the direction of a licensed professional nurse, a licensed physician or a licensed dentist which do not require the specialized skill, judgment and knowledge required in professional nursing.

Professional relationship—The relationship which shall be deemed to exist for a period of time beginning with the first professional contact or consultation between a licensed practical nurse and a patient and ending with the final professional contact between them. The administration of emergency medical treatment or transitory trauma care will not be deemed to establish a professional relationship.

Sexual impropriety—The term includes the following offenses:

(i) Making sexually demeaning or sexually suggestive comments about or to a patient, including comments about a patient's body or undergarments.

(ii) Unnecessarily exposing a patient's body or watching a patient dress or undress, unless for therapeutic purposes or the patient specifically requests assistance.

(iii) Examining or touching genitals without the use of gloves when performing an otherwise appropriate examination.

(iv) Discussing or commenting on a patient's potential sexual performance or requesting details of a patient's sexual history or preferences during an examination or consultation, except when the examination or consultation is pertinent to the issue of sexual function or dysfunction or reproductive health care. Discussion of a patient's sexual practices and preferences shall be fully documented in the patient's chart.

(v) Soliciting a date from a patient.

(vi) Volunteering information to a patient about one's sexual problems, preferences or fantasies.

Sexual violation—The term includes the following of-fenses:

(i) Sexual intercourse between a licensed practical nurse and a patient during the professional relationship.

(ii) Genital to genital contact between a nurse and a patient during the professional relationship.

(iii) Oral to genital contact between a nurse and a patient during the professional relationship.

(iv) Touching breasts, genitals or any other body part for any purpose other than appropriate examination or treatment, or using prolonged or improper examination techniques, or after the patient has refused or withdrawn consent.

(v) Encouraging a patient to masturbate in the presence of the nurse or masturbating while the patient is present.

(vi) Providing or offering to provide drugs or treatment in exchange for sexual favors.

(vii) Using or causing the use of anesthesia or any other drug affecting consciousness for the purpose of engaging in any conduct that would constitute a sexual impropriety or sexual violation.

§ 21.145. Functions of the LPN.

(a) The LPN is prepared to function as a member of the health-care team by exercising sound nursing judgment based on preparation, knowledge, skills, understandings and past experiences in nursing situations. The LPN participates in the planning, implementation and evaluation of nursing care in settings where nursing takes place.

(b) The LPN administers medication and carries out the therapeutic treatment ordered for the patient in accordance with the following:

(1) The LPN may accept a written order for medication and therapeutic treatment from a practitioner authorized by law and by facility policy to issue orders for medical and therapeutic measures.

(2) The LPN may accept an oral order if the following conditions are met:

(i) The practitioner issuing the oral order is authorized by law and by facility policy to issue oral orders for medical and therapeutic measures.

(ii) The LPN has received instruction and training in accepting an oral order in an approved nursing education program or has received instruction and training in accepting an oral order in accordance with the established policies and protocols of the facility.

(iii) The policy of the facility permits an LPN to accept an oral order.

(iv) The regulations governing the facility permit an LPN to accept an oral order.

(3) The LPN shall question any order which is perceived as unsafe or contraindicated for the patient or which is not clear and shall raise the issue with the ordering practitioner. If the ordering practitioner is not available, the LPN shall raise the issue with a registered nurse or other responsible person in a manner consistent with the protocols or policies of the facility.

(4) The LPN may not accept an oral order which is not within the scope of functions permitted by this section or which the LPN does not understand.

(5) An oral order accepted by the LPN shall be immediately transcribed by the LPN in the proper place on the medical record of the patient. The transcription shall include the prescriber's name, the date, the time of acceptance of the oral order and the full signature of the LPN accepting the oral order. The countersignature of the ordering practitioner shall be obtained in accordance with applicable regulations of the Department of Health governing the licensed facility.

* * * * *

[Pa.B. Doc. No. 03-2389. Filed for public inspection December 19, 2003, 9:00 a.m.]

Title 61—REVENUE

DEPARTMENT OF REVENUE

[61 PA. CODE CH. 32]

Corrective Amendment to 61 Pa. Code § 32.2

The Department of Revenue has discovered a discrepancy between the agency text of 61 Pa. Code § 32.2 (relating to rates) as deposited with the Legislative

PENNSYLVANIA BULLETIN, VOL. 33, NO. 51, DECEMBER 20, 2003

Reference Bureau and the official text as published in the *Pennsylvania Code Reporter* (Master Transmittal Sheet No. 338, January 2003) and as currently appearing in the *Pennsylvania Code*. The official text omitted § 32.2(b)(2)(ii) and (iii), (c) and (d)(1) and (i)

Therefore, under 45 Pa.C.S. § 901: The Department of Revenue has deposited with the Legislative Reference Bureau a corrective amendment to 61 Pa. Code § 32.2. The corrective amendment is effective as of January 4, 2003, the date the defective official text was announced in the *Pennsylvania Bulletin*.

The correct version of 61 Pa. Code § 32.2 appears in Annex A.

Annex A

TITLE 61. REVENUE

PART I. DEPARTMENT OF REVENUE

Subpart B. GENERAL FUND REVENUES

ARTICLE II. SALES AND USE TAX

CHAPTER 32. EXEMPTIONS

GENERAL PROVISIONS

§ 32.2. Exemption certificates.

(a) When exemption certificates are required. A person who is required by the act to collect tax upon sales or rentals of tangible personal property or taxable service shall, in every case in which he has not collected tax, have available for Departmental inspection a valid, properly executed exemption certificate which was accepted in good faith or, in lieu of the certificate, the following:

(1) Evidence that the property sold or rented is not tangible personal property or a taxable service as defined by the act.

(2) Documentary evidence that his customer is the United States or an instrumentality thereof, the Commonwealth, or a political subdivision or instrumentality of the Commonwealth.

(3) Documentary evidence that he was required to deliver the property sold, rented or serviced to a destination outside this Commonwealth for use outside this Commonwealth, and that he did, in fact, so deliver the property.

(b) *Relief from tax liability.* A seller or lessor who accepts in good faith an exemption certificate which discloses a proper basis for exemption upon its face is relieved of liability for collection or payment of tax upon transactions covered by the certificate.

(1) *Disclosure of proper exemption basis.* For a certificate to disclose a proper basis for exemption, it must meet the following requirements:

(i) The certificate must be an officially promulgated exemption certificate form, or a substantial and proper reproduction thereof.

(ii) The certificate must be dated and executed in accordance with the instructions published for use therewith, and must be complete and regular in every respect.

(iii) The certificate must state a proper exemption reason.

(2) Acceptance in good faith. An exemption certificate to be accepted in good faith shall also meet the following requirements:

(i) The certificate must contain no statement or entry which the seller or lessor knows, or has reason to know, is false or misleading. A certificate accepted by a seller or lessor, in the ordinary course of his business, which on its face discloses a valid basis of exemption consistent with the activity of the purchaser and character of the property or service being purchased, shall be presumed to be taken in good faith.

(ii) A seller or lessor is presumed to be familiar with the law and regulations regarding the property in which he deals. When a seller or lessor has accepted a blanket exemption certificate, each transaction between the parties is considered a separate claim for exemption thereunder, and the seller or lessor shall, therefore, exercise good faith in each transaction, in order to avoid liability for the tax.

(iii) The certificate must be in the physical possession of the seller or lessor, and available for Departmental inspection, on or before the 60th day following the date of the sale or lease to which the certificate relates. When a certificate is not made available for Departmental inspection on or before that time, the seller or lessor shall prove to the satisfaction of the Department, by means of evidence other than an exemption certificate, that the sale or lease in question is, in fact, exempt. In the absence of proof the transaction will be deemed taxable and assessed as such.

(c) Penalties for misuse of exemption certificates. False or fraudulent statements made upon an exemption certificate by a person, whether a seller, lessor, buyer, lessee or a representative or agent of the persons, is a misdemeanor, upon each separate conviction of which the offender may be sentenced to imprisonment not exceeding 1 year, a fine not exceeding \$1,000, or both, together with costs of prosecution. In addition, severe civil penalties are provided by law for misuse of exemption certificates by any person. Reference should be made to section 268(b) of the TRC (72 P. S. § 7268(b)).

(d) *Forms of certificates.* The following exemption certificate forms and instructions have been promulgated by the Department:

(1) *Forms for general use.* The Department form entitled Sales and Use Tax Exemption Certificate may be used for:

(i) *Unit exemption.* This exemption shall be used for all single sales or leases of tangible personal property.

(ii) *Blanket exemption.* This exemption shall be used for claims of exemption upon sales and leases of tangible personal property in a series of transactions between parties.

(2) Forms for purchase of motor vehicles. The following form is designed for purchase of motor vehicles, and is not valid for purposes other than that for which it is designed: Form REV-191 Vehicles Sales and Use Tax Return. This form shall be used for claims of exemption upon the purchase or lease of a motor vehicle, trailer, semitrailer or tractor which is required by law to be registered with the Bureau of Motor Vehicles, and shall accompany the application for title.

[Pa.B. Doc. No. 03-2390. Filed for public inspection December 19, 2003, 9:00 a.m.]

[61 PA. CODE CHS. 817, 831 AND 867—869] Obsolete Lottery Regulations

The Secretary of Revenue, under the authority contained in section 303 of the State Lottery Law (72 P. S. § 3761-303), deletes Chapters 817, 831 and 867—869.

As the selection of on-line games available to lottery players in this Commonwealth changed over the years, regulations regarding the discontinued on-line games remained in 61 Pa. Code (relating to revenue). During normal review of its regulations, the Department of Revenue (Department) determined that deleting Chapters 817, 831 and 867—869 not only rids 61 Pa. Code of unnecessary regulations, it also alleviates any possible confusion in those who read Chapters 817, 831 and 867—869 and expect to play the nonexistent games.

Because the deleted chapters relate to on-line lottery games that were retired or discontinued with actual notice conveyed through the issuance of press releases and the termination of sales, the Department, under section 204 of the act of July 31, 1968 (P. L. 769, No. 240) (CDL) (45 P. S. § 1204) and the regulation thereunder, 1 Pa. Code § 7.4 (relating to omissions of notice of proposed rulemaking), finds that notice of proposed rulemaking is under the circumstances impracticable and, therefore, may be omitted.

Purpose of Final-Omitted Rulemaking

Play of the on-line lottery games subject to deletion were concluded in accordance with the terms of the regulations. The Lottery does not intend, now or in the near future, to offer these games in their stated configuration.

Explanation of Regulatory Requirements

The sections to be deleted are as follows:

| Chapter | Game Name | End of Play |
|---------|--|-------------|
| 817 | Pennsylvania Lotto (§§ 817.91—817.107) | 1988 |
| | Wild Card Lotto (§§ 817.111—817.127) | 1998 |
| 831 | Pennsylvania Super 7 (§§ 831.1—831.17) | 1995 |
| 867 | Hearts and Diamonds (§§ 867.1—867.17) | 1996 |
| 868 | Keystone Jackpot (§§ 868.1—868.17) | 1998 |
| 869 | Pennsylvania Lottery 25th Anniversary TV Game Show (§§ 869.1—869.15) | 1997 |

Fiscal Impact

The Department has determined that the final-omitted rulemaking will have no fiscal impact on the Commonwealth.

Paperwork

The final-omitted rulemaking will not generate additional paperwork for the public or the Commonwealth.

Effectiveness/Sunset Date

The final-omitted rulemaking will become effective upon publication in the *Pennsylvania Bulletin*.

Regulatory Review

Under section 5.1(a) of the Regulatory Review Act (71 P. S. § 745.5a(a)), on September 30, 2003, the Department submitted a copy of the final-omitted rulemaking and a copy of a Regulatory Analysis Form to the Independent Regulatory Review Commission (IRRC) and to the Chairpersons of the House and Senate Committees on Finance. A copy of this material is available to the public upon request.

Under section 5.1(j.2) of the Regulatory Review Act, on November 5, 2003, the final-form rulemaking was deemed approved by the House and Senate Committees. Under section 5.1(e) of the Regulatory Review Act, IRRC met on November 6, 2003, and approved the final-omitted rulemaking.

Contact Person

The contact person for an explanation of the finalomitted rulemaking is Anita M. Doucette, Office of Chief Counsel, Department of Revenue, Dept. 281061, Harrisburg, PA 17128-1061.

Findings

The Department finds that the regulatory sections in Chapters 817, 831 and 867—869 are no longer necessary for administration and enforcement of the authorizing statute. Under section 204 of the CDL, the Department also finds that the proposed rulemaking procedures in sections 201 and 202 of the CDL (45 P. S. §§ 1201 and 1202) are unnecessary because the games were retired or discontinued with actual notice conveyed through the issuance of press releases and the termination of sales and are under the circumstances impracticable.

Order

The Department, acting under the authorizing statute, orders that:

(a) The regulations of the Department, 61 Pa. Code Chapters 817, 831 and 867—869, are amended by deleting §§ 817.91—817.107, 817.111—817.127, 831.1—831.17, 867.1—867.17, 868.1—868.17 and 869.1—869.15 to read as set forth in Annex A.

(b) The Secretary shall submit this order and Annex A to the Office of General Counsel and Office of Attorney General for approval as to form and legality as required by law.

(c) The Secretary shall certify this order and Annex A and deposit them with the Legislative Reference Bureau as required by law.

(d) This order shall take effect upon publication in the *Pennsylvania Bulletin.*

GREGORY C. FAJT, Secretary

(*Editor's Note:* For the text of the order of the Independent Regulatory Review Commission, relating to this document, see 33 Pa.B. 5791 (November 22, 2002).)

Fiscal Note: 15-423. No fiscal impact; (8) recommends adoption.

Annex A TITLE 61. REVENUE PART V. STATE LOTTERIES CHAPTER 817. (Reserved) §§ 817.91—817.107. (Reserved). §§ 817.111—817.127. (Reserved). CHAPTER 831. (Reserved) §§ 831.1—831.17. (Reserved). CHAPTER 867. (Reserved)

§§ 867.1—867.17. (Reserved).

CHAPTER 868. (Reserved)

§§ 868.1—868.17. (Reserved).

CHAPTER 869. (Reserved)

§§ 869.1-869.15. (Reserved).

[Pa.B. Doc. No. 03-2391. Filed for public inspection December 19, 2003, 9:00 a.m.]

PROPOSED RULEMAKING

DEPARTMENT OF ENVIRONMENTAL PROTECTION

[25 PA. CODE CHS. 121, 129 AND 145]

Small Sources of NO_x, Cement Kilns and Large Internal Combustion Engines

The Department of Environmental Protection (Department) is soliciting comments on changes it recommends to be made to the small sources of nitrogen oxide (NO_x), cement kilns and large internal combustion (IC) engines proposed rulemaking published at 32 Pa.B. 5178 (October 19, 2002).

The draft final rulemaking establishes in 25 Pa. Code Chapter 129 (relating to standards for sources) additional ozone season NO_x requirements for certain boilers, turbines and stationary IC units that are small sources of $\rm NO_x$ in Bucks, Chester, Delaware, Montgomery and Philadelphia Counties to achieve an estimated 3-ton per day reduction that the United States Environmental Protection Agency (EPA) determined is necessary to support the ozone attainment demonstration for Philadelphia. The proposed rulemaking also establishes in 25 Pa. Code Chapter 145 (relating to interstate pollution transport reduction) ozone season NO_x emission limits for large stationary IC engines and Portland cement kilns in this Commonwealth to satisfy the Federal NO $_{\rm x}$ State Implementation Plan (SIP) call. The NO $_{\rm x}$ SIP call was issued in 1998, requiring 22 states that contribute to ozone nonattainment in the northeast to regulate NO_x sources to meet NO_x budgets set by the EPA. The large IC engine and cement kiln portion of the proposed rulemaking was initially proposed March 19, 1999, and never finalized. The current proposal was adopted by the Environmental Quality Board on September 17, 2002.

A. Summary of the Advance Notice of Final Rulemaking Changes

In response to comments received during the official public comment period on the proposed rulemaking and following the Department's review of other related information, the Department has prepared a draft final rulemaking for public comment. The draft final rulemaking contains significant changes in several areas. These changes include:

• The proposed rulemaking provided the opportunity for affected unit operators to meet the emission limits by averaging with other units; however, commentators requested that specific methodologies be provided along with the option to utilize NO_x allowances. The draft final rulemaking provides a simplified and specific compliance mechanism that incorporates both averaging and allowance surrender as compliance options.

• The new provisions set a baseline of allowable emissions for each type of unit. An operator is accountable for any emissions from the units above these baselines. An operator may average NO_x emissions among the owner's affected units, install controls for one or more units or not control at all, in which case the operator may purchase or utilize NO_x allowances to cover any excess emissions.

• Because the provisions expand the opportunity to average across different types of units and among facilities, the optional emission rate limits have been eliminated. The same overall level of emission reductions is expected.

• The emergency unit exemptions have been eliminated. Emissions from the routine maintenance testing of standby units generally do not exceed the threshold amount and will remain unaffected.

• Emission limits in 25 Pa. Code Chapter 145 for lean burn and spark ignited engines are increased from 1.5 to 3.0 grams per Bhp/hr to reflect anticipated changes to the Federal SIP call rules that were remanded and are due for publication by the EPA. For similar technical reasons, the limits in 25 Pa. Code Chapter 129 for these types of engines were also revised. The baseline for cement kilns was set at a level that, in conjunction with the current individual facility emission limits contained in the SIP, achieves the level of emission control required by the SIP call.

• A new compliance option has been added to 25 Pa. Code Chapter 129 to encourage energy production from zero emission renewable energy sources. Owners and operators of affected units may install and operate renewable energy sources to generate NO_x credits or may acquire and use credits generated by other sources. Renewable energy production reduces some NO_x emitting power generation. However, under the Department's existing NO_x Budget Trading Program (program), renewable energy production will not result in actual, surplus and creditable emission reductions unless NO_x allowances are also retired. Therefore, the draft final rulemaking provides for the retirement of a matching quantity of NO_x allowances allocated in the new source set aside provision (in 25 Pa. Code § 145.42(d) (relating to NO_x allowance allocations)) of the existing program.

• Additional emission measurement options were added to 25 Pa. Code Chapters 129 and 145 to provide additional cost-effective alternatives.

While there is no legal requirement to provide an opportunity to comment upon the Department's recommendations for final rulemaking, the Department believes further discussion would serve the public interest in this instance.

B. Contact Persons

For further information or to request a copy of the draft final rulemaking, contact J. Wick Havens, Chief, Division of Air Resource Management, Bureau of Air Quality, 12th Floor, Rachel Carson State Office Building, P. O. Box 8468, Harrisburg, PA 17105-8468, (717) 787-9495, jhavens@state.pa.us; or Kristen M. Campfield, Assistant Counsel, Bureau of Regulatory Counsel, 9th Floor, Rachel Carson State Office Building, P. O. Box 8464, Harrisburg, PA 17105-8464, (717) 787-7060. Persons with a disability may use the AT&T Relay Service, (800) 654-5984 (TDD users) or (800) 654-5988 (voice users). The draft final rulemaking is available on the Department's website (www.dep.state.pa.us).

Written or electronic comments should be sent to J. Wick Havens at the previous address. If the sender does not receive an acknowledgement of electronic comments within 2 working days, the comment should be resubmitted to assure receipt. Comments must be received by January 19, 2004. A subject heading of the proposal and a return name and address must be included in each letter or transmission. Comments will not be accepted by facsimile or voice mail.

> KATHLEEN A. MCGINTY, Secretary

[Pa.B. Doc. No. 03-2392. Filed for public inspection December 19, 2003, 9:00 a.m.]

STATE POLICE

[37 PA. CODE CH. 23]

Administration of the Bureau of Liquor Control Enforcement; Age Compliance Check Program

Under 18 Pa.C.S. §§ 6308 and 6310 (relating to purchase, consumption, possession or transportation of liquor or malt or brewed beverages; and inducement of minors to buy liquor or malt or brewed beverages), this proposed rulemaking is necessary for the general administration of the age compliance program. This proposed rulemaking prescribes the manner in which compliance checks are to be performed and requires officers, employees and interns of the State Police Bureau of Liquor Control Enforcement (Bureau) to undergo approved training prior to participation in a compliance check.

Effect

The proposed rulemaking will affect the Bureau and establishments licensed to serve alcoholic beverages.

Fiscal Impact

The proposed rulemaking will impose minimal costs upon the State Police in developing and implementing the requisite training and the age compliance check program.

Paperwork Requirements

The proposed rulemaking will require the completion of additional forms, reports or other paperwork as prescribed and provided by the State Police.

Regulatory Review

Under section 5(a) of the Regulatory Review Act (71 P. S. § 745.5(a)), on December 8, 2003, the State Police submitted a copy of this proposed rulemaking to the Independent Regulatory Review Commission (IRRC) and to the Chairpersons of the House Judiciary Committee and the Senate Law and Justice Committee.

If IRRC has objections to any portion of the proposed rulemaking, it will notify the State Police within 30 days of the close of the public comment period. The notification shall specify the regulatory review criteria which have not been met by that portion. The Regulatory Review Act specifies detailed procedures for review, prior to final publication of the proposed regulations, by the State Police, the General Assembly and the Governor of objections raised.

Sunset Date

No sunset date has been assigned; however, every facet of this proposed rulemaking will be continuously reviewed for effectiveness, clarity and whether it is serving the greater interests of citizens of this Commonwealth.

Public Comment

Interested parties wishing to comment are invited to submit a written statement within 30 days of the publication of this proposed rulemaking in the *Pennsylvania* *Bulletin.* Each written statement must include the name, address and telephone number of the interested party and a concise statement with sufficient detail on the subject. Written statements should be directed to Syndi L. Guido, Policy Director, State Police, 1800 Elmerton Avenue, Harrisburg, PA 17110.

Contact Person

The contact person is Syndi L. Guido, Policy Director, State Police, 1800 Elmerton Avenue, Harrisburg, PA 17110, (717) 772-0905. Individuals with a disability who require an alternative format of this document (that is, large print, audio tape or Braille), should contact Syndi Guido to may make the necessary arrangements.

COL. JEFFREY B. MILLER, Commissioner

Commissioner

Fiscal Note: 17-64. No fiscal impact; (8) recommends adoption.

Annex A

TITLE 37. LAW

PART I. STATE POLICE

CHAPTER 23. ADMINISTRATION OF THE BUREAU OF LIQUOR CONTROL ENFORCEMENT AGE COMPLIANCE CHECK PROGRAM

GENERAL PROVISIONS

Sec. 23.1 Definitions

COMPLIANCE CHECKS

- 23.21. Required training.
- 23.22. Age compliance checks.

GENERAL PROVISIONS

§ 23.1. Definitions.

The following words and terms, when used in this chapter, have the following meanings unless the context clearly indicates otherwise:

Age compliance check—An undercover investigation of a licensed premises during which an underage buyer purchases or attempts to purchase liquor or malt or brewed beverages under the supervision of a Bureau officer.

Compliance—Refusing sale or service of liquor or malt or brewed beverages to the underage buyer.

Bureau officer—A State Police officer or liquor enforcement officer who is assigned to an age compliance check.

Enforcement Bureau (Bureau)—The Bureau of Liquor Control Enforcement of the State Police.

Licensed premises—A business licensed by the Liquor Control Board to sell liquor or malt or brewed beverages in this Commonwealth.

Liquor—Includes any alcoholic, spirituous, vinous, fermented or other alcoholic beverage, or combination of liquors and mixed liquor a part of which is spirituous, vinous, fermented or otherwise alcoholic, including all drinks and drinkable liquids, preparations or mixtures, and reused, recovered or redistilled denatured alcohol usable or taxable for beverage purposes which contain more than .5% of alcohol by volume, except pure ethyl alcohol and malt or brewed beverages.

Malt or brewed beverages—Any beer, lager beer, ale, porter or similar fermented malt beverage containing .5%

or more of alcohol by volume, by whatever name the beverage may be called.

Purchase—Obtaining food, nonalcoholic beverages, liquor, alcohol or malt or brewed beverages for consideration.

Sale or *sell*—The transfer of liquor, alcohol or malt or brewed beverages for consideration.

Underage buyer—An individual between 18 and 20 years of age who is an officer, employee or intern of the Enforcement Bureau and participates in an age compliance check.

COMPLIANCE CHECKS

§ 23.21. Required training.

(a) *Bureau officers.* Before participating in an age compliance check, Bureau officers shall complete training approved by the Enforcement Bureau.

(b) *Underage buyers.* Before participating in an age compliance check, an underage buyer shall complete a training course prescribed by the Enforcement Bureau, which includes instruction in at least the following areas of study:

(1) Applicable provisions of the Liquor Code (43 P. S.) and 18 Pa.C.S. (relating to the Crimes Code).

(2) Safety protocols.

(3) Undercover investigations.

(4) Testifying in court.

§ 23.22. Age compliance checks.

(a) The age compliance check shall be conducted with at least one bureau officer and one underage buyer.

(b) A Bureau officer shall be in charge of the age compliance check.

(c) A Bureau officer shall enter and remain inside the licensed premises during the age compliance check.

(d) The age compliance check shall be conducted at the licensed premises during regular business hours.

(e) While inside the licensed establishment, the Bureau officer will endeavor to maintain visual contact with the underage buyer.

(f) The Bureau officer shall observe the activity inside the licensed premises and determine if it is safe and appropriate to conduct the age compliance check.

(g) Underage buyers may purchase or attempt to purchase liquor or malt or brewed beverages only during an age compliance check and only while under the direct supervision of a Bureau officer.

(h) Underage buyers may not consume liquor or malt or brewed beverages.

(i) Upon purchase of liquor or malt or brewed beverages, the underage buyer shall deliver the liquor or malt or brewed beverages to the Bureau officer as soon as possible, consistent with safety protocols.

(j) A Bureau officer shall be responsible for insuring notification is made of the results of the age compliance check to the licensed premises.

(1) If the licensed premises is not in compliance, immediate verbal notification will be provided followed by written notification within 10 working days. (2) If the licensed premises is found to be in compliance, written notification of compliance will be provided to the licensed premises.

[Pa.B. Doc. No. 03-2393. Filed for public inspection December 19, 2003, 9:00 a.m.]

[37 PA. CODE CH. 41] Designation of Emergency Vehicles

Under 75 Pa.C.S. § 6106 (relating to designation of emergency vehicles by Pennsylvania State Police), the State Police may designate any vehicle or group of vehicles as emergency vehicles upon a finding that the designation is necessary to the preservation of life or property or to the execution of emergency governmental functions. Under existing regulations, the only vehicles eligible for emergency designation are those belonging to the Pennsylvania Emergency Management Agency, a local emergency management agency or a bona fide rescue organization. This proposed rulemaking amends § 41.5 (relating to eligibility) to allow the Department of Corrections (Department) to apply for emergency vehicle designation of Department vehicles used by its Hostage Rescue Teams, Hostage Negotiation Teams, Corrections Emergency Response Teams, Corrections Rifle Specialist Teams and Central Office Special Teams Coordinator.

Effect

The proposed rulemaking will affect the Department.

Fiscal Impact

The proposed rulemaking will have a minimal fiscal impact.

Paperwork Requirements

The proposed rulemaking will not require the completion of additional forms, reports or other paperwork.

Regulatory Review

Under section 5(a) of the Regulatory Review Act (71 P. S. § 745.5(a)), on December 8, 2003, the State Police submitted a copy of this proposed rulemaking to the Independent Regulatory Review Commission (IRRC) and to the Chairpersons of the House Judiciary Committee and the Senate Law and Justice Committee.

If IRRC has objections to any portion of the proposed rulemaking, it will notify the State Police within 30 days of the close of the public comment period. The notification shall specify the regulatory review criteria which have not been met by that portion. The Regulatory Review Act specifies detailed procedures for review, prior to final publication of the proposed regulations, by the State Police, the General Assembly and the Governor of objections raised.

Sunset Date

No sunset date has been assigned; however, every facet of this proposed rulemaking will be continuously reviewed for effectiveness, clarity and whether it is serving the greater interests of citizens of this Commonwealth.

Public Comment

Interested parties wishing to comment are invited to submit a written statement within 30 days of the publication of this proposed rulemaking in the *Pennsylvania Bulletin*. Each written statement must include the name, address and telephone number of the interested party and a concise statement with sufficient detail on the subject. Written statements should be directed to Syndi L. Guido, Policy Director, State Police, 1800 Elmerton Avenue, Harrisburg, PA 17110.

Contact Person

The contact person is Syndi L. Guido, Policy Director, State Police, 1800 Elmerton Avenue, Harrisburg, PA 17110, (717) 772-0905. Individuals with a disability who require an alternative format of this document (such as, large print, audio tape or Braille), should contact Syndi Guido to make the necessary arrangements.

> COL. JEFFREY B. MILLER, Commissioner

Fiscal Note: 17-66. No fiscal impact; (8) recommends adoption.

Annex A

TITLE 37. LAW PART I. STATE POLICE CHAPTER 41. DESIGNATION OF EMERGENCY VEHICLES

§ 41.5. Eligibility.

(a) *Considerations.* The following vehicles may qualify for an emergency vehicle designation:

* * * * *

(3) Department of Corrections vehicles used by members of the Department's Hostage Rescue Teams, Hostage Negotiation Teams, Corrections Emergency Response Teams, Corrections Rifle Specialist Teams and Central Office Special Teams Coordinator.

(b) *Exclusions*. Private vehicles of the following persons will not be considered for an emergency vehicle designation:

* * * * *

(6) Department of Corrections, its personnel, and members of its Hostage Rescue Teams, Hostage Negotiation Teams, Corrections Emergency Response Teams, Corrections Rifle Specialist Teams and Central Office Special Teams Coordinator.

* * * * *

[Pa.B. Doc. No. 03-2394. Filed for public inspection December 19, 2003, 9:00 a.m.]

NOTICES

DEPARTMENT OF AGING

PACE/PACENET Co-Payment Schedules

The Department of Aging, under the authority set forth in 62 P. S. § 2904(e)(5) and 6 Pa. Code § 22.11(d) (relating to general payment principles), approves co-payment schedules to be paid by all PACE and PACENET cardholders effective January 1, 2004. The co-payment to be paid by PACE cardholders will be a \$6 co-payment for generic or multiple-source drugs and \$9 for single-source drugs. The co-payment schedule for PACENET cardholders will be \$8 for multiple-source drugs and \$15 for single-source drugs. This action is necessitated by increased ingredient costs for prescription drugs dispensed under and reimbursed by the PACE Program.

NORA DOWD EISENHOWER,

Secretary

[Pa.B. Doc. No. 03-2395. Filed for public inspection December 19, 2003, 9:00 a.m.]

DEPARTMENT OF AGRICULTURE

Temporary Order Designating Chronic Wasting Disease a Dangerous Transmissible Disease

The Department of Agriculture (Department) designates Chronic Wasting Disease (CWD) a "dangerous transmissible disease" under the authority of 3 Pa.C.S. § 2322(d) (relating to neoplastic diseases, metabolic diseases and heritable diseases). This designation will facilitate the Department's efforts to detect and contain CWD and will assist this Commonwealth's cervid industry in developing control programs for the disease.

CWD is a disease of whitetail deer, elk and other cervids and is a member of the group of diseases known as transmissible spongiform encephalopathies (TSEs). Other more well known TSEs are scrapie and bovine spongiform encephalopathy (BSE) or "mad cow" disease. All are thought to be caused by a protein that has converted to an abnormal infectious form prion. There is some evidence, in the case of BSE, that humans may become infected through consumption of meat products containing central nervous system tissues, thus there is a significant public health interest concerning all TSEs.

Recently, many states have instituted import regulations that require cervids entering those states be from herds that are participating in a surveillance program and that the state of origin have authority to take action in the event that CWD is diagnosed. To support our captive cervid industry and to keep these markets open, it will be necessary for the Department to assist in the development and oversight of a surveillance program and to take action in the event that a case of CWD is diagnosed. The authority to do so will depend on the designation of CWD as a "dangerous transmissible" disease.

The Department has authority under 3 Pa.C.S. §§ 2301—2389 (relating to the Domestic Animal Law) to regularly monitor the domestic animal population of this Commonwealth to determine the prevalence, incidence and location of transmissible diseases. The Department has authority under this act to declare a particular disease not contained in the original act to be a "dangerous transmissible" disease through issuance of a temporary order.

This order is a temporary order, as required under 3 Pa.C.S. § 2322(d). It is a reissuance of earlier 1-year temporary orders published at 32 Pa.B. 316 (January 19, 2002) and 33 Pa.B. 204 (January 11, 2003). This order shall take effect January 4, 2004, and shall remain in effect until no later than January 4, 2005. The Department may: (1) reissue this temporary order to extend the designation beyond January 4, 2005; (2) allow this temporary order to expire on January 4, 2005; (3) supplant this temporary order with a formal regulation designating CWD a "dangerous transmissible disease"; or (4) modify this temporary order.

Questions regarding this temporary order should be directed to John I. Enck, Jr., VMD, Director, Bureau of Animal Health and Diagnostic Services, 2301 North Cameron Street, Harrisburg, PA 17110-9408, (717) 783-6677.

> DENNIS C WOLFF, Secretary

[Pa.B. Doc. No. 03-2396. Filed for public inspection December 19, 2003, 9:00 a.m.]

DEPARTMENT OF BANKING

Action on Applications

The Department of Banking, under the authority contained in the act of November 30, 1965 (P. L. 847, No. 356), known as the Banking Code of 1965; the act of December 14, 1967 (P. L. 746, No. 345), known as the Savings Association Code of 1967; the act of May 15, 1933 (P. L. 565, No. 111), known as the Department of Banking Code; and the act of December 19, 1990 (P. L. 834, No. 198), known as the Credit Union Code, has taken the following action on applications received for the week ending December 9, 2003.

NOTICES

BANKING INSTITUTIONS

| DANKING INSTITUTIONS | | | | | | | | |
|---|---|---------------|---|-----------|--|--|--|--|
| Holding Company Acquisitions | | | | | | | | |
| Date | Name of Corporation | | Location | Action | | | | |
| 12-5-03 | First Commonwealth Financial Corporation, IN, to acquire 100% of the voting shares of Pittsburgh Financial Corp., Wexford | | Indiana | Effective | | | | |
| | Consolidations | s, Mergers ar | nd Absorptions | | | | | |
| Date | Name of Bank | | Location | Action | | | | |
| 12-5-03 | Fist Commonwealth Bank, IN, and Pittsburgh Savings Bank, Pittsburgh Surviving Institution— First Commonwealth Bank, IN | | Indiana | Effective | | | | |
| All former branch offices of Pittsburgh Savings Bank will become branch offices of First Commonwealth Bank, including the former main office located at: | | | | | | | | |
| | 225 Ross Street Pittsburgh Allegheny County | | | | | | | |
| | Bra | nch Applicat | ions | | | | | |
| Date | Name of Bank | | Location | Action | | | | |
| 11-12-03 | Irwin Bank and Trust Company Irwin Westmoreland County | | 4 Triangle Drive Greensburg Westmoreland County | Opened | | | | |
| 12-4-03 | First CornerStone Bank King of Prussia Montgomery County | | 368 Schuylkill Road Phoenixville Chester County | Approved | | | | |
| 12-4-03 | Northwest Savings Bank Warren Warren County | | 1055 Baltimore Street Hanover Penn Township York County | Approved | | | | |
| 12-4-03 | Northwest Savings Bank Warren Warren County | | 370 West Governor Road Hershey Derry Township Dauphin County | Approved | | | | |
| 12-8-03 | Farmers and Merchants Trust Company Chambersburg Franklin County | | 800 East High Street Carlisle Cumberland County | Filed | | | | |
| Branch Relocations/Consolidations | | | | | | | | |
| Date | Name of Bank | | Location | Action | | | | |
| 12-5-03 | Citizens Bank of Pennsylvania Philadelphia Philadelphia County | | Consolidation of the following five branch offices: | Filed | | | | |
| Into: | 735 Church Lane Yeadon Delaware County | Into: | 1515 Market Street Philadelphia Philadelphia County | | | | | |
| From: | 1024 Church Lane* Yeadon Delaware County | From: | 30 South 15th Street* Philadelphia Philadelphia County | | | | | |
| Into: | 2nd and Olive Streets Media Delaware County | Into: | 6503 Haverford Avenue* Philadelphia Philadelphia County | | | | | |
| | | | | | | | | |

NOTICES

| Date | Name of Bank | | Location | Action | | | |
|----------|--|---------------------------|---|------------------------------|--|--|--|
| From: | 119 West State Street* Media Delaware County | From: | 427 North 63rd Street Philadelphia Philadelphia County | | | | |
| Into: | 8345 Ridge Avenue* Philadelphia Philadelphia County | | | | | | |
| From: | 7568 Ridge Avenue Philadelphia Philadelphia County | | | | | | |
| | <i>Note</i> : Branches marked with an "*" will become branches of Citizens Bank of Pennsylvania as a result of a pending merger with Roxborough-Manayunk Bank. | | | | | | |
| 12-8-03 | Allegheny Valley Bank of Pittsburgh Pittsburgh Allegheny County | To: | 875 Greentree Road Pittsburgh Allegheny County | Filed | | | |
| | | From: | 1165 McKinney Lane Pittsburgh Allegheny County | | | | |
| 12-9-03 | Northwest Savings Bank Warren Warren County | To: | 22 Franklin Village Mall East Franklin Township Armstrong County | Approved | | | |
| | | From: | 12 Franklin Village Mall East Franklin Township Armstrong County | | | | |
| | | | and 165 Butler Road West Kittanning Armstrong County | | | | |
| | Branch | Discontinu | lances | | | | |
| Date | Name of Bank | | Location | Action | | | |
| 12-4-03 | Northwest Savings Bank Warren Warren County | | 24 West Orange Street Lancaster Lancaster County | Approved | | | |
| | Article | s of Amend | ment | | | | |
| Date | Name of Bank | | Purpose | Action | | | |
| 12-4-03 | West Milton State Bank West Milton Union County | | The amendment to Article 5 of the Articles of Incorporation provides for the acquisition of limited trust powers. | Approved and Effective | | | |
| | SAVING | S INSTITU | TIONS | | | | |
| | I | No activity. | | | | | |
| | CRE | EDIT UNIO | NS | | | | |
| | С | onversions | | | | | |
| Date | Name of Credit Union | | Location | Action | | | |
| 11-21-03 | Philadelphia Telco Credit Union d/b/a/ TruMark Financial Credit Union Trevose Bucks County | | Philadelphia | Filed | | | |
| | Application represents request to convert Delaware, Montgomery and Philadelphia | credit union Counties. | to a community charter including Bucks | , Chester, | | | |
| | · · · | | A. WILLIAM SCH | ENCK, III, Secretary | | | |
| | [Pa.B. Doc. No. 03-2397. Filed for | r public inspection | December 19, 2003, 9:00 a.m.] | J | | | |

6232

Freedom Credit Union Community Charter Application; Doc. No. APP-2003-01

Notice of Extension of Time Period to File Protests, Objections or Other Written Comments

Whereas, the original deadline for filing protests, objections or other written comments in the above-captioned matter was originally December 5, 2003; and

Whereas, the Commonwealth of Pennsylvania, Department of Banking ("Department") has received several protests, objections or other written comments related to the above-captioned matter; and

Whereas, the Department believes that additional protests, objections or other written comments related to the above-captioned matter may be forthcoming; and *Whereas*, in the interests of fairness and a comprehensive review of the above-captioned matter, the Department believes that more time is warranted to file protests, objections or other written comments related to the above-captioned matter.

And Now, Therefore, pursuant to 10 Pa. Code § 3.5(b), the Commonwealth of Pennsylvania, Department of Banking, hereby extends the time period to file with the Department protests, objections or other written comments related to the above-captioned matter until January 5, 2004.

A. WILLIAM SCHENCK, III,

Secretary

[Pa.B. Doc. No. 03-2398. Filed for public inspection December 19, 2003, 9:00 a.m.]

DEPARTMENT OF EDUCATION

Professional Standards and Practices Commission; Application of Lindalee Slegelmilch for Reinstatement of Teaching Certificates; Doc. No. RE-03-02

Opportunity for Hearing and Invitation to Protest

Under the Professional Educator Discipline Act (act) (24 P. S. §§ 2070.1a—2070.18a), the Professional Standards and Practices Commission (Commission) will consider the application of Lindalee Slegelmilch for reinstatement of her teaching certificates.

Lindalee Slegelmilch filed an application for reinstatement of her teaching certificates under section 16 of the act (24. P. S. § 2070.16), 1 Pa. Code §§ 35.1 and 35.2 (relating to applications) and 22 Pa. Code § 233.14. Under section 16 of the act, the Department of Education, on November 25, 2003, opposed Lindalee Slegelmilch's reinstatement.

In accordance with the act, 1 Pa. Code §§ 35.1 and 35.2 and 22 Pa. Code § 233.14(d), the Commission will act upon the application without hearing, unless within 30 days after the publication of this notice a written request for public hearing is filed with the Commission, along with a notice of intervention, a petition to intervene or protest in accordance with 1 Pa. Code §§ 35.23 and 35.24 (relating to protests) or 1 Pa. Code §§ 35.27—35.32 (relating to intervention).

Petitions to intervene, protests and requests for hearing shall be filed by 4 p.m. on the due date prescribed by this notice with Carolyn Angelo, Executive Director, Professional Standards and Practices Commission, 333 Market Street, Harrisburg, PA 17126-0333.

Persons with a disability who wish to attend the hearing, if held, and require an auxiliary aid, service or other accommodation to participate should contact Suzanne B. Markowicz, (717) 787-6576 to discuss how the Commission may best accommodate their needs.

VICKI L. PHILLIPS, Ed.D., Secretary

[Pa.B. Doc. No. 03-2399. Filed for public inspection December 19, 2003, 9:00 a.m.]

DEPARTMENT OF ENVIRONMENTAL PROTECTION

Applications, Actions and Special Notices

APPLICATIONS

THE CLEAN STREAMS LAW AND THE FEDERAL CLEAN WATER ACT APPLICATIONS FOR NATIONAL POLLUTION DISCHARGE ELIMINATION SYSTEM (NPDES) PERMITS AND WATER QUALITY MANAGEMENT (WQM) PERMITS

This notice provides information about persons who have applied for a new, amended or renewed NPDES or WQM permit, a permit waiver for certain stormwater discharges or submitted a Notice of Intent (NOI) for coverage under a General Permit. The applications concern, but are not limited to, discharges related to industrial, animal or sewage waste, discharges to groundwater, discharges associated with municipal separate storm sewer systems (MS4), stormwater associated with construction activities or concentrated animal feeding operations (CAFOs). This notice is provided in accordance with 25 Pa. Code Chapters 91 and 92 and 40 CFR Part 122, implementing The Clean Streams Law (35 P. S. §§ 691.1—691.1001) and the Federal Clean Water Act.

| Location | Permit Authority | Application Type or Category |
|-------------|------------------|--|
| Section I | NPDES | Renewals |
| Section II | NPDES | New or amendment |
| Section III | WQM | Industrial, sewage or animal waste; discharge into groundwater |
| Section IV | NPDES | MS4 individual permit |
| Section V | NPDES | MS4 permit waiver |
| Section VI | NPDES | Individual permit stormwater construction |
| Section VII | NPDES | NOI for coverage under NPDES general permits |

For NPDES renewal applications in Section I, the Department of Environmental Protection (Department) has made a tentative determination to reissue these permits for 5 years subject to effluent limitations and monitoring and reporting requirements in their current permits, with appropriate and necessary updated requirements to reflect new and changed regulations and other requirements.

For applications for new NPDES permits and renewal applications with major changes in Section II, as well as applications for MS4 individual permits and individual stormwater construction permits in Sections IV and VI, the Department, based upon preliminary reviews, has made a tentative determination of proposed effluent limitations and other terms and conditions for the permit applications. These determinations are published as proposed actions for comments prior to taking final actions.

Unless indicated otherwise, the EPA Region III Administrator has waived the right to review or object to proposed NPDES permit actions under the waiver provision in 40 CFR 123.24(d).

Persons wishing to comment on an NPDES application are invited to submit a statement to the contact office noted before the application within 30 days from the date of this public notice. Persons wishing to comment on a WQM permit application are invited to submit a statement to the office noted before the application within 15 days from the date of this public notice. Comments received within the respective comment periods will be considered in the final determinations regarding the applications. Comments should include the name, address and telephone number of the writer and a concise statement to inform the Department of the exact basis of a comment and the relevant facts upon which it is based.

The Department will also accept requests for a public hearing on applications. A public hearing may be held if the responsible office considers the public response significant. If a hearing is scheduled, a notice of the hearing will be published in the *Pennsylvania Bulletin* and a newspaper of general circulation within the relevant geographical area. The Department will postpone its final determination until after any public hearings are held.

Persons with a disability who require an auxiliary aid, service, including TDD users, or other accommodations to seek additional information should contact the Department through the Pennsylvania AT&T Relay Service at (800) 654-5984.

I. NPDES Renewal Applications

Southeast Region: Water Management Program Manager, Lee Park, Suite 6010, 555 North Lane, Conshohocken, PA 19428.

| NPDES Permit | Facility Name and | County and | Stream Name | EPA Waived |
|--------------|--|-----------------------------------|----------------------------------|------------|
| No. (Type) | Address | Municipality | (Watershed No.) | Y/N ? |
| PA0050881 | North Penn School District 400 Penn Street Lansdale, PA 19444 | Montgomery Township and County | UNT to Little Neshaminy Creek | Y |

Northeast Region: Water Management Program Manager, 2 Public Square, Wilkes-Barre, PA 18711-0790.

| NPDES Permit No. (Type) | Facility Name and Address | County and Municipality | Stream Name (Watershed No.) | EPA Waived Y/N ? |
|----------------------------|--|----------------------------------|---|---------------------|
| PA0060852 | St. Michael's School P. O. Box 370 Tunkhannock, PA 18657-0370 | Falls Township Wyoming County | North Branch Susquehanna River 4G | Y |
| PA0062448 | James C. Williams, SFR 104 Florence Drive Shohola, PA 18458-3511 | Pike County Dingman Township | Nitche Pond 1D | Y |

Southcentral Region: Water Management Program Manager, 909 Elmerton Avenue, Harrisburg, PA 17110, (717) 705-4707.

| NPDES Permit | Facility Name and | County and | Stream Name | EPA Waived |
|--------------|--|---------------------------------|------------------------|------------|
| No. (Type) | Address | Municipality | (Watershed No.) | Y/N ? |
| PA0087114 | Manolo and Rosalie Calvo 103 Warrington Road Dillsburg, PA 17019 | York County Carroll Township | Stoney Creek Run 7F | Y |

| Northcentral F | Region: Water Management I | Program Manager, 208 West Third | d Street, Williamsport, PA 1770 | 01. |
|----------------------------|---|--|--|---------------------|
| NPDES Permit No. (Type) | Facility Name and Address | County and Municipality | Stream Name (Watershed No.) | EPA Waived Y/N ? |
| PA0208566 IW | BTR Inc. P. O. Box 355 Milton, PA 17847 | Northumberland County Turbot Township | Storm Sewer to Limestone Run 10D | Y |
| Northwest Reg | tion: Water Management Pro | ogram Manager, 230 Chestnut Str | eet, Meadville, PA 16335-3481. | , |
| NPDES Permit No. (Type) | Facility Name and Address | County and Municipality | Stream Name (Watershed No.) | EPA Waived Y/N ? |
| PA0222526 | Mark E. Donick/William Euliano 1030 East 5th Avenue Warren, PA 16365 | Glade Township Warren County | Unnamed tributary to Quaker Run | Y |
| Northwest Reg 332-6860. | tion: Oil and Gas Managen | nent Program Manager, 230 Ches | tnut Street, Meadville, PA 163 | 335-3481, (814) |
| NPDES Permit No. (Type) | Facility Name and Address | County and Municipality | Stream Name (Watershed No.) | EPA Waived Y/N ? |

II. Applications for New or Expanded Facility Permits, Renewal of Major Permits and EPA Nonwaived Permit Applications

Allegheny River

16-G

Northcentral Region: Water Management Program Manager, 208 West Third Street, Williamsport, PA 17701.

Venango County

Sandycreek Township

PA0228761, SIC 4952, **Bakercrest Home for the Elderly**, R. D. 2, Box 195, Millerton, PA 16936. This proposed facility will be in Rutland Township, **Tioga County**.

Description of Proposed Activity: Proposed construction of a 5,000 gpd sewage treatment plant to serve a 35-bed nursing home, replacing the failed on-lot system.

The receiving stream, unnamed tributary to Bear Creek, is in State Water Plan watershed 4A and is classified for TSF. The nearest downstream public water supply intake considered during this evaluation is the PA-NY border on the Tioga River, 24 river miles below the point of discharge.

The proposed effluent limits for Outfall 001 are based on a design flow of 0.005 mgd:

| Parameter | Average Monthly (mg/L) | Average Weekly (mg/L) | Maximum Daily (mg/L) | Instantaneous Maximum (mg/L) |
|---------------------------|---------------------------|---------------------------------|-------------------------|---------------------------------|
| CBOD ₅ TSS | 10 20 | | | 20 40 |
| NH ₃ -N TRC | Report Report | | | |
| pH Fecal Coliform | Ĩ | 6.0 to 9.0 a 200/100 mL as g | | |

Southwest Region: Water Management Program Manager, 400 Waterfront Drive, Pittsburgh, PA 15222-4745.

PA0217905, Industrial Waste, SIC, 4941, **Municipal Authority of the Borough of Oakmont**, P. O. Box 73, 721 Allegheny Avenue, Oakmont, PA 15139. This application is for renewal of an NPDES permit to discharge treated process water from the Hulton Treatment Plant in Oakmont Borough, **Allegheny County**.

The following effluent limitations are proposed for discharge to the receiving waters, Allegheny River and Falling Springs Run, classified as a WWF with existing and/or potential uses for aquatic life, water supply and recreation. The first existing/proposed downstream potable water supply is Fox Chapel Authority, 255 Alpha Drive, RIDC Industrial Park, Pittsburgh, PA 15238, 2.6 miles below the discharge point.

Outfall 001: existing discharge, design flow of 0.15 mgd.

Allegheny Environmental

Corporation

P. O. Box 744 Franklin, PA 16323

PA0102903

| | Mass (lb/day) | | Concentration (mg/l) | | r∕l) |
|---|--------------------|------------------|----------------------|------------------|--------------------------|
| Parameter | Average Monthly | Maximum Daily | Average Monthly | Maximum Daily | Instantaneous Maximum |
| Flow (mgd) Suspended Solids Total Residual Chlorine | Monitor a | nd Report | 30 0.012 | 60 | 75 0.03 |

PENNSYLVANIA BULLETIN, VOL. 33, NO. 51, DECEMBER 20, 2003

Υ

| | Mass (| lb/day) | C | Concentration (mg | ·/l) |
|--|----------------------------|---------------------|--------------------------------|-------------------|---------------------------------|
| Parameter | Average Monthly | Maximum Daily | Average Monthly | Maximum Daily | Instantaneous Maximum |
| Aluminum Iron Manganese | | | 0.5 1.5 1.0 | 1.0 3.0 2.0 | 1.25 3.75 2.50 |
| pH | not less than 6.0 | nor greater than | | 2.0 | 2.00 |
| Outfall 002: existing discharge | , design flow of 0.1 | 5 mgd. | | | |
| | Mass (| lb⁄day) | C | Concentration (mg | ·/l) |
| Parameter | Average Monthly | Maximum Daily | Average Monthly | Maximum Daily | Instantaneous Maximum |
| Flow (mgd) | Monitor a | nd Report | 2.2 | | |
| Suspended Solids Total Residual Chlorine Aluminum | | | 30 0.5 4.0 | | 60 1.25 8.0 |
| Iron Manganese pH | not less than 6.0 | nor greater than | 2.0 1.0 9.0 | | 4.0 2.0 |
| Outfall 003: existing discharge | | - | | | |
| | - | lb/day) | C | Concentration (mg | ·/l) |
| Parameter | Average Monthly | Maximum Daily | Average Monthly | Maximum Daily | Instantaneous Maximum |
| Flow (mgd) | Monitor a | nd Report | 2.2 | | |
| Suspended Solids Total Residual Chlorine Aluminum Iron Manganese | | | 30 0.5 4.0 2.0 1.0 | | 60 1.25 8.0 4.0 2.0 |
| pH | not less than 6.0 | nor greater than | | | 2.0 |
| Outfalls 004–007: existing dis | charge, design flow | of N/A | | | |
| | Mass (| lb/day) | C | Concentration (mg | ·/l) |
| Parameter | Average Monthly | Maximum Daily | Average Monthly | Maximum Daily | Instantaneous Maximum |
| | The discharge fro only. | om these outfalls s | shall consist of u | ncontaminated st | ormwater runoff |

The EPA waiver is in effect.

PA0020613, Sewage, **Waynesburg Borough**, 90 East High Street, Waynesburg, PA 15370. This application is for renewal of an NPDES permit to discharge treated sewage from Waynesburg STP in Franklin Township, **Greene County**.

The following effluent limitations are proposed for discharge to the receiving waters, known as South Fork Tenmile Creek, which are classified as a WWF with existing and/or potential uses for aquatic life, water supply and recreation. The first downstream potable water supply intake from this facility is the Tri-County Joint Municipal Authority on the Monongahela River.

Outfall 001: existing discharge, design flow of 0.8 mgd.

| 0 0 | 0 0 | | | |
|---|--|--|------------------|---------------------------------------|
| | | Concentra | ation (mg/l) | |
| Parameter | Average Monthly | Average Weekly | Maximum Daily | Instantaneous Maximum |
| CBOD ₅ (5-1 to 10-31) (11-1 to 4-30) Suspended Solids Ammonia Nitrogen (5-1 to 10-31) (11-1 to 4-30) Lead | 20 25 30 2.0 4.0 0.009 | 30 38 45 3.0 6.0 | 0.018 | 40 50 60 4.0 8.0 0.023 |
| Fecal Coliform (5-1 to 9-30) (10-1 to 4-30) Total Residual Chlorine Dissolved Oxygen pH | 200/100 ml as a geo 2,000/100 ml as a g 0.15 not less than 5.0 mg | 200/100 ml as a geometric mean 2,000/100 ml as a geometric mean | | 0.50 |

Other Conditions: Outfalls 002 and 003, which discharge to the receiving waters known as South Fork Tenmile Creek, serve as combined sewer overflows necessitated by stormwater entering the sewer system and exceeding the hydraulic capacity of the sewers and/or the treatment plant. These are permitted to discharge only for this reason. At this time, there are no specific effluent limitations on the outfalls. Each discharge shall be monitored for cause, frequency, duration and quantity of flow.

The EPA waiver is in effect.

PA0022306, Sewage, **Brownsville Municipal Authority**, P. O. Box 330, Brownsville, PA 15417-0330. This application is for renewal of an NPDES permit to discharge treated sewage from the Shady Avenue STP in Brownsville Borough, **Fayette County**.

The following effluent limitations are proposed for discharge to the receiving waters, known as Dunlap Creek, which are classified as a WWF with existing and/or potential uses for aquatic life, water supply and recreation. The first downstream potable water supply intake from this facility is the Newell Municipal Authority on the Monongahela River.

Outfall 001: existing discharge, design flow of 0.96 mgd.

| | | Concentra | ation (mg/l) | |
|--|--|-------------------|------------------|--------------------------|
| Parameter | Average Monthly | Average Weekly | Maximum Daily | Instantaneous Maximum |
| CBOD ₅ Suspended Solids Ammonia Nitrogen | 25 30 | 38 45 | | 50 60 |
| (5-1 to 10-31) (11-1 to 4-30) Fecal Coliform | 8.0 24.0 | 12.0 36.0 | | 16.0 48.0 |
| (5-1 to 9-30) (10-1 to 4-30) Total Residual Chlorine pH | 200/100 ml as a geo 10,000/100 ml as a 1.0 not less than 6.0 no | geometric mean | | 3.3 |

Outfalls 003 and 006, which discharge to the receiving waters known as Monongahela River, and Outfalls 004 and 005, which discharge to the receiving waters known as Dunlap Creek, serve as combined sewer overflows necessitated by stormwater entering the sewer system and exceeding the hydraulic capacity of the sewers and/or the treatment plant. These are permitted to discharge only for this reason. At this time, there are no specific effluent limitations on the outfalls. Each discharge shall be monitored for cause, frequency, duration and quantity of flow.

The EPA waiver is in effect.

PA0025941, Sewage, **Canonsburg Houston Joint Authority**, 68 East Pike Street, Canonsburg, PA 15317. This application is for renewal of an NPDES permit to discharge treated sewage from Canonsburg Houston Joint Authority Wastewater Treatment Plant in Cecil Township, **Washington County**.

The following effluent limitations are proposed for discharge to the receiving waters, known as Chartiers Creek, which are classified as a WWF with existing and/or potential uses for aquatic life, water supply and recreation. The first downstream potable water supply intake from this facility is the West View Municipal Authority on the Ohio River.

Outfall 001: existing discharge, design flow of 5.0 mgd.

| | Concentration (mg/l) | | | |
|---|---|---------------------------------|------------------|-------------------------------|
| Parameter | Average Monthly | Average Weekly | Maximum Daily | Instantaneous Maximum |
| CBOD ₅ (5-1 to 10-31) (11-1 to 4-30) Suspended Solids Ammonia Nitrogen (5-1 to 10-31) (11-1 to 4-30) | 20 25 30 4.0 7.0 | 30 37.5 45 6.0 10.5 | | 40 50 60 8.0 14.0 |
| Fecal Coliform (5-1 to 9-30) (10-1 to 4-30) Total Residual Chlorine Dissolved Oxygen pH | 200/100 ml as a geo 2,000/100 ml as a g 0.6 not less than 5 mg/l not less than 6.0 no | eometric mean I | | 2.0 |

The EPA waiver is not in effect.

PA0033723, Sewage, **The Davis Company, LLC**, P. O. Box 551, Waynesburg, PA 15370. This application is for renewal of an NPDES permit to discharge treated sewage from The Davis Company LLC Sewage Treatment Plant in Wayne Township, **Greene County**.

The following effluent limitations are proposed for discharge to the receiving waters, known as Roberts Run, which are classified as a WWF with existing and/or potential uses for aquatic life, water supply and recreation. The first downstream potable water supply intake from this facility is the East Dunkard Water Association.

Outfall 001: existing discharge, design flow of 0.001 mgd.

| | Concentration (mg/l) | | | |
|--|---|-------------------|------------------|--------------------------|
| Parameter | Average Monthly | Average Weekly | Maximum Daily | Instantaneous Maximum |
| CBOD ₅ Suspended Solids | 25 30 | | | 50 60 |
| Ammonia Nitrogen (5-1 to 10-31) (11-1 to 4-30) | 8.0 16.0 | | | 16.0 32.0 |
| Fecal Coliform (5-1 to 9-30) (10-1 to 4-30) Total Residual Chlorine pH | 200/100 ml as a geo 8,000/100 ml as a g 1.4 not less than 6.0 no | eometric mean | | 3.3 |

The EPA waiver is in effect.

PA0091936, Sewage, Indiana County Municipal Service Authority, 827 Water St., Indiana, PA 15701. This application is for renewal of an NPDES permit to discharge treated sewage from the Aultman STP in Center Township, **Indiana County**.

The following effluent limitations are proposed for discharge to the receiving waters, known as tributary of Aultman Run, which are classified as a TSF with existing and/or potential uses for aquatic life, water supply and recreation. The first downstream potable water supply intake from this facility is the Saltsburg Municipal Water Works.

Outfall 001: existing discharge, design flow of .025 mgd.

| | Concentration (mg/l) | | | |
|--|---|-------------------|------------------|--------------------------|
| Parameter | Average Monthly | Average Weekly | Maximum Daily | Instantaneous Maximum |
| CBOD₅ Suspended Solids Ammonia Nitrogen | 25 30 | 37.5 45 | | 50 60 |
| (5-1 to 10-31) (11-1 to 4-30) | 2.5 7.5 | 3.8 11.0 | | 5.0 15.0 |
| Fecal Coliform (5-1 to 9-30) (10-1 to 4-30) Total Residual Chlorine Dissolved Oxygen pH | 200/100 ml as a geo 3,000/100 ml as a geo 0.3 not less than 4 mg/l not less than 6.0 no | eometric mean | | 0.7 |

The EPA waiver is in effect.

PA0110531, Sewage, Ligonier Mountain Land Company, 146 West Main Street, Somerset, PA 15501. This application is for renewal of an NPDES permit to discharge treated sewage from Ligonier Highlands STP in Jenner Township, Somerset County.

The following effluent limitations are proposed for discharge to the receiving waters, known as Beaverdam Run, which are classified as a CWF with existing and/or potential uses for aquatic life, water supply and recreation. The first downstream potable water supply intake from this facility is the Greater Johnstown Water Authority.

Outfall 001: existing discharge, design flow of 0.04 mgd.

| Concentration (mg/l) | | | |
|---|---|--|--|
| Average Monthly | Average Weekly | Maximum Daily | Instantaneous Maximum |
| 10 10 | | | 20 20 |
| 2.0 3.0 | | | 4.0 6.0 |
| 2,000/100 ml as a g 0.02 not less than 6 mg/l | eometric mean I | | 0.05 |
| | <i>Monthly</i> 10 10 2.0 3.0 200/100 ml as a geo 2,000/100 ml as a g 0.02 not less than 6 mg/ | Average Monthly 10 10 2.0 3.0 200/100 ml as a geometric mean 2,000/100 ml as a geometric mean | Average Average Maximum Monthly Weekly Daily 10 10 2.0 3.0 200/100 ml as a geometric mean 2,000/100 ml as a geometric mean 2,000/100 ml as a geometric mean 0.02 not less than 6 mg/l 10 |

The EPA waiver is in effect.

PA0252590, Sewage, Center Township, P. O. Box 435, 100 Municipal Drive, Rogersville, PA 15359. This application is for issuance of an NPDES permit to discharge treated sewage from Rogersville STP in Center Township, Greene County.

The following effluent limitations are proposed for discharge to the receiving waters, known as South Fork Tenmile Creek, which are classified as a HQ WWF with existing and/or potential uses for aquatic life, water supply and recreation. The first downstream potable water supply intake from this facility is the Tri County Joint Municipal Authority.

Outfall 001: new discharge, design flow of 0.03 mgd.

| | Concentration (mg/l) | | | |
|---|--|-------------------|------------------|--------------------------|
| Parameter | Average Monthly | Average Weekly | Maximum Daily | Instantaneous Maximum |
| CBOD ₅ Suspended Solids Ammonia Nitrogen | 10 10 | | | 20 20 |
| (5-1 to 10-31) (11-1 to 4-30) | 1.5 4.5 | | | 3.0 9.0 |
| Fecal Coliform (5-1 to 9-30) (10-1 to 4-30) | 200/100 ml as a geo 2,000 as a geometri | | | |
| Total Residual Chlorine* Dissolved Oxygen pH | 1.4 not less than 5 mg/ not less than 6.0 no | l | | 3.3 |
| Nitrite-Nitrate | | | and Report | |

* This parameter shall be effective if chlorination is used for disinfection.

The EPA waiver is in effect.

Northwest Region: Water Management Program Manager, 230 Chestnut Street, Meadville, PA 16335-3481.

PA0239364, Sewage, **Gail A. and Richard H. Cannon**, 2482 West Washington Street, Bradford, PA 16701. This proposed facility is in Corydon Township, **McKean County**.

Description of Proposed Activity: Discharge of treated sewage from a nonmunicipal STP.

The receiving water, Willow Creek, is in State Water Plan 16-B and is classified for HQ CWF, aquatic life, water supply and recreation. The nearest downstream potable water supply is the Emlenton Water Company on the Allegheny River, approximately 130 miles below the point of discharge.

The proposed effluent limits for Outfall 001 are based on a design flow of 0.0004 MGD.

| | Concentration (mg/l) | | |
|-------------------------|---------------------------|--------------------------|---------------------------------|
| Parameter | Average Monthly (mg/l) | Average Weekly (mg/l) | Instantaneous Maximum (mg/l) |
| Flow | XX | | |
| CBOD ₅ | 10 | | 20 |
| Total Suspended Solids | 20 | | 40 |
| Fecal Coliform | 200/1 | 00ml as a geometric av | verage |
| Total Residual Chlorine | | 0 | XX |
| рН | 6.0 to | 9.0 standard units at a | ll times |
| XX—Monitor and report. | | | |

The EPA waiver is in effect.

PA0005061, Amendment No. 3, Industrial Waste, **Orion Power Midwest, L. P.—New Castle Power Plant**, 2187 SR 168 South, P. O. Box 325, West Pittsburgh, PA 16160-0325. This existing facility is in Taylor Township, **Lawrence County**.

Description of Proposed Activity: Continuing discharge of untreated once-through noncontact cooling water.

The receiving water, Beaver River, is in State Water Plan 20-B and is classified for WWF, aquatic life, water supply and recreation. The nearest downstream potable water supply is on the Beaver River, approximately 16 miles below the point of discharge.

The proposed effluent limits for Outfall 001 based on a design flow of 139.3 MGD.

| | Concentration (mg/l) | | | |
|--|---------------------------|-------------------------|---------------------------------|--|
| Parameter | Average Monthly (mg/l) | Maximum Daily (mg/l) | Instantaneous Maximum (mg/l) | |
| Flow Total Residual Chlorine *Final Heat Rejection Rates | XX Max. 24-hr Avg. | Max. Weekly Avg. | 0.2 | |
| - | (mBtu/day) | (mBtu/day) | | |
| (1-1 to 1-31) | 49,096 | XX | | |
| (2-1 to 2-28) | 46,516 | XX | | |
| (3-1 to 3-31) | 41,096 | XX | | |

PENNSYLVANIA BULLETIN, VOL. 33, NO. 51, DECEMBER 20, 2003

| | Concentration (mg/l) | | | |
|------------------|---------------------------|-------------------------|---------------------------------|--|
| Parameter | Average Monthly (mg/l) | Maximum Daily (mg/l) | Instantaneous Maximum (mg/l) | |
| (4-1 to 4-15) | 46,465 | XX | | |
| (4-16 to 4-30) | 41,959 | XX | | |
| (5-1 to 5-15) | 20,610 | XX | | |
| (5-16 to 5-31) | 38,334 | XX | | |
| (6-1 to 6-15) | 48,413 | XX | | |
| (6-16 to 6-30) | 39,078 | XX | | |
| (7-1 to 7-31) | 43,303 | XX | | |
| (8-1 to 8-15) | 35,490 | XX | | |
| (8-16 to 8-31) | 39,749 | XX | | |
| (9-1 to 9-15) | 38,451 | XX | | |
| (9-16 to 9-30) | 40,548 | XX | | |
| (10-1 to 10-15) | 43,866 | XX | | |
| (10-16 to 10-31) | 41,778 | XX | | |
| (11-1 to 11-15) | 44,114 | XX | | |
| (11-16 to 11-30) | 44,114 | XX | | |
| (12-1 to 12-31) | 42,367 | XX | | |
| рН | 6.0 to 9 | 9.0 standard units at a | ll times | |

XX-Monitor and report on monthly DMRs.

* Refer to Special Conditions A, B and H in Part C.

The EPA waiver is not in effect.

III. WQM Industrial Waste and Sewerage Applications under The Clean Streams Law (35 P.S. §§ 691.1-691.1001)

Southeast Region: Water Management Program Manager, Lee Park, Suite 6010, 555 North Lane, Conshohocken, PA 19428.

WQM Permit No. 1503206, Industrial, **Sunoco, Inc (R & M)**, 20/10 Penn Center, 1801 Market Street, Philadelphia, PA 19103. This proposed facility is in New London Township, **Chester County**.

Description of Proposed Action/Activity: Construction and operation of a groundwater remediation system.

Northeast Region: Water Management Program Manager, 2 Public Square, Wilkes-Barre, PA 18711-0790.

WQM Permit No. 4803406, PPL Martins Creek, LLC, GENPL6, Two North Ninth Street, Allentown, PA 18101-1179. This proposed facility is in Lower Mount Bethel Township, **Northampton County**.

Description of Proposed Action/Activity: This project is for the installation of an additional surge tank to handle high flow periods.

Southcentral Region: Water Management Program Manager, 909 Elmerton Avenue, Harrisburg, PA 17110, (717) 705-4707.

WQM Permit No. 6703410, Sewerage, **Wrightsville Borough Municipal Authority**, P. O. Box 187, Wrightsville, PA 17368. This proposed facility is in Lower Windsor Township, Wrightsville Borough, Hellam Township, **York County**.

Description of Proposed Action/Activity: Construction of The Hill at Lauxmont and The Wrightsville Borough Sewer Extension.

WQM Permit No. 3103403, Sewerage, **Cromwell Township**, P. O. Box 340, Orbisonia, PA 17243. This proposed facility is in Cromwell Township, **Huntingdon County**.

Description of Proposed Action/Activity: Construction/operation of the Cromwell Township Wastewater Treatment Plant and Collection System.

WQM Permit No. 0603412, Sewerage, **Caernarvon Township Municipal Sewer Authority**, P. O. Box 291, Morgantown, PA 19543. This proposed facility is in Caernarvon Township, **Berks County**.

Description of Proposed Action/Activity: Construction of a new sequencing batch reactor system; and a new screening building, a filter room and a medium pressure UV disinfection system. After project completion, the proposed plant will be designed for 0.7 MGD.

WQM Permit No. 2103408, Sewerage, **Hampden Township Sewer Authority**, 230 South Sporting Hill Road, Mechanicsburg, PA 17055. This proposed facility is in Hampden Township, **Cumberland County**.

Description of Proposed Action/Activity: Replacement of pumping station no. 8.

Northcentral Region: Water Management Program Manager, 208 West Third Street, Williamsport, PA 17701.

WQM Permit No. 1903404, Sewage 4952, **Mifflin Township**, P. O. Box 170, Mifflinville, PA 18631. This proposed facility is in Mifflin Township, **Columbia County**.

Description of Proposed Action/Activity: Mifflin Township proposes to construct and operate a new sewage collection system that will connect to the Berwick sewerage for conveyance and treatment.

WQM Permit No. 1403406, Sewage 4952, **Penn Township**, P. O. Box 125, Coburn, PA 16832-0125. This proposed facility is in Penn Township, **Centre County**.

Description of Proposed Action/Activity: The applicant proposes to construct and operate a new sewerage system. The system will be a gravity sewers and package extended air sewage plant serving Coburn.

WQM Permit No. 5503402, Sewerage, SIC 4952, **Eastern Snyder County Regional Authority**, P. O. Box 330, Selinsgrove, PA 17870. These proposed facilities will be in Penn Township, **Snyder County**.

Description of Proposed Action/Activity: ESCRA seeks a WQM permit to authorize the construction and operation of the modification of the activated sludge process into a vertical loop reactor system to achieve settleability control and nitrogen removal. Additional systems replaced during this upgrade include: primary and secondary clarifier mechanisms, chlorination system, secondary digester mixing and new digester heating. Discharge is to the Susquehanna River (WWF).

WQM Permit No. 1803401, Sewerage, SIC 4952, **United Lutheran Church**, P. O. Box 772, First and Church Streets, Lock Haven, PA 17745. This proposed facility will be in Bald Eagle Township, **Clinton County**.

Description of Proposed Action/Activity: The applicant seeks a WQM permit to construct and operate a 500-gallon per day small flow treatment facility to serve a single residence and replace a malfunctioning on-lot system. Discharge will be to Sugar Run (CWF).

Southwest Region: Water Management Program Manager, 400 Waterfront Drive, Pittsburgh, PA 15222-4745.

WQM Permit No. 5603406, Sewerage, **Roy and Eleanor Cellich**, 2484 Country Line Road, Champion, PA 15688. This proposed facility is in Middlecreek Township, **Somerset County**.

Description of Proposed Action/Activity: Application for the construction and operation of a single residence sewerage treatment plant to serve the Cellich residence.

WQM Permit No. 6503408, Sewerage, **Carl E. Nicolaus III**, 180 Pollack Run Road, Belle Vernon, PA 15012-3102. This proposed facility is in Rostraver Township, **Westmoreland County**.

Description of Proposed Action/Activity: Application for the construction and operation of a sewerage treatment plant to serve Salem Ridge Village.

Northwest Region: Water Management Program Manager, 230 Chestnut Street, Meadville, PA 16335-3481.

WQM Permit No. 1003417, Sewerage, **Butler Area Sewer Authority**, 100 Litman Road, Butler, PA 16001. This proposed facility is in Butler Township, **Butler County**.

Description of Proposed Action/Activity: This project is for the construction and operation of a pressure sewer system to serve Afton Development, an 11-lot subdivision, which will discharge to the Butler Area Sewage Treatment Plant.

WQM Permit No. 22403404, Sewerage, Johnsonburg Municipal Authority, 520A Market Street, Johnsonburg, PA 15845-1240. This proposed facility is in Borough of Johnsonburg, Elk County.

Description of Proposed Action/Activity: This project is to replace existing pneumatic ejector station equipment with a new submersible pumping system.

IV. NPDES Applications for Stormwater Discharges from MS4

V. Applications for NPDES Waiver Stormwater Discharges from MS4

Northeast Region: Water Management Program Manager, 2 Public Square, Wilkes-Barre, PA 18711-0790.

| Applicant Name and Address | County | Municipality | Receiving Water/Use |
|----------------------------|---------|-------------------|---------------------|
| Courtdale Borough | Luzerne | Courtdale Borough | Toby Creek |
| Box 197 | | | |
| Courtdale, PA 18704 | | | |

Southwest Region: Water Management Program Manager, 400 Waterfront Drive, Pittsburgh, PA 15222-4745.

| NPDES Permit No. | <i>Applicant Name and Address</i> | County | Municipality | Department Protocol (Y/N) |
|---------------------|--|--------------|------------------------------|------------------------------|
| PAG136333 | Ligonier Township One Municipal Park Drive Ligonier, PA 15658 | Westmoreland | Ligonier Township | Y |
| PAG136335 | Patterson Heights Borough 510 8th Avenue Beaver Falls, PA 15010 | Beaver | Patterson Heights Borough | Y |
| PAG136336 | Glenfield Borough 105 River Road Sewickley, PA 15143 | Allegheny | Glenfield Borough | Y |

| NPDES Permit No. | Applicant Name and Address | County | Municipality | Department Protocol (Y/N) |
|---------------------|--|----------|----------------------|------------------------------|
| PAG136352 | Paint Township R 400 Hayes Street Windber, PA 15963 | Somerset | Paint Township | Y |
| PAI136117 | West Taylor Township 712 Cooper Avenue Johnstown, PA 15906 | Cambria | West Taylor Township | Y |

VI. NPDES Individual Permit Applications for Discharges of Stormwater Associated with Construction Activities

| Northeast Reg | ion: Water Management Program I | Manager, 2 Public Square, V | Vilkes-Barre, PA 18711-0790. | |
|----------------------------|---|-----------------------------|------------------------------|------------------------------|
| Carbon Count | y Conservation District: 5664 Inter | rchange Road, Lehighton, PA | 18235-5114, (610) 377-4894 | • |
| NPDES Permit No. | Applicant Name and Address | County | Municipality | Receiving Water/Use |
| PAI021303004 | Department of General Services Bureau of Engineering and Architecture 18th and Herr Street Harrisburg, PA 17120 | Carbon | Kidder Township | Hickory Run HQ-CWF |
| Monroe Count | y Conservation District: 8050 Run | ning Valley Road, Stroudsbu | urg, PA 18360, (570) 629-306 | 0. |
| NPDES Permit No. | Applicant Name and Address | County | Municipality | Receiving Water/Use |
| PAI024503019 | LTS Development, Inc. P. O. Box 160 Shawnee-on-Delaware, PA 18356 | Monroe | Jackson Township | Pocono Creek HQ-CWF |
| Northampton 746-1971. | County Conservation District: Gr | eystone Building, Gracedale | Complex, Nazareth, PA 18 | 064-9211, (610) |
| NPDES Permit No. | Applicant Name and Address | County | Municipality | Receiving Water/Use |
| PAS10U106R | Thomas Stitt, Manager Lambert Estates, LLC P. O. Box 483 101 S. 3rd St., 2nd Fl. Easton, PA 18042 | Northampton | Forks Township | Bushkill Creek HQ-CWF |
| PAI024803038 | Andrew Roth Lafayette College 118 Markle Hall Easton, PA 18042 | Northampton | City of Easton | Bushkill Creek HQ-CWF |
| Northwest Reg 332-6860. | gion: Oil and Gas Management Pi | rogram Manager, 230 Chestr | nut Street, Meadville, PA 16 | 335-3481, (814) |
| NPDES Permit No. | Applicant Name and Address | County | Municipality | Receiving Water/Use |
| PAI084203004 | Otter Exploration, Inc. 104 College Street Undern OU 44226 | McKean | Lafayette Township | Lewis Run and Miam Rum |

VII. List of NOIs for NPDES and/or Other General Permit Types

| PAG-12 | CAFOs |
|--------|--------------|
| DAC 12 | Stormwaton F |

PAG-13 Stormwater Discharges from MS4

Hudson, ÖH 44236

CAFO Notices of Intent Received

Southcentral Region: Water Management Program Manager, 909 Elmerton Avenue, Harrisburg, PA 17110, (717) 705-4707.

Run HQ-CWF

PAG123581, CAFO, **Elvin Nolt**, 10 Setherb Road, Richland, PA 17087. This proposed facility is in Millcreek Township, **Lebanon County**.

Description of Size and Scope of Proposed Operation/Activity: The Nolt Farm CAFO is an existing swine, dairy and pullet operation with a total of 752.68 AEUs. The operation includes 4,300 swine, 145 beef and 44,000 pullets with an estimated total annual manure production of 12,372 tons. This application is for a proposed expansion of the swine operation. The expansion plans are to construct two swine finishing floors with each barn holding approximately 2,300 hogs. The manure will be handled as a liquid and stored in two 225-foot by 81-foot by 8-foot deep reinforced concrete underhouse storages. Each manure storage has a capacity of 840,700 gallons. The barn will have slotted floors for the transfer of manure to the storage facility. An existing manure storage structure and one of the existing swine barns will be removed to accommodate the proposed barns.

The receiving stream, Tulpehocken Creek, is in watershed 3-C and classified for TSF.

The proposed effluent limits for the operation/activity include: Except for the chronic or catastrophic rainfall events defined as over the 25-year/24-hour rain storms, the CAFO general permit is a nondischarge NPDES permit. Where applicable, compliance with 40 CFR Federal effluent limitation guidelines is required. The general permit requires no other numeric effluent limitations and compliance with the Pennsylvania Nutrient Management Act and The Clean Streams Law constitutes compliance with the State narrative water quality standards.

MS4 Notices of Intent Received

Southwest Region: Water Management Program Manager, 400 Waterfront Drive, Pittsburgh, PA 15222-4745.

| NPDES Permit No. | Applicant Name and Address | County | Municipality | Department Protocol (Y/N) |
|---------------------|---|-----------|-----------------|---------------------------------|
| PAG136348 | Aleppo Township 100 North Drive Sewickley, PA 15143 | Allegheny | Aleppo Township | Y |
| PAG136352 | Paint Township R 400 Hayes Street Windber, PA 15963 | Somerset | Paint Township | Y |

PUBLIC WATER SUPPLY (PWS) PERMIT

Under the Pennsylvania Safe Drinking Water Act, the following parties have applied for a PWS permit to construct or substantially modify a public water system.

Persons wishing to comment on a permit application are invited to submit a statement to the office listed before the application within 30 days of this public notice. Comments received within the 30-day comment period will be considered in the formulation of the final determinations regarding the application. Comments should include the name, address and telephone number of the writer and a concise statement to inform the Department of Environmental Protection (Department) of the exact basis of a comment and the relevant facts upon which it is based. A public hearing may be held after consideration of comments received during the 30-day public comment period.

Following the comment period, the Department will make a final determination regarding the proposed permit. Notice of this final determination will be published in the *Pennsylvania Bulletin* at which time this determination may be appealed to the Environmental Hearing Board.

The permit application and any related documents are on file at the office listed before the application and are available for public review. Arrangements for inspection and copying information should be made with the office listed before the application.

Persons with a disability who require an auxiliary aid, service or other accommodations to participate during the 30-day public comment period should contact the office listed before the application. TDD users may contact the Department through the Pennsylvania AT&T Relay Service at (800) 654-5984.

SAFE DRINKING WATER

Applications Received under the Pennsylvania Safe Drinking Water Act (35 P. S. §§ 721.1—721.17)

Northwest Region: Water Supply Management Program Manager, 230 Chestnut Street, Meadville, PA 16335-3481.

| Permit No. 2703503, | Public | Water | Supply. |
|---------------------|--------|-------|---------|
|---------------------|--------|-------|---------|

| , | 11 5 | | |
|------------------------------|---|--|--|
| Applicant | Forest Area School District | | |
| Township or Borough | Hickory Township, Forest County | | |
| Responsible Official | Duane Vicini, Superintendent | | |
| Type of Facility | NTNC Water Supply | | |
| Consulting Engineer | Pascoe Engineering Consultants 222 N. Beaver St. New Castle, PA 16101 | | |
| Application Received Date | November 20, 2003 | | |
| Description of Action | Exiting facility is a junior/senior high school and a proposed addition would add the elementary school classrooms. All would utilize the existing well. New reverse osmosis filtration and softening equipment is to be installed to serve the West Forest Elementary/Secondary School. | | |
| Permit No. 4303504, | Public Water Supply. | | |
| Applicant | Greenville Municipal Water Authority | | |
| Township or Borough | Greenville Borough, Mercer County | | |
| Responsible Official | Wm. Brady, Superintendent | | |

| Type of Facility Consulting Engineer | PWS Eric Buzza, Project Manager Gannett Fleming Inc. Foster Plaza III, Suite 200 601 Holiday Drive Pittsburgh, PA 15220 |
|---|--|
| Application Received Date | December 1, 2003 |
| Description of Action | Construction of an ammonia storage and feed system and the potassium permanganate storage and feed system at the existing water treatment plant. |

MINOR AMENDMENT

Applications Received under the Pennsylvania Safe Drinking Water Act

Southwest Region: Water Supply Management Program Manager, 400 Waterfront Drive, Pittsburgh, PA 15222-4745.

| Application No. 465W009-AZ, Minor Amendment. | | | |
|--|---|--|--|
| Applicant | Ohiopyle Borough P. O. Box 83 Ohiopyle, PA 15470 | | |
| Township or Borough | Ohiopyle Borough | | |
| Responsible Official | Leo Smith, Borough Council President Ohiopyle Borough P. O. Box 83 Ohiopyle, PA 15470 | | |
| Type of Facility | Water Treatment Plant | | |
| Consulting Engineer | Widmer Engineering, Inc. 225 West Crawford Avenue Connellsville, PA 15425 | | |
| Application Received Date | November 19, 2003 | | |
| Description of Action | Installation of transmission line that will run from the Borough's water treatment plant to its existing water storage tank. | | |
| Application No. 269 | 1502-C3, Minor Amendment. | | |
| Applicant | Municipal Authority of Westmoreland County Indian Creek WTP 801 Riverside Drive Connellsville, PA 15425 | | |
| Township or Borough | Connellsville | | |
| Responsible Official | Erwin Elma Municipal Authority of Westmoreland County Indian Creek WTP 801 Riverside Drive Connellsville, PA 15425 | | |
| Type of Facility | Water treatment plant | | |
| Application Received Date | December 4, 2003 | | |
| Description of Action | Change in designated water quality parameters for corrosion control | | |

control.

LAND RECYCLING AND ENVIRONMENTAL REMEDIATION

UNDER ACT 2, 1995

PREAMBLE 1

Acknowledgment of Notices of Intent to Remediate Submitted under the Land Recycling and Environmental Remediation Standards Act (35 P.S. §§ 6026.101-6026.908).

Sections 302-305 of the Land Recycling and Environmental Remediation Standards Act (act) require the Department of Environmental Protection (Department) to publish in the *Pennsylvania Bulletin* an acknowledgment noting receipt of Notices of Intent to Remediate. An acknowledgment of the receipt of a Notice of Intent to Remediate is used to identify a site where a person proposes to, or has been required to, respond to a release of a regulated substance at a site. Persons intending to use the Background Standard, Statewide Health Standard, the Site-Specific Standard or who intend to remediate a site as a special industrial area must file a Notice of Intent to Remediate with the Department. A Notice of Intent to Remediate filed with the Department provides a brief description of the location of the site, a list of known or suspected contaminants at the site, the proposed remediation measures for the site and a description of the intended future use of the site. A person who demonstrates attainment of one, a combination of the cleanup standards or who receives approval of a special industrial area remediation identified under the act will be relieved of further liability for the remediation of the site for any contamination identified in reports submitted to and approved by the Department. Furthermore, the person shall not be subject to citizen suits or other contribution actions brought by responsible persons not participating in the remediation.

Under sections 304(n)(1)(ii) and 305(c)(2) of the act, there is a 30-day public and municipal comment period for sites proposed for remediation using a Site-Specific Standard, in whole or in part, and for sites remediated as a special industrial area. This period begins when a summary of the Notice of Intent to Remediate is published in a newspaper of general circulation in the area of the site. For the sites identified, proposed for remediation to a Site-Specific Standard or as a special industrial area, the municipality, within which the site is located, may request to be involved in the development of the remediation and reuse plans for the site if the request is made within 30 days of the date specified. During this comment period, the municipality may request that the person identified, as the remediator of the site, develop and implement a public involvement plan. Requests to be involved and comments should be directed to the remediator of the site.

For further information concerning the content of a Notice of Intent to Remediate, contact the environmental cleanup program manager in the Department regional office after which the notice appears. If information concerning this acknowledgment is required in an alternative form, contact the community relations coordinator at the appropriate regional office. TDD users may telephone the Department through the AT&T Relay Service at (800) 654-5984.

The Department has received the following Notices of Intent to Remediate:

Southeast Region: Environmental Cleanup Program Manager, Lee Park, Suite 6010, 555 North Lane, Conshohocken, PA 19428.

Former Atlantic Station (DUNS No. 0363-2759), Doylestown Borough, **Bucks County**. Marco Droese, Mulry & Creswell Environmental Inc., 1691 Horseshoe Pike, Glenmoore, PA 19343, on behalf of Sunoco, Inc., Michael Babicki, (R & M), 1801 Market St., Ten Penn Center, 20th Fl., Philadelphia, PA 19103, has submitted a Notice of Intent to Remediate soil and groundwater contaminated with chlorinated solvents, MTBE and unleaded gasoline. The applicant proposes to remediate the site to meet Statewide Health and Site-Specific Standards. A summary of the Notice of Intent to Remediate was reported to have been published in *Doylestown Intelligencer* on November 21, 2003.

Brown Residence, Tredyffrin Township, **Chester County**. Richard Sacks, P. G., ST Environmental Professionals, Inc., 1514 Harmon Rd., Harleysville, PA 19438, on behalf of Joy Brown, 140 Steeplechase Rd., Devon, PA 19333, has submitted a Notice of Intent to Remediate soil contaminated with fuel oil no. 2. The applicant proposes to remediate the site to meet Statewide Health Standards. A summary of the Notice of Intent to Remediate was reported to have been published in *Suburban Wayne Times* on November 26, 2003.

North Keim Street Property, Lower Pottsgrove Township, **Montgomery County**. Justin R. Lauterbach, RT Environmental Services, Inc., 215 W. Church Rd., King of Prussia, PA 19406, on behalf of Sukonik Building Co., Susan Viscuso, 1250 Germantown Pike, Suite 100, Plymouth Meeting, PA 19462, has submitted a Notice of Intent to Remediate soil contaminated with inorganics. The applicant proposes to remediate the site to meet Statewide Health Standards. A summary of the Notice of Intent to Remediate was reported to have been published in *Pottstown Mercury* on December 3, 2003.

Former Yarway Corporation, Whitpain Township, **Montgomery County**. Richard D. Trimpi, Trimpi Associates, Inc., 1635 Old Plains Rd., Pennsburg, PA 18073, on behalf of Christine Hirschbuhl, BET Investments, 2600 Philmont Ave., Suite 212, Huntingdon Valley, PA, has submitted a Notice of Intent to Remediate soil and groundwater contaminated with chlorinated solvents, other organics and inorganics. The applicant proposes to remediate the site to meet Statewide Health Standards. A summary of the Notice of Intent to Remediate was reported to have been published in *Norristown Times Herald* on December 10, 2003.

Simpson Mid-Town, City of Philadelphia, **Philadelphia County**. Richard A. Pellissier, Accredited Environmental Technologies, Inc., 28 N. Pennell Rd., Media, PA 19063, on behalf of Simpson Mid-Town, Rev. David Powell, 150 Monument Rd., Suite 405, Bala Cynwyd, PA 19004, has submitted a revised Notice of Intent to Remediate soil contaminated with lead. The applicant proposes to remediate the site to meet Site-Specific Standards. A summary of the Notice of Intent to Remediate was reported to have been published in *Philadelphia Daily News* on September 29, 2003.

Northeast Regional Field Office: Joseph A. Brogna, Environmental Cleanup Program Manager, 2 Public Square, Wilkes-Barre, PA 18711-0790, (570) 826-2511.

Former Penn Fuel Gas Manufactured Gas Plant— Pen Argyl Site, Plainfield Township and Pen Argyl Borough, Northampton County. Glen P. Amey, Senior Environmental Professional, PPL Gas Utilities, Two North Ninth Street, Allentown, PA 18101 has submitted a Notice of Intent to Remediate concerning the remediation of soils and groundwater found or suspected to have been contaminated with inorganics, polycyclic aromatic hydrocarbons and other organic compounds related to historic manufactured gas plant operations. The applicant proposes to meet a combination of both the Statewide Health and Site-Specific Standards. A summary of the Notice of Intent to Remediate was reported to have been published in the *Easton Express-Times* on November 13, 2003.

ConAgra Foods (a/k/a Saputo Cheese, 1002 MacArthur Road), Whitehall Township, **Lehigh County**. Marjory Rinaldo-Lee, P. G., President, GeoLogic NY Inc., P. O. Box 5080, Cortland, NY 13045, has submitted a Notice of Intent to Remediate (on behalf of ConAgra Foods, 2001 Butterfield Road, Downers Grove, IL 60515) concerning the remediation of soils and groundwater found or suspected to have been contaminated with no. 2, 4 and 6 fuel oil constituents. The applicant proposes to meet the Nonresidential Statewide Health Standard. A summary of the Notice of Intent to Remediate was reported to have been published in *The Morning Call* on November 12, 2003.

INFECTIOUS AND CHEMOTHERAPEUTIC WASTE TRANSPORTER LICENSES

Applications received or withdrawn under the Solid Waste Management Act (35 P. S. §§ 6018.101—6018.1003), the act of July 13, 1988 (P. L. 525, No. 93) (35 P. S. §§ 6019.1—6019.6) and regulations to transport infectious and chemotherapeutic waste.

Central Office: Bureau of Land Recycling and Waste Management, Division of Hazardous Waste Management, P. O. Box 8471, Harrisburg, PA 17105-8471.

Renewal Applications Received

Geisinger System Services, 100 North Academy Avenue, Danville, PA 17822. License No. PA-HC 0141. Received on November 4, 2003.

Genesis Environmental, Ltd., 380 Locust Street, McKeesport, PA 15132. License No. PA-HC 0203. Received on November 4, 2003.

JPS Equipment Company, P. O. Box 788, Edgemont, PA 19028. License No. PA-HC 0142. Received on October 21, 2003.

Sanford Motors, Inc., 1307 South Pennsylvania Avenue, Morrisville, PA 19067-1275. License No. PA-HC 0122. Received on October 10, 2003.

University of Pittsburgh, 2700 O'Hara Street, B-50 Benedum Hall, Pittsburgh, PA 15261. License No. PA-HC 0183. Received on November 11, 2003.

AIR QUALITY

PLAN APPROVAL AND OPERATING PERMIT APPLICATIONS

NEW SOURCES AND MODIFICATIONS

The Department of Environmental Protection (Department) has developed an "integrated" plan approval, State Operating Permit and Title V Operating Permit program. This integrated approach is designed to make the permitting process more efficient for the Department, the regulated community and the public. This approach allows the owner or operator of a facility to complete and submit all the permitting documents relevant to its application one

PENNSYLVANIA BULLETIN, VOL. 33, NO. 51, DECEMBER 20, 2003

time, affords an opportunity for public input and provides for sequential issuance of the necessary permits.

The Department has received applications for plan approvals and/or operating permits from the following facilities.

Copies of the applications, subsequently prepared draft permits, review summaries and other support materials are available for review in the regional office identified in this notice. Persons interested in reviewing the application files should contact the appropriate regional office to schedule an appointment.

Persons wishing to receive a copy of a proposed plan approval or operating permit must indicate their interest to the Department regional office within 30 days of the date of this notice and must file protests or comments on a proposed plan approval or operating permit within 30 days of the Department providing a copy of the proposed document to that person or within 30 days of its publication in the Pennsylvania Bulletin, whichever comes first. Interested persons may also request that a hearing be held concerning the proposed plan approval and operating permit. Comments or protests filed with the Department regional offices must include a concise statement of the objections to the issuance of the Plan approval or operating permit and relevant facts which serve as the basis for the objections. If the Department schedules a hearing, a notice will be published in the Pennsylvania Bulletin at least 30 days prior the date of the hearing.

Persons with a disability who wish to comment and require an auxiliary aid, service or other accommodation to participate should contact the regional office identified before the application. TDD users may contact the Department through the Pennsylvania AT&T Relay Service at (800) 654-5984.

Final plan approvals and operating permits will contain terms and conditions to ensure that the source is constructed and operating in compliance with applicable requirements in 25 Pa. Code Chapters 121—143, the Federal Clean Air Act (act) and regulations adopted under the act.

PLAN APPROVALS

Plan Approval Applications Received under the Air Pollution Control Act (35 P. S. §§ 4001-4015) and 25 Pa. Code Chapter 127, Subchapter B that may have special public interest. These applications are in review and no decision on disposition has been reached.

Northeast Region: Air Quality Program, 2 Public Square, Wilkes-Barre, PA 18711-0790; Mark Wejkszner, New Source Review Chief, (570) 826-2531.

35-399-041: Cinram Manufacturing, Inc. (1400 East Lackawanna Avenue, Olyphant, PA 18447) for construction of printing/screen cleaning stations for compact disc manufacturing at their facility in Olyphant Borough, **Lackawanna County**.

Southcentral Region: Air Quality Program, 909 Elmerton Avenue, Harrisburg, PA 17110; Ronald Davis, New Source Review Chief, (717) 705-4702.

21-03055A: Fry Communications, Inc. (309 Hempt Road, Mechanicsburg, PA 17055) for installation of an eight-unit double-web heatset web offset printing press controlled by an Ecotherm oxidizer system at their build-ing 4 facility in Silver Spring Township, **Cumberland County**.

22-05039A: Dura-Bond Pipe, LLC (2716 South Front Street, Steelton, PA 17113) to restart their existing pipe coating facility and expand the facility to include the former Bethlehem Steel pipe fabricating operation and a new steel shapes fabrication operation in Steelton Borough, **Dauphin County**.

28-05030A: Industrial Power Generating Corp. (2250 Dabney Road, Richmond, VA 17011) for expansion of their existing electric generating facility from 12 to 16 megawatts, via the addition of two engine groups of six engines each in Peters Township, Franklin County.

34-05005A: Valley Proteins, Inc. (402 Cleck Road, Mifflintown, PA 17059) to expand their existing facility to include a rendering operation, including odor control equipment, in Fermanagh Township, **Juniata County**.

36-03135B: Shared Mail Acquisitions, LLC (72 Industrial Circle, Lancaster, PA 17540) for construction of a new heatset press at their KAR Printing—East Division facility in Upper Leacock Township, **Lancaster County**.

Northcentral Region: Air Quality Program, 208 West Third Street, Williamsport, PA 17701; David Aldenderfer, Program Manager, (570) 327-3637.

18-301-009: Moriarty-Dutcavich Funeral Home (112 East Church Street, Lock Haven, PA 17745) for construction of a crematory incinerator in the City of Lock Haven, **Clinton County**.

Southwest Region: Air Quality Program, 400 Waterfront Drive, Pittsburgh, PA 15222-4745; William Charlton, New Source Review Chief, (412) 442-4174.

32-00330A: AMFIRE Mining Co., LLC (One Energy Place, Suite 5100, Latrobe, PA 15650) for installation of coal processing to increase production at Ondo Extension Mine in Brush Valley Township, **Indiana County**.

11-00508A: Johnstown Crematory (146 Chandler Avenue, Johnstown, PA 15906) for installation and operation of crematory in Lower Yoder Township, **Cambria County**.

65-00792A: AMI Doduco–Westmoreland, Inc. (1003 Corporate Lane, Export, PA 15632) for installation of baghouse at their facility in Murrysville Borough, **Westmoreland County**.

Intent to Issue Plan Approvals and Intent to Issue or Amend Operating Permits under the Air Pollution Control Act and 25 Pa. Code Chapter 127, Subchapter B. These actions may include the administrative amendments of an associated operating permit.

Southeast Region: Air Quality Program, Lee Park, Suite 6010, 555 North Lane, Conshohocken, PA 19428; Edward Brown, Facilities Permitting Chief, (610) 832-6242.

46-0237: Numonics Corp. (101 Commerce Drive, Montgomeryville, PA 18936) for installation of a surface coating process, which consists of dry-filter spray booth with airless spraying system to apply self propelled contact adhesive on PC-board surface of tablet assemblies. The process is at a State-only facility in Montgomery Township, **Montgomery County**. The VOC and methylene chloride (HAP) emissions from this process are limited to 6.21 tons per year and 8.9 tons per year respectively. The Plan Approval and Operating Permit will contain additional recordkeeping and operating restrictions designed to keep the facility operating within all applicable air quality requirements.

PENNSYLVANIA BULLETIN, VOL. 33, NO. 51, DECEMBER 20, 2003

46-0222: Bostik Findley, Inc. (1740 County Line Road, Huntingdon Valley, PA 19006) for expansion of an adhesive and sealant manufacturing process at their facility in Upper Moreland Township, **Montgomery County**. This facility is a non-Title V facility. The pollutants of concern from the adhesive and sealant manufacturing process are VOCs, PM and HAPs. There are no controls for VOCs and HAPs. However, emissions of PM will be controlled by one of three dust collectors. VOC emissions will be less than 17 tpy. HAP emissions will be less than 11 tpy. PM emissions will be less than 1 tpy. The Plan Approval will contain recordkeeping and operating restrictions designed to keep the facility operating within the allowable emissions and all applicable air quality requirements.

09-0117A: Heucotech, LTD (99 Newbold Road, Fairless Hills, PA 19030) for the expansion and modification of the pigment mixing operations in Falls Township, **Bucks County**. This expansion and modification of the pigment mixing operations may result in the emissions of 1.1 tons per year of PM10, 3.34 tons per year of ammonia and 0.02 ton per year of VOCs. The Plan Approval and Operating Permit will contain additional recordkeeping and operating restrictions designed to keep the facility operating within all applicable air quality requirements.

Southcentral Region: Air Quality Program, 909 Elmerton Avenue, Harrisburg, PA 17110; Yasmin Neidlinger, Facilities Permitting Chief, (717) 705-4702.

06-05037: McConway and Torley Corp. (230 Railroad Street, Kutztown, PA 19530) for modification of their steel foundry permit in Kutztown Borough, **Berks County**. This foundry is a non-Title V (State-only) facility. This permit modification will not result in any emission changes. The facility has emission caps to limit the emissions to below 100 tons per year of CO, NOx, SOx and PM10, 50 tons per year of VOCs, 10 tons per year of HAPs and 25 tons per year HAPs. The plan approval shall contain testing, monitoring, recordkeeping and reporting requirements, emission restrictions and work practice standards designed to keep the facility operating within all applicable air quality requirements.

Northcentral Region: Air Quality Program, 208 West Third Street, Williamsport, PA 17701; David Aldenderfer, Program Manager, (570) 327-3637.

17-303-003B: Glenn O. Hawbaker, Inc. (711 East College Avenue, Bellefonte, PA 16823) for construction of a recycled asphalt pavement (RAP) crusher and two associated screens, three associated conveyors, one associated feeder and one associated bin, the construction of a 2,000-gallon oil storage tank and a 25,000-gallon oil storage tank and the modification of a drum mix asphalt concrete plant in Sandy Township, Clearfield County. The modification is the proposed use of virgin no. 5 fuel oil, virgin no. 6 fuel oil and reprocessed/recycled oil as fuel in the asphalt concrete plant's drum burner in addition to the gas (natural or LP) and virgin no. 2 fuel oil which the plant is currently allowed to burn.

Fugitive particulate matter emissions from the plant's RAP crushing system are projected by the applicant to be no greater than 10.51 tons in any 12 consecutive month period but are actually expected by the Department to be much less than this. The VOC emissions from the two oil storage tanks are expected to be negligible. The asphalt concrete plant will emit no more than 16.5 pounds of NOx, 39.0 pounds of CO, 43.95 pounds of SOx and 21.6 pounds of VOCs when firing no. 5 fuel oil, no. 6 fuel oil or reprocessed/recycled oil nor will the fabric collector used

for the control of PM emissions from the plant emit more than .04 grain of particulate matter per dry standard cubic foot of collector exhaust. The total combined HAP emissions from the asphalt plant are not expected to exceed 6.75 tons in any 12 consecutive month period and the formaldehyde and toluene emissions are not expected to exceed 2.09 and 1.96 tons, respectively, in the same period.

Following the completion of the proposed construction and modification, the entire facility will not emit more than 37.84 tons of NOx, 88.35 tons of CO, 99.59 tons of SOx, 29.84 tons of VOCs and 56.85 tons of PM, respectively, in any 12 consecutive month period.

The Department has determined that the proposed construction and modification will comply with all applicable regulatory requirements pertaining to air contamination sources and the emission of air contaminants including the best available technology requirements of 25 Pa. Code §§ 127.1 and 127.12. The Department consequently intends to issue a plan approval.

The following is a summary of the conditions the Department plans to place to place in the plan approval to be issued to ensure compliance with all applicable regulatory requirements:

1. The asphalt plant shall only be fired on gas (natural or LP), virgin no. 2 fuel oil, virgin no. 5 fuel oil, virgin no. 6 fuel oil or reprocessed/recycled oil.

2. The sulfur content of the virgin no. 5 fuel oil, virgin no. 6 fuel oil and reprocessed/recycled oil shall not exceed .5% (by weight).

3. The reprocessed/recycled oil used as fuel in the asphalt plant shall not contain contaminants equal to or in excess of the following limitations:

| Contaminant | Limitation |
|---------------------------|--------------------------|
| Arsenic | 5 parts per million |
| Cadmium | 2 parts per million |
| Chromium | 10 parts per million |
| Lead | 100 parts per million |
| Total halides | 1,000 parts per million |
| Polychlorinated biphenyls | None detected (detection |
| (PČBs) | limit no higher than two |
| | parts per million) |

Additionally, the flashpoint of the reprocessed/recycled oil shall not be less than 140°F.

4. The permittee shall not accept for use in the asphalt plant any shipment of reprocessed/recycled oil for which the arsenic, cadmium, chromium, lead, total halide and PCB content and/or flashpoint are unknown, or which fails to meet any established limitation for any of these, nor shall the permittee accept for use any shipment of any oil to be used as fuel for which the sulfur content is unknown, or which fails to meet the limitation established herein for sulfur content. Additionally, the permittee shall not accept any shipment of virgin no. 5 or virgin no. 6 fuel oil to which reprocessed/recycled oil has been added unless the shipment is treated as reprocessed/ recycled oil with respect to all applicable conditions of this plan approval nor shall the permittee accept any shipment of virgin no. 5 or virgin no. 6 fuel oil to which waste oil or other waste materials have been added nor shall the permittee add any waste oil or other waste materials to any fuel storage tank.

5. A sample of each load of reprocessed/recycled oil delivered to the asphalt plant shall be taken at the time of delivery to the plant using a sampling technique

capable of achieving a representative composite sample of the entire load and shall be retained onsite for at least 2 years for random selection and analysis by the Department. The samples are to be sealed and identified as to the date of delivery, delivery invoice number, and the like.

6. A sample of each shipment of reprocessed/recycled oil delivered to the asphalt plant shall be taken at the time of delivery to the plant using a sampling technique capable of achieving a representative composite sample of the entire load and analyzed for total halide concentration using EPA Method 9077. The results of these analyses will not, however, be accepted by the Department as a demonstration of compliance with the limitation established herein for total halides should they differ from the results of analyses performed using EPA Method 9076. The permittee shall also perform a complete analysis for all contaminants and parameters for which limitations have been established herein using reference methods specified by the Department on at least 1 out of every 15 shipments of reprocessed/recycled oil received.

7. The following analytical methods are to be employed to determine compliance with the contaminant limitations and flashpoint limitations specified herein unless the Department specifies an alternate method:

| Contaminant/Property | Analytical Method |
|----------------------|-----------------------------|
| Arsenic | EPA 200.8 and/or EPA 200.7 |
| Cadmium | EPA 200.8 and/or EPA 200.7 |
| Chromium | EPA 200.8 and/or EPA 200.7 |
| Lead | EPA 200.8 and/or EPA 200.7 |
| Total halides | EPA 9076 |
| Sulfur | ASTM D 4294 |
| PCBs | EPA 3580 for extraction and |
| | EPA 608 for analysis |
| Flashpoint | ASTM D 93 |

8. The permittee shall submit an annual report to the Department listing the delivery date, quantity delivered, origin and delivery invoice number of each shipment of reprocessed/recycled oil delivered to the asphalt plant during the previous calendar year as well as identifying the arsenic, cadmium, chromium, lead, total halide, PCB and sulfur content and the flashpoint of each shipment. This report shall further identify the specific source of all analytical data provided and describe why this analytical data accurately represents the contaminant concentrations and flashpoint of the reprocessed/recycled oil delivered to the plant. This report shall be submitted by March 15 of each year.

9. The emission of particulate matter from the exhaust of the fabric collector controlling the emissions from the asphalt plant shall not exceed .04 grain per dry standard cubic foot of exhaust.

10. The NOx emissions from the asphalt plant shall not exceed .055 pound per ton of asphalt concrete produced when firing no. 5 fuel oil, no. 6 fuel oil or reprocessed/recycled oil.

11. The CO emissions from the asphalt plant shall not exceed .13 pound per ton of asphalt concrete produced when firing no. 5 fuel oil, no. 6 fuel oil or reprocessed/ recycled oil.

12. The SOx emissions from the asphalt plant shall not exceed .141 pound per ton of asphalt concrete produced when firing no. 5 fuel oil, .139 pound per ton of asphalt concrete produced when firing no. 6 fuel oil or .146 pound per ton of asphalt concrete produced when firing reprocessed/recycled oil.

13. The VOC emissions (expressed as methane) from the asphalt plant shall not exceed .032 pound per ton of

asphalt concrete produced when firing no. 5 fuel oil, no. 6 fuel oil or reprocessed/recycled oil.

14. The total combined HAP emissions from the asphalt plant shall not exceed 6.75 tons in any 12 consecutive month period, the formaldehyde emissions shall not exceed 2.09 tons in any 12 consecutive month period, the toluene emissions shall not exceed 1.96 tons in any 12 consecutive month period and the emission of any other individual HAP shall not exceed 1 ton in any 12 consecutive month period.

15. The quantity of asphalt concrete produced in the asphalt plant shall not exceed 1.35 million tons in any 12 consecutive month period.

16. The asphalt concrete plant shall not process RAP at a rate in excess of 25% of the total weight of all materials charged into the drum at any time.

17. The asphalt plant shall be stack tested to determine the NOx, CO and VOC emission rates when firing no. 5 fuel oil and processing virgin material, when firing no. 5 fuel oil and processing a combination of virgin material and RAP, when firing no. 6 fuel oil and processing virgin material, when firing no. 6 fuel oil and processing a combination of virgin material and RAP, when firing reprocessed/recycled oil and processing virgin material and when firing reprocessed/recycled oil and processing a combination of virgin material and RAP, when firing reprocessed/recycled oil and processing virgin material and when firing reprocessed/recycled oil and processing a combination of virgin material and RAP. The plant shall additionally be stack tested to determine its particulate matter emission rate while operating in one of the six operating scenarios. Should the required NOx, CO and VOC stack testing not be performed for any of the six operating scenarios identified herein, the asphalt plant will not be authorized to operate using that operating scenario.

18. The operation of the RAP crusher, screens and associated conveyors and feeder shall not result in the emission of any visible fugitive air contaminants (other then steam or water vapor).

19. No material other then virgin no. 2, no. 5 or no. 6 fuel oil and reprocessed/recycled oil shall be stored in the oil storage tanks. Additionally, no material having a vapor pressure equal to or greater than 10.5 kilopascals (1.5 psia) shall be stored in the tanks.

20. Following the completion of the construction and modification approved herein, the NOx, CO, SOx, VOC and PM emissions from the entire facility shall not exceed 37.84, 88.35, 99.59, 29.84 and 56.85 tons, respectively, in any 12 consecutive month period.

21. Comprehensive accurate records shall be maintained of the quantity of asphalt concrete produced each month as well as the amount of each type of fuel burned each month. All records shall be retained for at least 5 years and shall be made available to the Department upon request.

Southwest Region: Air Quality Program, 400 Waterfront Drive, Pittsburgh, PA 15222-4745; Mark Wayner, Facilities Permitting Chief, (412) 442-4174.

04-00033B: NOVA Chemicals, Inc. (400 Frankfort Road, Monaca, PA 15061) for the construction of new sources, the modification of existing sources and the installation of a catalytic oxidizer to increase production of ARCEL and PES in the D2 area of the Nova Chemicals Facility in Potter Township, **Beaver County**.

Notice is given, under 25 Pa. Code § 127.44(a)(4), that the Department intends to issue a Plan Approval for the expansion of the ARCEL production line and the installation of an associated catalytic oxidizer at the Beaver Valley site as described in the application to the Department, received on September 2, 2003. This is a Title V facility.

Copies of the application, the Department's analysis and other documents used in evaluation of the application are available for public inspection during normal business hours at the Department of Environmental Protection, 400 Waterfront Drive, Pittsburgh, PA 15222.

Special Conditions for Plan Approval PA-04-00033B

For the Department to assure compliance with all applicable standards, the Department proposes to place the following conditions on the Plan Approval:

1. Plan Approval PA-04-00033B is for the construction of new sources, the modification of existing sources and the installation of a catalytic oxidizer to increase production of ARCEL and PES in the D2 area of the Nova Chemicals Facility in Potter Township, Beaver County. These changes are being made in accordance with the application for Plan Approval and are listed in the following table (25 Pa. Code § 127.12b).

| Source | Status | Control Method |
|----------------------|---------------|----------------|
| | ARCEL Sources | |
| ARCEL Reactor R2201 | Existing | CATOX |
| ARCEL Reactor R2008 | New | CATOX |
| ARCEL Reactor R2209 | New | CATOX |
| ARCEL Reactor R2199 | New | CATOX |
| Centrifugal Dryer | Existing | None |
| Surge Bin Exhaust | Existing | None |
| ARČEL Airvey | Existing | CATOX |
| Package Bin Ěxhaust | Existing | CATOX |
| Package Vent Exhaust | Existing | CATOX |
| | PES Sources | |
| Monomer Mix Tank | Existing | Cooling |
| Additive Mix Tank | Existing | Cooling |
| Monomer Feed Tank | New | Vapor Balance |
| Additive Feed Tank | New | Cooling |
| Catalyst Feed Tank | New | Cooling |
| PES Řeactor R2202 | Existing | None |
| PES Reactor R2204 | Existing | None |
| PES Reactor R2203 | New | None |
| PES Reactor R2205 | New | None |
| PES Reactor R2206 | New | None |
| Wash Kettle 1 | Existing | None |
| Wash Kettle 2 | New | None |
| Dewatering Dryer | Existing | None |
| PES Airvey | Existing | None |
| | Misc. Sources | |
| EPS Production | Existing | None |
| Incidental Releases | C C | None |

2. The emissions from the D2 area of the facility shall be limited as follows: 55 tons of VOC in any consecutive 12-month period. Compliance with this condition shall be demonstrated through source testing as required in Condition No. 12 and the recordkeeping provisions in Condition No. 11 (25 Pa. Code § 127.12b).

3. Overall destruction efficiency of VOC (as propane) in the CATOX shall not be less than 98%. For inlet concentrations less than 1,000 ppmv VOC (as propane), the outlet concentration may not exceed 20 ppmv (as propane) (25 Pa. Code § 127.12b).

4. Visible emissions from the oxidizer stack shall not exceed 10% opacity at any time. The visible emission performance standard will be met by operating the D2 CATOX in accordance with manufacturer's specifications. This stack shall also be included in the qualitative inspection procedures described in the facility's Title V Permit, Section C (Site Level Requirements), Condition No. 018 (25 Pa. Code § 127.12b).

5. Equipment to continuously monitor and record the inlet and outlet temperature of the CATOX shall be installed. A minimum acceptable outlet temperature shall be established during the most recent stack test demonstrating at least 98% VOC (as propane) destruction efficiency. Records of inlet and outlet temperatures shall be kept on file for a minimum of 5 years and shall be made available to the Department upon request. Operation of the CATOX at an outlet temperature below the established minimum acceptable temperature shall be recorded as a deviation and reported in the next compliance history update (25 Pa. Code § 127.12b).

6. Incidental VOC emissions from the D2 area shall not exceed an aggregate of 1,000 pounds in the 6-month periods, January—June and July—December of each year as allowed in Title V Permit. For purposes of this condition, incidental emissions are those emissions associated with the normal or routine operation of the D2 area in a manner consistent with good operating practices that have been approved by the Department (25 Pa. Code § 127.12b).

7. The owner/operator shall not permit the emission to the outdoor atmosphere of any malodorous air contaminants from the D2 area in a manner so that the malodors are detectable outside the property of the owner/operator (25 Pa. Code § 123.31).

8. This facility is subject to the fugitive emission requirements of 25 Pa. Code \$\$ 123.1 and 123.2.

9. The owner/operator shall keep monthly VOC emission estimates for the D2 area. Material balances and calculations used to estimate emissions shall be kept onsite for a period of 5 years and be made available to the Department upon request (25 Pa. Code § 127.12b).

10. Source testing shall be conducted within 90 days following completion of the Phase 2 portion of the project or no later than February 28, 2005, to demonstrate the following (25 Pa. Code Chapter 139).

a. CATOX destruction efficiency for VOC emissions.

b. Compliance with the requirements of Condition 4 shall be demonstrated through the testing of the centrifugal dryer, the surge bin exhaust and one uncontrolled PES source in the D2 area and the application of the emission calculation procedures included in the Phase 1 Request for Determination dated August 6, 2003.

11. The simultaneous stack testing of the inlet and outlet of the CATOX shall demonstrate compliance with the destruction efficiency requirement. This testing shall be performed at least once during the term of the permit.

12. The owner/operator shall submit a pretest protocol to the Department for approval at least 30 days prior to the performance of the source test (25 Pa. Code Chapter 139).

13. Stack testing shall be performed in accordance with 25 Pa. Code Chapter 139 and the Department's Source Testing Manual.

14. The Department shall be notified at least 2 weeks prior to the date of the source test so that an observer may be present (25 Pa. Code Chapter 139).

15. Two copies of the source tests results shall be supplied to the Department for review within 60 days following completion of the source test (25 Pa. Code Chapter 139).

16. The owner/operator may apply for Emission Reduction Credits once emission limitations are established through source testing in accordance with 25 Pa. Code Chapter 127, Subchapter E. Baseline emissions shall be established in accordance with 25 Pa. Code § 127.207(4).

17. This Plan Approval authorizes temporary operation of the new or modified process equipment and operation of the catalytic oxidizer covered in this Plan Approval provided the following conditions are met (25 Pa. Code § 127.12b).

a. The Department must receive written notice from the owner/operator of the completion of the installation of the CATOX and the operator's intent to commence operation of the CATOX at least 5 working days prior to the completion of construction. Once the CATOX is installed increases of production can commence while the remainder of Phase 2 construction is completed.

b. Operation is authorized only to facilitate the start-up and shake-down of sources and cleaning devices, to permit operations pending the issuance of an Operating Permit or to permit the evaluation of the sources for compliance with all applicable regulations and requirements. c. This condition authorizes temporary operation of the sources for a period of 180 days from the commencement of increased production, provided the Department receives notice from the owner/operator under subpart (a).

d. The owner/operator may request an extension if compliance with all applicable regulations and Plan Approval requirements has not been established. The extension request shall be submitted in writing at least 15 days prior to the end of this periods of temporary operation and shall provide a description of the compliance status of the source, a detailed schedule for establishing compliance and the reasons compliance has not been established.

e. The notice submitted by the owner/operator under subpart (a), prior to the expiration of this Plan Approval, shall modify the plan approval expiration date. The new plan approval expiration date shall be 180 days from the date of the written notice.

Persons wishing to provide the Department with additional information which they believe should be considered prior to the issuance of the Plan Approval may submit the information to the Department at the following address. A 30-day comment period, from the date of this publication, will exist for the submission of comments. Written comments must contain the name, address and telephone number of the person submitting the comments, identification of the proposed Plan Approval (specify the Plan Approval number) and concise statements regarding the relevancy of the information or objections to issuance of the Plan Approval.

A public hearing may be held, if the Department, in its discretion, decides that a hearing is warranted based on the information received. All persons submitting comments or requesting a hearing will be notified of the decision to hold a hearing by publication in a newspaper or the *Pennsylvania Bulletin* or by telephone, when the Department determines notification by telephone is sufficient.

Written comments or requests for a public hearing should be directed to Regional Air Quality Program Manager, Department of Environmental Protection, Southwest Region, Field Operation, 400 Waterfront Drive, Pittsburgh, PA 15222-4745.

For additional information, contact Thomas J. Joseph, P. E., Air Pollution Control Engineer III, Air Quality, Department of Environmental Protection, Southwest Region, Field Operation, 400 Waterfront Drive, Pittsburgh, PA 15222-4745.

Department of Public Health, Air Management Services: 321 University Avenue, Philadelphia, PA 19104; Edward Braun, Chief, (215) 685-9476.

AMS 03038: Coating and Converting Technologies Corp. (80 East Morris Street, Philadelphia, PA 19148) for installation of an adhesive coater with twin bed regenerative oxidizer. The emissions from the facility are restricted to less than 10 tons of a single HAP and less than 25 tons each of NOx, HAPs combined and VOCs in the City of Philadelphia, **Philadelphia County**. The plan approval will contain operating and recordkeeping requirements to ensure operation within all applicable requirements.

AMS 03012: Southwest Water Pollution Control Plant—Biosolids Recycling Center (8200 Enterprise Avenue, Philadelphia, PA 19153) for installation of four 25.5 mmBtu/hr boilers burning no. 2 fuel oil and digester gas to replace four existing boilers in the City of Philadelphia, **Philadelphia County**. There will be a reduction of 4.31 tpy of NOx emission because of BAT level controls on the new boilers. The plan approval will contain operating and recordkeeping requirements to ensure operation within all applicable requirements.

OPERATING PERMITS

Intent to Issue Operating Permits under the Air Pollution Control Act and 25 Pa. Code Chapter 127, Subchapter F.

Southeast Region: Air Quality Program, Lee Park, Suite 6010, 555 North Lane, Conshohocken, PA 19428; Edward Brown, Facilities Permitting Chief, (610) 832-6242.

09-00115: Draper DBS, Inc. (1803 North 5th Street, Perkasie, PA 18944) in Perkasie Borough, **Bucks County**. The permit is for a non-Title V (State-only Synthetic Minor) facility. The facility's sources includes five spray booths. The permittee has elected to take an emission restriction to be compliant with synthetic minor requirements. The permit will include monitoring, recordkeeping and reporting requirements designed to keep the facility operating within all applicable air quality requirements.

09-00165: Boekel Industries, Inc. (855 Pennsylvania Boulevard, Feasterville, PA 19053) for a non-Title V Facility, State-only, Natural Minor Operating Permit in Lower Southampton Township, **Bucks County**. The permit is for the operation of a vapor degreaser, 2 powder paint booths, a bake oven, a boiler and 12 space heaters at the facility. HAP emissions from the vapor degreaser are restricted to 4 tons per year. VOC and PM emissions from their two paint booths figure to be negligible. Total PM and NOx emissions from the bake oven, boiler and 12 space heaters figure to be less than 2 tons per year. The permit will include monitoring, recordkeeping, reporting and work practice standards designed to keep the facility operating within all applicable air quality requirements.

Northcentral Region: Air Quality Program, 208 West Third Street, Williamsport, PA 17701; Muhammad Zaman, Facilities Permitting Chief, (570) 327-0512.

17-00018: Harmony Area School District (R. D. 1, Box 96A, Westover, PA 16692) for their high school in Burnside Township, **Clearfield County**. The facility's main sources include two bituminous coal/natural gas/no. 2 fuel oil fired boilers. The facility has the potential to emit VOCs, HAPs, PM10, NOx, CO and SOx below the major emission thresholds. The proposed State-only operating permit contains all applicable regulatory requirements including monitoring, recordkeeping and reporting conditions.

55-00014: Bingaman and Son Lumber, Inc. (East Main Street, P. O. Box 247, Kreamer, PA 17833), for their lumber manufacturing facility in Middlecreek Township, **Snyder County**. The facility's main sources include two wood-fired boilers, ten steam heated kilns to dry hardwoods and woodworking operations (sawing, planning drilling, and the like). The facility has the potential to emit VOCs, HAPs, PM10, NOx, CO and SOx below the major emission thresholds. The proposed State-only operating permit contains all applicable regulatory requirements including monitoring, recordkeeping and reporting conditions.

60-00003: Pilling's FRP, Inc. (P. O. Box 119, West Milton, PA 17886) for their fiberglass reinforced plastic facility in White Deer Township, **Union County**. The facility's sources include three natural gas fired heaters,

one spray booth, one resin transfer molding room, one prototype/lab room and one sanding booth. The facility has taken restrictions to limit potential HAPs and VOCs emissions below the major emission thresholds. The facility has the PM10, NOx, CO and SOx below the major emission thresholds. The proposed operating permit contains all applicable regulatory requirements including monitoring, recordkeeping and reporting conditions.

17-00007: Invensys Energy Metering Systems-North America, Inc. (805 Liberty Boulevard, DuBois, PA 15801) for their gas meter and regulator manufacturing facility in DuBois Borough, Clearfield County. The facility's main sources include three natural gas fired boilers, four natural gas fired air make-up units, two restroom heaters, an emergency generator, a paint burnoff oven, three rubber diaphragm curing ovens, three manual spray booths, an automated surface coating operation, two parts cleaners, resin application, shellac application, adhesive application, ink marking and solvent cleaning of glue guns. The facility has the potential to emit VOCs, HAPs, PM10, NOx, CO and SOx below the major emission thresholds. The proposed State-only operating permit contains all applicable regulatory requirements including monitoring, recordkeeping and reporting conditions.

41-00037: MET-FAB, Inc. (P. O. Box 5055, Jersey Shore, PA 17740), for their plant in Loyalsock Township, **Lycoming County**. The facility's main sources include one natural gas fired burn-off oven, one natural gas fired bake oven, one cold cleaning solvent parts washer, one powder coating booth and welding operations. The facility has the potential to emit SOx, NOx, CO, PM10, VOCs and HAPs below the major emission thresholds. The proposed operating permit contains all applicable regulatory requirements including monitoring, recordkeeping and reporting conditions.

49-00030: Sunbury Textile Mills, Inc. (P. O. Box 768, Sunbury, PA 17801), for their broadwoven cotton textile mills facility in City of Sunbury, Northumberland County. The facility's main sources include two natural gas/no. 2 fuel oil fired boilers. The facility has the potential to emit major quantities of SOx. The facility has taken a synthetic minor restriction to limit its SOx emissions below the major emission thresholds. The facility has the potential to emit NOx, CO, PM10, VOCs and HAPs below the major emission thresholds. The proposed operating permit contains all applicable regulatory requirements including monitoring, recordkeeping and reporting conditions.

17-00019: Waroquier Coal Co. (P. O. Box 128, Clearfield, PA 16830) for their coal processing facility in Lawrence Township, **Clearfield County**. The facility's main sources include a coal processing operation and coal rail car loadout operation. These sources have the potential to emit PM (PM10) below the major emission thresholds. The proposed operating permit contains all applicable requirements including Federal and State regulations. In addition, monitoring, recordkeeping and reporting conditions regarding compliance with all applicable requirements are included.

14-00024: Shain/Shop-Bilt, Inc. (509 Hemlock Street, Philipsburg, PA 16866) for their furniture manufacturing facility in South Philipsburg Borough, Centre County. The facility's main sources are two spray coating booths, one no. 2 fuel oil fired boiler, one no. 2 fuel oil fired heater, one no. 2 fuel oil storage tank and various pieces of woodworking machinery. The facility is classified as a natural minor facility since its potential to emit for

PM-PM10, CO, VOCs, NOx, SOx and HAPs are below the major emission thresholds. The proposed operating permit contains all applicable requirements including Federal and State regulations. In addition, monitoring, recordkeeping and reporting conditions regarding compliance with all applicable requirements are included.

59-00015: Dalrymple Gravel and Contracting Co., Inc. (2105 South Broadway, Pine City, NY 14871) for their asphalt concrete plant in Richmond Township, **Tioga County**. The facility's main sources are one no. 2 fuel oil/natural gas fired drum mix asphalt plant and three no. 2 fuel oil storage tanks. The facility is classified as a natural minor facility since its potential to emit for PM-PM10, CO, VOCs, NOx, SOx and HAPs are below the major emission thresholds. The proposed operating permit contains all applicable requirements including Federal and State regulations. In addition, monitoring, recordkeeping and reporting conditions regarding compliance with all applicable requirements are included.

17-00009: Marathon Equipment Co. (901 Industrial Park Road, Clearfield, PA 16830), for their MECO-North plant in Lawrence Township, **Clearfield County**. The facility's main sources include 2 paint spray booths, 2 cold cleaning solvent parts washers, welding operations, 5 storage tanks and 70 combustion units. The facility has the potential to emit major quantities of VOCs and HAPs. The facility has taken a synthetic minor restriction to limit its VOCs and HAPs emissions below the major emission thresholds. The facility has the potential to emit SOx, NOx, CO and PM10 below the major emission thresholds. The proposed operating permit contains all applicable regulatory requirements including monitoring, recordkeeping and reporting conditions.

59-00009: Mansfield University (Brooks Maintenance Building, Mansfield University, Mansfield, PA 16933) for renewal of the State-only operating permit for the University campus in Mansfield Borough, **Tioga County**. The facility is currently operating under NMOP 59-00009, which was issued April 19, 1999. The facility's main sources include 3 main boilers, 22 emergency generators, 2 no. 2 fuel oil storage tanks and 41 other combustion units. The facility has the potential to emit SOx, NOx, CO, PM10, VOCs and HAPs below the major emission thresholds. The proposed operating permit contains all applicable regulatory requirements including monitoring, recordkeeping and reporting conditions.

| Source | NOx Emission Limit |
|------------------------------------|-----------------------|
| 544 vacuum heater | 0.55 lb/mmBtu |
| Isocracker recycle splitter heater | 0.45 lb/mmBtu |
| Isocracker feed heater | 0.55 lb/mmBtu |
| VGO heater | 0.32 lb/mmBtu |

One public hearing will be held for the purpose of receiving comments on the proposed SIP revision. The hearing will be held at 2 p.m. on February 18, 2004, at the Department's Southeast Regional Office, 2 East Main Street, Norristown, PA. The hearing will offer the opportunity for oral comment to the Department on the proposed SIP revision and will not be a question and answer session. Persons wishing to present testimony at the hearing are encouraged to register prior to the hearing, but may also register at the hearing, by contacting Lynda Rebarchak, Community Relations Coordinator, (484) 250-5820. Individuals unable to attend the hearing **49-00048: Blank Funeral Home** (395 State Street, Sunbury, PA 17801) for their facility in Upper Augusta Township, **Northumberland County**. The facility's main source is a crematory incinerator. The facility is classified as a natural minor facility since its potential to emit for PM-PM10, CO, VOCs, NOx, SOx and HAPs are below the major emission thresholds. The proposed operating permit contains all applicable requirements including Federal and State regulations. In addition, monitoring, recordkeeping and reporting conditions regarding compliance with all applicable requirements are included.

49-00038: F. B. Leopold Co., Inc. (P. O. Box 128 Watsontown, PA 17777) for their coal drying, sizing and packaging facility in Delaware Township, **Northumberland County**. The facilities main sources include a fluid bed dryer, conveying, packaging, screening and storage equipment. These sources have the potential to emit CO, NOx, PM-PM10, SOx and VOC below the major emission thresholds. The proposed operating permit contains all applicable regulatory requirements including monitoring, recordkeeping and report conditions.

PUBLIC HEARINGS

Southeast Region: Air Quality Program, Lee Park, Suite 6010, 555 North Lane, Conshohocken, PA 19428; Edward Brown, Facilities Permitting Chief, (610) 832-6242.

OP-23-0003: ConocoPhillips Co. (4101 Post Road, Trainer, PA 19061) for approval of Reasonably Available Control Technology (RACT) Plan in Trainer Borough, **Delaware County.**

This is notice of a proposed revision to the State Implementation Plan (SIP) for NOx and VOCs, and notice of public hearing.

The Department has made a preliminary determination to approve a RACT plan as an amendment to the SIP for the facility. The proposed SIP revision does not adopt any new regulations. It incorporates the provisions and requirements contained in the RACT approval for this facility to comply with current regulations.

This preliminary determination, if finally approved, will be incorporated into Plan Approvals and/or Operating Permits for the facility and will be submitted to the EPA as a revision to the Commonwealth's SIP.

The following is a summary of the preliminary RACT determination for this facility:

| Control Technique | RACT Implementation Schedule |
|-------------------|---------------------------------|
| Combustion Tuning | Implemented |

but who wish to comment should send written comments by February 18, 2004, to Francine Carlini, Air Quality Program Manager, Department of Environmental Protection, Southeast Regional Office, 2 East Main Street, Norristown, PA 19401.

Individuals in need of accommodations as provided for in the Americans With Disabilities Act who would like to attend the hearing should contact Lynda Rebarchak at (484) 250-5820 or through the Pennsylvania AT&T Relay Service at (800) 654-5984 (TDD) to discuss how the Department can meet their needs. Copies of the pertinent documents are available for review at the Department's Southeast Regional Office. Appointments for scheduling a review may be made by calling (484) 250-5910.

COAL AND NONCOAL MINING ACTIVITY APPLICATIONS

Applications under the Surface Mining Conservation and Reclamation Act (52 P. S. §§ 1396.1—1396.19a); the Noncoal Surface Mining Conservation and Reclamation Act (52 P. S. §§ 3301—3326); and The Clean Streams Law (35 P. S. §§ 691.1—691.1001); the Coal Refuse Disposal Control Act (52 P. S. §§ 30.51—30.66); and The Bituminous Mine Subsidence and Land Conservation Act (52 P. S. §§ 1406.1—1406.21). Mining activity permits issued in response to the applications will also address the applicable permitting requirements of the following statutes: the Air Pollution Control Act (35 P. S. §§ 4001— 4015); the Dam Safety and Encroachments Act (32 P. S. §§ 693.1—693.27); and the Solid Waste Management Act (35 P. S. §§ 6018.101—6018.1003).

The following permit applications to conduct mining activities have been received by the Department of Environmental Protection (Department). A copy of the application is available for inspection at the District Mining Office indicated before an application. Where a 401 Water Quality Certification is needed for any aspect of a particular proposed mining activity, the submittal of the permit application will serve as the request for certification.

Written comments, objections or requests for informal conferences on applications may be submitted by any person or any officer or head of any Federal, State or local government agency or authority to the Department at the same address within 30 days of this publication, or within 30 days after the last publication of the applicant's newspaper advertisement, as provided by 25 Pa. Code §§ 77.121—77.123 and 86.31—86.34.

Where any of the mining activities listed will have discharges of wastewater to streams, the Department will incorporate NPDES permits into the mining activity permits issued in response to these applications. NPDES permits will contain, at a minimum, technology-based effluent limitations as identified in this notice for the respective coal and noncoal applications. In addition to the previous, more restrictive effluent limitations, restrictions on discharge volume or restrictions on the extent of mining which may occur will be incorporated into a mining activity permit, when necessary, for compliance with water quality standards (in accordance with 25 Pa. Code Chapters 93 and 95). Persons or agencies who have requested review of the NPDES permit requirements for a particular mining activity within the previously mentioned public comment period will be provided with a 30 day period to review and submit comments on those requirements.

Written comments or objections should contain the name, address and telephone number of the person submitting comments or objections; application number; and a statement of sufficient detail to inform the Department on the basis of comment or objection and relevant facts upon which it is based. Requests for an informal conference must contain the name, address and telephone number of requestor; application number; a brief summary of the issues to be raised by the requestor at the conference; and a statement whether the requestor wishes to have the conference conducted in the locality of the proposed mining activities.

Coal Applications Received

Effluent Limits—The following coal mining applications that include an NPDES permit application will be subject to, at a minimum, the following technology-based effluent limitations for discharges of wastewater to streams:

| Parameter | <i>30-Day</i> | Daily | Instantaneous |
|-------------------------|---------------|---------------------------------------|---------------|
| | Average | Maximum | Maximum |
| Iron (total) | 3.0 mg/l | 6.0 mg/l | 7.0 mg/l |
| Manganese (total) | 2.0 mg/l | 4.0 mg/l | 5.0 mg/l |
| Suspended solids pH* | 35 mg/ľ | 70 mg/l reater than 6.0; less than | 90 mg/ľ |
| pii | 5 | reater than 0.0, less than | 5.0 |

Alkalinity greater than acidity*

* The parameter is applicable at all times.

A settleable solids instantaneous maximum limit of 0.5 ml/l applied to: (1) surface runoff (resulting from a precipitation event of less than or equal to a 10-year 24-hour event) from active mining areas, active areas disturbed by coal refuse disposal activities and mined areas backfilled and revegetated; and (2) drainage (resulting from a precipitation event of less than or equal to a 1-year 24-hour event) from coal refuse disposal piles.

Pottsville District Mining Office: 5 West Laurel Boulevard, Pottsville, PA 17901-2454, (570) 621-3118.

13990201R. Rossi Excavating Company (9 West 15th Street, Hazleton, PA 18201-2536), renewal of an existing coal refuse reprocessing operation in Bank Township, **Carbon County**, affecting 493.0 acres. Receiving stream: none. Application received December 1, 2003.

54830207R4 and NPDES Permit No. PA0613550. Blaschak Coal Corp. (P. O. Box 12, Mahanoy City, PA 17948), renewal of an existing anthracite surface mine, refuse reprocessing, refuse disposal, preparation plant operation and NPDES Permit for treated mine drainage in Mahanoy Township, **Schuylkill County**, affecting 280.0 acres. Receiving stream: Mahanoy Creek. Application received December 3, 2003.

California District Mining Office: 25 Technology Drive, California Technology Park, Coal Center, PA 15423, (724) 769-1100.

03851303. NPDES Permit No. PA0213462, McVille Mining Company (301 Market Street, Kittanning, PA 16201-9642), to revise the permit for the Clementine No. 1 Mine in North Buffalo and South Buffalo Township, Armstrong County, to add underground permit and subsidence control acres. Underground Acres Proposed 2,192, SCP Acres Proposed 2,192, no additional discharges. The first downstream potable water supply intake from the point of discharge is Buffalo Township Municipal Authority at Freeport. Application received October 24, 2003.

03981301. NPDES Permit No. PA0215198, Parkwood Resources, Inc. (P. O. Box 552, Somerset, PA 15501-0552), to renew the permit for the Parkwood Mine in Plumcreek and South Bend Township, **Armstrong County** and Armstrong Township, **Indiana County** and related NPDES permit, no additional discharges. Application received November 26, 2003.

Knox District Mining Office: White Memorial Building, P. O. Box 669, Knox, PA 16232-0669, (814) 797-1191.

33030110 and NPDES Permit No. PA0242454. Hepburnia Coal Company (P. O. Box I, Grampian, PA 16838). Commencement, operation and restoration of a bituminous surface strip operation in Snyder Township, **Jefferson County**, affecting 139.5 acres. Receiving streams: unnamed tributaries to Little Toby Creek (CWF). There are no potable surface water supply intakes within 10 miles downstream. Application received December 3, 2003.

Noncoal Applications Received

Effluent Limits—The following noncoal mining applications that include an NPDES permit application will be subject to, at a minimum, the following technology-based effluent limitations for discharges of wastewater to streams:

| Parameter | 30-Day | Daily | Instantaneous |
|-------------------------|---------|--|---------------|
| | Average | Maximum | Maximum |
| Suspended solids pH* | 35 mg/l | 70 mg/l greater than 6.0; less than 9.0 | 90 mg/l |

* The parameter is applicable at all times.

A settleable solids instantaneous maximum of 0.5 ml/l applied to surface runoff resulting from a precipitation event. If coal will be extracted incidental to the extraction of noncoal minerals, at a minimum, the technology-based effluent limitations identified under coal applications will apply to discharges of wastewater to streams.

Knox District Mining Office: White Memorial Building, P. O. Box 669, Knox, PA 16232-0669, (814) 797-1191.

10020307 and NPDES Permit No. PA0242411. Parker Sand & Gravel Co. (P. O. Box O, Parker, PA 16049). Transfer of an in-process application for a sand and gravel operation in Parker Township and Parker City, **Butler and Armstrong Counties**, affecting 46.0 acres. Receiving streams: three unnamed tributaries to the Allegheny River (CWF). There are no potable surface water supply intakes within 10 miles downstream. Transfer form Kahle Brothers Enterprises. Application received November 13, 2003.

FEDERAL WATER POLLUTION CONTROL ACT, SECTION 401

The following permit applications, requests for Environmental Assessment approval and requests for 401 Water Quality Certification have been received by the Department of Environmental Protection (Department). Section 401 of the Federal Water Pollution Control Act (FWPCA) (33 U.S.C.A. § 1341) requires the State to certify that the involved projects will not violate the applicable provisions of sections 301-303, 306 and 307 of the FWPCA (33 U.S.C.A. §§ 1311-1313, 1316 and 1317) as well as relevant State requirements. Persons objecting to approval of a request for certification under section 401 of the FWPCA or to the issuance of a Dam Permit, Water Obstruction and Encroachment Permit or the approval of an Environmental Assessment must submit comments, suggestions or objections within 30 days of the date of this notice, as well as questions, to the office noted before the application. Comments should contain the name, address and telephone number of the person commenting, identification of the certification request to which the comments or objections are addressed and a concise statement of comments, objections or suggestions including the relevant facts upon which they are based.

The Department may conduct a fact-finding hearing or an informal conference in response to comments if deemed necessary. Individuals will be notified, in writing, of the time and place of a scheduled hearing or conference concerning the certification request to which the comment, objection or suggestion relates. Maps, drawings and other data pertinent to the certification request are available for inspection between 8 a.m. and 4 p.m. on each working day at the office noted before the application.

Persons with a disability who wish to attend a hearing and require an auxiliary aid, service or other accommodation to participate in the proceedings should contact the specified program. TDD users may contact the Department through the Pennsylvania AT&T Relay Service at (800) 654-5984.

Applications received under the Dam Safety and Encroachments Act (32 P. S. §§ 693.1—693.27) and section 302 of the Flood Plain Management Act (32 P. S. § 679.302) and requests for certification under section 401 of the FWPCA (33 U.S.C.A. § 1341(a)).

WATER OBSTRUCTIONS AND ENCROACHMENTS

Northeast Region: Water Management Program Manager, 2 Public Square, Wilkes-Barre, PA 18711-0790.

E66-132. Department of Transportation, Engineering District 4-0, P. O. Box 111, Scranton, PA 18501 in Monroe Township, Wyoming County, U. S. Army Corps of Engineers, Baltimore District.

To remove the existing structure and to construct and maintain a single-span prestressed concrete adjacent box beam bridge having a clear span of approximately 115 feet on a 45 degree skew, a minimum underclearance of approximately 7.1 feet and a width of 40 feet across Bowman Creek (HQ-CWF). The project is along SR 0029, Section 770, approximately 0.1 mile northwest of its intersection with SR 0309. The project also includes the construction of a temporary bridge approximately 40 feet downstream having a clear span of 100 feet and a width of approximately 25 feet (Noxen, PA Quadrangle N: 11.4 inches; W: 2.8 inches).

Southcentral Region: Water Management Program Manager, 909 Elmerton Avenue, Harrisburg, PA 17110.

E21-359: GVH (Carlisle) LP, 323 Union Street, Suite 300, Nashville, TN 37201 in Carlisle Borough, **Cumberland County**, ACOE Baltimore District.

To install and maintain two 15-inch diameter outfall structures with riprap aprons to outfall to an unnamed tributary to Letort Spring Run (HQ-CWF), locally known as Molly Grub Run, for the purpose of constructing an Eckerd Pharmacy on a previously developed site at a point on the northwest corner of Hanover and Willow Streets (Carlisle, PA Quadrangle N: 12.65 inches; W: 9.05 inches) in Carlisle Borough, Cumberland County.

E28-313: Department of Transportation, District 8-0, 2140 Herr Street, Harrisburg, PA 17103 in Antrim Township, **Franklin County**, ACOE Baltimore District.

To remove the existing bridge and then to construct and maintain a new 24-foot by 4-foot box culvert at the channel of Muddy Run (HQ-CWF) on SR 2001, Section 003, Segment 0110, Offset 0086 at the Village of Browns Mills (Greencastle, PA Quadrangle N: 14.4 inches; W: 10.75 inches) in Antrim Township, Franklin County.

E50-220: Campbell's Cabin Limited Partnership, P. O. Box 260, Millerstown, PA 17062 in Greenwood Township, **Perry County**, ACOE Baltimore District.

To remove an existing 72-inch diameter corrugated metal pipe and to install and maintain a new 128-inch by 83-inch arch pipe 31 feet in length across Wildcat Run (CWF) for the purpose of promoting natural stream flow through an existing impoundment area approximately 3.4 miles east of Millerstown at a point along Hollow Road (T-494) (Reward, PA Quadrangle N: 7.38 inches; W: 14.8 inches) in Greenwood Township, Perry County.

Northcentral Region: Water Management Program Manager, 208 West Third Street, Williamsport, PA 17701, (570) 327-3636.

E08-410. Department of Transportation, Engineering District 3-0, P. O. Box 218, Montoursville, PA 17754. Bridge replacement in Windham Township, Bradford County, ACOE Baltimore District (Windham, PA Quadrangle N: 10.66 inches; W: 15.41 inches).

To: (1) remove the existing reinforced concrete slab bridge which has a normal clear span of 14.0 feet, a curb-to-curb width of 25.2 feet, a design underclearance of 5.33 feet and is on a 90° skew; and (2) construct and maintain a 14.0-fppt by 5.0-foot by 43-foot long reinforced concrete box culvert on a 90 skew with a curb-to-curb width of 26.0 feet, depressed 1 foot in the streambed with an effective waterway opening of 14 feet by 14 feet and with concrete wingwalls and R-6 rock protection placed at the wings and inlet and outlet cut off walls. The project will disturb approximately 0.42 acre of earth. The project will not impact wetlands while impacting approximately 50 feet of waterway. The West Branch of Parks Creek is a CWF.

E17-387. Ferguson Township, 1555 McGee Road, Curwensville, PA 16833-8120. Wendell Road bridge replacement over Gazzam in Ferguson Township, **Clearfield County**, ACOE Baltimore District (Curwensville, PA Quadrangle N: 2.9 inches; W: 11.2 inches).

To remove an existing bridge and construct, operate and maintain a single-span bridge to carry Wendell Road (T-426) across Gazzam Run (HQ-CWF). The single-span bridge shall be constructed with a prestressed concrete spread box beams that provide a minimum normal span of 50 feet, clear width of 26 feet and underclearance of 4.5 feet. Since Gazzam Run is protected as a wild trout and stocked trout fishery, no construction or future repair

work shall be conducted in or along the stream channel between October 1 and December 31 or April 1 and June 15 without the prior written permission from the Fish and Boat Commission. Bridge construction shall be conducted in stream low flow conditions and all in-stream abutment and wingwall construction shall be completed in dry work conditions through dam and pumping or fluming stream flow around work areas. Construction work also includes the installation of R-8 rock for footing scour protection. All rock scour protection shall have openings or voids choked with small, clean stone materials to avoid stream flow loss. The bridge construction project will permanently impact 0.01 acre of wetland while impacting 65 feet of waterway. The bridge construction project is long the eastern right-of-way of SR 0729 approximately 675 feet east of SR 0729 and Wendell Road (T-426) intersection. This permit authorizes the construction, operation, maintenance and removal of temporary stream diversions, cofferdams, road crossings and causeways. All temporary structures shall be constructed with clean rock, clear of fines; upon completion of the bridge, all structures removed with disturbed areas being restored to original contours and elevations. The 0.01 acre of wetland impacts incurred by bridge removal and construction are deemed de minimis and replacement of wetland 0.01 acre of wetland shall not be required.

E17-388. Ferguson Township, 1555 McGee Road, Curwensville, PA 16833-8120. Wagoner Road bridge replacement over Gazzam in Ferguson Township, **Clearfield County**, ACOE Baltimore District (Curwensville, PA Quadrangle N: 0.7 inch; W: 11.4 inches).

To remove an existing bridge and construct, operate and maintain a single-span bridge to carry Wagoner Road (T-431) across Gazzam Run (HQ-CWF). The single-span bridge shall be constructed with a prestressed concrete spread box beams that provide a minimum normal span of 35 feet, clear width of 26 feet and underclearance of 4 feet. Since Gazzam Run is protected as a wild trout and stocked trout fishery, no construction or future repair work shall be conducted in or along the stream channel between October 1 and December 31 or April 1 and June 15 without the prior written permission from the Fish and Boat Commission. Bridge construction shall be conducted in stream low flow conditions and all in-stream abutment and wingwall construction shall be completed in dry work conditions through dam and pumping or fluming stream flow around work areas. Construction work also includes the installation of R-8 rock for footing scour protection. All rock scour protection shall have openings or voids choked with small, clean stone materials to avoid stream flow loss. The bridge construction project will permanently impact 0.03 acre of wetland while impacting 55 feet of waterway. The bridge construction project is long the eastern right-of-way of SR 0729 approximately 235 feet east of SR 0729 and Wagoner Road (T-431) intersection. This permit authorizes the construction, operation, maintenance and removal of temporary stream diversions, cofferdams, road crossings and causeways. All temporary structures shall be constructed with clean rock, clear of fines; upon completion of the bridge, all structures removed with disturbed areas being restored to original contours and elevations. The 0.03 acre of wetland impacts incurred by bridge removal and construction are deemed de minimis and replacement of wetland 0.03 acre of wetland shall not be required.

E18-369. Department of Transportation, Engineering District 2-0, 1924-30 Daisy Street Extension, P. O. Box 342, Clearfield, PA 16830. SR 0144, Section A02, Structure Replacement over Drury Run in Noyes Township, **Clinton County**, ACOE Baltimore District (Renovo-West, PA Quadrangle N: 6.50 inches; W: 5.90 inches).

To remove the existing bridge and to construct and maintain: (1) a 55-foot single-span prestressed concrete spread box beam bridge with a waterway opening of 312 square feet; and (2) R-8 riprap for scour protection on the left and right bank for 40 feet upstream and 25 feet downstream. This project proposes to permanently impact 150 feet of Drury Run (CWF) without any wetland impacts.

E53-395. Harrison Township, P. O. Box 92, Harrison Valley, PA 16927. Fox Hill Road bridge replacement over an unnamed tributary to Cowanesque River in Harrison Township, **Potter County**, ACOE Baltimore District (Potter Brook, PA Quadrangle N: 10.7 inches; W: 16.7 inches).

To remove an existing single-span bridge and construct, operate and maintain a public road crossing an unnamed tributary to the Cowanesque River (CWF). The public road crossing shall be constructed to carry T-485 (Fox Hill Road) across the unnamed tributary with a single corrugated metal culvert pipe. The corrugated metal culvert pipe shall have a minimum diameter of 6 feet and a depression of 0.5 foot below the existing streambed elevations. The 6-foot diameter culvert pipe shall be installed between existing concrete bridge abutment with R-7 rip rap outlet protection along both stream banks. The public road crossing shall also include timbercribbing headwalls. All construction and future work shall be conducted at stream low flow. As proposed, the project will not impact wetlands while impacting 50 feet of waterway. The Fox Hill Road project is along the northern right-of-way of SR 0049 approximately 4,100 feet north of T-485 and SR 0049 intersection. This permit does not authorize any temporary or permanent wetland impacts and as such, the permittee shall ensure no wetland impacts result from the removal of the existing bridge or construction of the proposed road crossing.

Northwest Region: Water Management Program Manager, 230 Chestnut Street, Meadville, PA 16335-3481.

E33-219, Department of Transportation, District 10-0, 2550 Oakland Avenue, P. O. Box 429, Indiana, PA 15701-0429. DuBois-Jefferson County Airport access Road I-80 Interchange in Washington Township, **Jefferson County**, ACOE Pittsburgh District (Hazen, PA Quadrangle N: 4.8 inches; W: 1.9 inches).

To conduct the following activities associated with construction of an interchange on I-80 approximately 300 feet west of the existing T-544 overpass 4 miles west of Falls Creek Borough as part of the construction of the DuBois-Jefferson County Airport Access Road Project:

1. Fill a total of 0.885 acre of wetland (consisting of 0.446 acre PEM, 0.122 acre PSS and 0.317 acre PFO) for construction of the realignment of T-544 and the entrance and exit ramps off of I-80.

2. Extend and maintain the existing 68-foot long, 10foot wide by 6.5-foot high reinforced concrete box culvert in Norris Run (CWF) under the eastbound lanes of I-80 an additional 34 feet on the upstream end, resulting in a total structure length of 102 feet.

3. Realign approximately 150 linear feet of the channel of Norris Run extending upstream from the inlet of the extended box culvert under the eastbound lanes of I-80.

4. Extend and maintain the existing 74.5-foot long, 12-foot wide by 6.5-foot high reinforced concrete box

culvert in Norris Run under the westbound lanes of I-80 an additional 25 feet on the downstream end, resulting in a total structure length of 99.5 feet.

Project proposes creation of 1.263 acres of replacement wetlands along I-80 in the headwaters of Kyle Run upstream of Kyle Lake.

E33-220, Punxsutawney Borough, 301 East Mahoning Street, Punxsutawney, PA 15767. Center Alley Outfall/Headwall in Borough of Punxsutawney, **Jefferson County**, ACOE Pittsburgh District (Punxsutawney, PA Quadrangle N: 12.3 inches; W: 16.2 inches).

To construct and maintain a 24-inch diameter storm sewer with a concrete endwall at a point approximately 400 feet southwest of the intersection of SR 36 and Grace Way just south of Water Street and discharging to the Mahoning Creek (WWF).

E33-221, Department of Transportation, District 10-0, Bells Mills Bridge No. 2 in McCalmont Township, **Jefferson County**, ACOE Pittsburgh District (Reynoldsville, PA Quadrangle N: 2.0 inches; W: 3.3 inches).

To remove the existing concrete arch bridge having a single clear span of 31 feet, an under clearance of 8 feet, an approximate instream length of 17 feet and is set at a 75 degree left skew and to place fill within approximately 0.02 acre and temporarily impact an additional 0.02 acre of emergent/scrub-shrub wetlands and to construct and maintain a precast concrete box culvert having a clear span of 26 feet, an effective under clearance of 7 feet, an instream length of 40 feet and is set at a 75 degree skew carrying SR 2019, Section 551 across Bug Run (CWF) at Segment 0050, Offset 0797.

E61-264, Wyattville Country Store, 2810 US 322, Franklin, PA 16323. Wyattville Country Store Greenhouses in Sugarcreek Borough, **Venango County**, ACOE Pittsburgh District (Utica, PA Quadrangle N: 13.5 inches; W: 3.0 inches).

To complete construction and operate and maintain greenhouse buildings and associated fill area measuring approximately 250 feet long by 150 feet wide by 1.5 feet deep within the mapped FEMA floodway of Sugar Creek between the existing building along SR 322 just east of SR 427 and the left bank of Sugar Creek. No in-stream work or wetland impacts occur as a result of this project.

E61-265, Colleen Daerr, P. O. Box 67, Tionesta, PA 16353. Retaining wall in President Township, **Venango County**, ACOE Pittsburgh District (President, PA Quadrangle N: 10.55 inches; W: 6.6 inches).

To backfill and maintain the existing retaining wall, the fill material being approximately 175 feet long, 7 feet wide and averaging 1 1/2 feet deep and to maintain the existing 6-inch diameter outfall pipe all of which are at a point approximately 1/2 mile east of the intersection of President Road and Porcupine Lane along the west side of Porcupine Lane.

E62-394, Warren Electric Cooperative, Inc., P. O. Box 208, Youngsville, PA 16371. Akeley Substation Expansion Project in Pine Grove Township, **Warren County**, ACOE Pittsburgh District (Russell, PA Quadrangle N: 16.1 inches; W: 1.0 inch).

To place approximately 700 square feet of fill averaging 6 feet deep within a Palustrine Forested Wetland for the purpose of expanding the existing Akeley Electric Substation 0.2 mile east of SR 0062 along the south side of Cable Hollow Road.

ACTIONS

THE CLEAN STREAMS LAW AND THE FEDERAL CLEAN WATER ACT FINAL ACTIONS TAKEN FOR NATIONAL POLLUTION DISCHARGE ELIMINATION SYSTEM (NPDES) PERMITS AND WATER QUALITY MANAGEMENT (WQM) PERMITS

The Department of Environmental Protection (Department) has taken the following actions on previously received applications for new, amended and renewed NPDES and WQM permits, applications for permit waivers and Notices of Intent (NOI) for coverage under General Permits. This notice is provided in accordance with 25 Pa. Code Chapters 91 and 92 and 40 CFR Part 122, implementing provisions of The Clean Streams Law (35 P. S. §§ 691.1—691.1001) and the Federal Clean Water Act.

| Permit Authority | Application Type or Category |
|------------------|--|
| NPDES | Renewals |
| NPDES | New or amendment |
| WQM | Industrial, sewage or animal wastes; discharges to groundwater |
| NPDES | MS4 individual permit |
| NPDES | MS4 permit waiver |
| NPDES | Individual permit stormwater construction |
| NPDES | NOI for coverage under NPDES general permits |
| | NPDES NPDES WQM NPDES NPDES NPDES |

Sections I—VI contain actions related to industrial, animal or sewage wastes discharges, discharges to groundwater and discharges associated with municipal separate storm sewer systems (MS4), stormwater associated with construction activities and concentrated animal feeding operations (CAFOs). Section VII contains notices for parties who have submitted NOI for coverage under General NPDES Permits. The approval for coverage under these General NPDES Permits is subject to applicable effluent limitations, monitoring, reporting requirements and other conditions set forth in each general permit. The approval of coverage for land application of sewage sludge or residential septage under applicable general permit is subject to pollutant limitations, pathogen and vector attraction reduction requirements, operational standards, general requirements, management practices and other conditions set forth in the respective permit. The permits and related documents, effluent limitations, permitting requirements and other information are on file and may be inspected and arrangements made for copying at the contact office noted before the action.

Persons aggrieved by an action may appeal, under section 4 of the Environmental Hearing Board Act (35 P. S. § 7514) and 2 Pa.C.S. §§ 501—508 and 701—704 (relating to the Administrative Agency Law), to the Environmental Hearing Board, Second Floor, Rachel Carson State Office Building, 400 Market Street, P. O. Box 8457, Harrisburg, PA 17105-8457, (717) 787-3483. TDD users may contact the Environmental Hearing Board (Board) through the Pennsylvania Relay Service, (800) 654-5984. Appeals must be filed with the Board within 30 days of publication of this notice in the *Pennsylvania Bulletin*, unless the appropriate statute provides a different time period. Copies of the appeal form and the Board's rules of practice and procedure may be obtained from the Board. The appeal form and the Board's rules of practice and procedure are also available in Braille or on audiotape from the Secretary of the Board at (717) 787-3483. This paragraph does not, in and of itself, create any right of appeal beyond that permitted by applicable statutes and decision law.

For individuals who wish to challenge an action, appeals must reach the Board within 30 days. A lawyer is not needed to file an appeal with the Board.

Important legal rights are at stake, however, so individuals should show this notice to a lawyer at once. Persons who cannot afford a lawyer may qualify for free pro bono representation. Call the Secretary to the Board at (717) 787-3483 for more information.

I. NPDES Renewal Permit Actions

Southeast Region: Water Management Program Manager, Lee Park, Suite 6010, 555 North Lane, Conshohocken, PA 19428.

| NPDES Permit | Facility Name and Address | County and | Stream Name | EPA Waived |
|--------------|---|---|-----------------|------------|
| No. (Type) | | Municipality | (Watershed No.) | Y/N ? |
| PA0058751 | Christopher Day William Leach 105 and 109 Yerkes Road Collegeville, PA 19426 | Montgomery County Upper Providence Township | Perkiomen Creek | Y |

Southcentral Region: Water Management Program Manager, 909 Elmerton Avenue, Harrisburg, PA 17110, (717) 705-4707.

| NPDES Permit | Facility Name and Address | County and | Stream Name | EPA Waived |
|-----------------|---|-------------------------------------|-----------------|------------|
| No. (Type) | | Municipality | (Watershed No.) | Y/N ? |
| PA0082031 IW | Manheim Borough Authority 15 East High Street Manheim, PA 17545 | Lancaster County Manheim Borough | Rife Run 7G | Y |

| NPDES Permit No. (Type) | Facility Name and Address | County and Municipality | Stream Name (Watershed No.) | EPA Waived Y/N ? |
|----------------------------|---|--------------------------------------|--|---------------------|
| PA0029602 SEW | Juniata Valley School District P. O. Box 318 Alexandria, PA 16611-0318 | Huntingdon County Porter Township | Dry swale to Frankstown Branch Juniata River 11-A | Y |
| PA0111350 SEW—Transfer | Petersburg Borough Sewer Authority P. O. Box 6 Petersburg, PA 16669-0006 | Huntingdon County Logan Township | Shaver Creek 11-B | Y |

Northcentral Region: Water Management Program Manager, 208 West Third Street, Williamsport, PA 17701.

| NPDES Permit No. (Type) | Facility Name and Address | <i>County and Municipality</i> | Stream Name (Watershed No.) | EPA Waived Y/N ? |
|----------------------------|--|------------------------------------|--|---------------------|
| PA0228745 | Carl N. and Karen J. Beaver 63 Beaver Meadows Road Catawissa, PA 17820 | Columbia County Locust Township | Unnamed tributary to Roaring Creek 5E | Y |
| PA0208574 Nonmunicipal | Coach Stop Inn 4755 Route 6 Wellsboro, PA 16901 | Tioga County Shippen Township | UNT to Pine Creek SWP 9A | Y |
| PA0209651 Sewerage | Columbia Investment Corp. 6009 Columbia Boulevard Bloomsburg, PA 17815 | Main Township Columbia County | Unnamed tributary to Catawissa Creek 5-E | Y |

Southwest Region: Water Management Program Manager, 400 Waterfront Drive, Pittsburgh, PA 15222-4745.

| 0 | 8 8 | 0 | e e | |
|----------------------------|--|--|---|---------------------|
| NPDES Permit No. (Type) | Facility Name and Address | County and Municipality | Stream Name (Watershed No.) | EPA Waived Y/N ? |
| PA0022241 Sewage | Borough of California 225 Third Street California, PA 15419 | Washington County California Borough | Monongahela River | Ν |
| PA0033341 Sewage | Robert McKool 1115 Pine Crest Boulevard Johnstown, PA 15905 | Somerset County Conemaugh Township | Pond, tributary of unnamed tributary of Soap Hollow | Y |
| PA0037958 Sewage | Center Township Sewer Authority 225 Center Grange Road Aliquippa, PA 15001 | Beaver County Center Township | Ohio River | Y |
| PA0042234 Sewage | Kittanning Borough Municipal Authority 300 South McKean Street Kittanning, PA 16201 | Armstrong County Kittanning Borough | Allegheny River | Ν |
| PA0090832 Sewage | West Pike Run Township P. O. Box 222 Daisytown, PA 15427 | Washington County West Pike Run Township | UNT of Pike Run | Y |
| PA0217875 Sewage | Gary and Ellen Daniels 150 Speicher Lane Boswell, PA 15531-7522 | Somerset County Jenner Township | UNT of South Fork Bens Creek | Y |

Northwest Region: Water Management Program Manager, 230 Chestnut Street, Meadville, PA 16335-3481.

| NPDES Permit No. (Type) | Facility Name and Address | County and Municipality | Stream Name (Watershed No.) | EPA Waived Y/N ? |
|----------------------------|---|---|--|---------------------|
| PA0222372 | VFW Post 740 10613 Route 98 Edinboro, PA 16412 | Franklin Township Erie County | Unnamed tributary to Little Elk Creek 15 | Y |
| PA0222739 | Blooming Valley United Methodist Church 24740 State Street Meadville, PA 16335 | Blooming Valley Borough Crawford County | Unnamed tributary to Woodcock Creek 16-A | Y |
| PA0102784 | Waste Treatment Corporation 1 Harmar Street P. O. Box 1561 Warren, PA 16365 | City of Warren Warren County | Allegheny River 16-B | Y |

County and

Municipality

City of Erie

Erie County

NPDES Permit No. (Type) F PA0102156 E M

Facility Name and Address Building Materials Manufacturing Corporation 218 West Bayfront Parkway Erie, PA 16507

II. New or Expanded Facility Permits, Renewal of Major Permits and EPA Nonwaived Permit Actions

Southeast Region: Water Management Program Manager, Lee Park, Suite 6010, 555 North Lane, Conshohocken, PA 19428.

NPDES Permit No. PA0058688, Industrial Waste, **Greene, Tweed and Company, Inc.**, 2075 Detwiler Road, P. O. Box 305, Kulpsville, PA 19443. This proposed facility is in Towamencin Township, **Montgomery County**.

Description of Proposed Action/Activity: Approval for a new discharge into an unnamed tributary to Skippack Creek-3E Watershed.

NPDES Permit No. PA0050202, Industrial Waste, **National Railroad Passenger Corporation (AMTRAK)**, 30th Street Station, 30th and Market Streets, Philadelphia, PA 19104-2898. This proposed facility is in City of Philadelphia, **Philadelphia County**.

Description of Proposed Action/Activity: Approval for the amendment to include stormwater discharges in the Schuylkill River-3F Watershed.

NPDES Permit No. PA0051586, Sewage, **Clover D. Inc. t/a Tohickon Family Campground**, 8308 Covered Bridge Road, Quakertown, PA 18951. This proposed facility is in East Rockhill Township, **Bucks County**.

Description of Proposed Action/Activity: Approval for the renewal to discharge into Tohickon Creek in 2D Watershed.

NPDES Permit No. PA0021741, Sewage, **Dublin Borough**, 119 Maple Avenue, P. O. Box 52, Dublin, PA 18917-0052. This proposed facility is in Bedminster Township, **Bucks County**.

Description of Proposed Action/Activity: Approval for the renewal to discharge into Deep Run-2D-Tohickon Watershed.

NPDES Permit No. PA0050750, Sewage, **United Mobile Homes, Inc.**, 3499 Route 9 North, Suite 3C, Freehold, NJ 07728. This proposed facility is in Penn Township, **Chester County**.

Description of Proposed Action/Activity: Approval for the renewal to discharge in the East Branch Big Elk Creek in Watershed 7K. Stream Name (Watershed No.)

Unnamed tributary to Presque Isle Bay EPA Waived Y/N ? Y

Northeast Region: Water Management Program Manager, 2 Public Square, Wilkes-Barre, PA 18711-0790.

NPDES Permit No. PA0029050, Sewage, **Pine Forest Camps, Inc.**, 151 Washington Lane, Jenkintown, PA 19046. This proposed facility is in Lackawaxen Township, **Pike County**.

Description of Proposed Action/Activity: Renewal of NPDES permit to discharge treated sewage to Greeley Lake.

NPDES Permit No. PA0051551, Industrial Waste, **Alstom Power, Inc.**, 1550 Lehigh Drive, Easton, PA 18042. This proposed facility is in West Easton Borough, **Northampton County** and discharges to Lehigh River.

Description of Proposed Action/Activity: Transfer of NPDES permit from Ecolaire Corporation to Alstom Power, Inc.

NPDES Permit No. PA0061417, Industrial Waste, **Northeast Power Company**, P. O. Box 7, McAdoo, PA 18237. This proposed facility is in Kline Township, **Schuylkill County**.

Description of Proposed Action/Activity: Renewal of NPDES permit.

Northcentral Region: Water Management Program Manager, 208 West Third Street, Williamsport, PA 17701.

PA0110582, Sewage, SIC 4952, **Eastern Snyder County Regional Authority**, P. O. Box 330, Selinsgrove, PA 17870. This existing facility is in Penn Township, **Snyder County**.

Description of Proposed Activity: The Authority plans to upgrade its treatment plant to incorporate nutrient reduction technology. The NPDES permit has been amended to include monitoring requirements for Total N and Total P (Report). The annual average daily flow will be reduced from the current 2.8 mgd to 2.0 mgd, once the new facilities are operational.

The receiving stream, Susquehanna River, is in the State Water Plan watershed 6B and is classified for WWF. The nearest downstream public water supply intake for United Water Pennsylvania is on the Susquehanna River, 39 river miles below the point of discharge in Dauphin, PA.

The existing effluent limits for Outfall 001 are based on a design flow of 2.8 MGD, for the period of Amendment 1 issuance through the completion of upgrade construction:

| Parameter | Average Monthly (mg/l) | Average Weekly (mg/l) | Maximum Daily (mg∕l) | Instantaneous Maximum (mg/l) |
|---------------------------------|---------------------------|--------------------------|--|---------------------------------|
| $TSS CBOD_5$ | 30 25 | 45 40 | | 60 50 |
| Total Čhlorine Residual | 0.50 | | | 1.6 |
| pH Fecal Coliform | | within the ra | nge 6.0 to 9.0 | |
| (5-1 to 9-30) (10-1 to 4-30) | | | a geometric average a geometric average | |

The proposed effluent limits for Outfall 001 are based on a design flow of 2.0 MGD, for the period of completion of upgrade construction until permit expiration.

| Donometer | Average | Average Weakly (mg (1) | Maximum | Instantaneous |
|-------------------------|----------------|---------------------------|---------------------|----------------|
| Parameter | Monthly (mg/l) | Weekly (mg/l) | Daily (mg/l) | Maximum (mg/l) |
| TSS | 30 | 45 | | 60 |
| CBOD ₅ | 25 | 40 | | 50 |
| Total Čhlorine Residual | 0.50 | | | 1.6 |
| pH | | within the ra | nge 6.0 to 9.0 | |
| Fecal Coliform | | | 0 | |
| (5-1 to 9-30) | | 200 per 100 mL as a | a geometric average | |
| (10-1 to 4-30) | : | 2,000 per 100 mL as | a geometric average | |
| Total Nitrogen | Report | | 8 8 | |
| Total Phosphorus | Report | | | |

In addition to the effluent limits, the permit contains the following major special conditions: BNR upgrade.

Southwest Region: Water Management Program Manager, 400 Waterfront Drive, Pittsburgh, PA 15222-4745.

NPDES Permit No. PA0252565, Jonathan Nihart, 894 School House Drive, Ashville, PA 16613. This proposed facility is in Clearfield Township, **Cambria County**.

Description of Proposed Action/Activity: Discharge of treated sewage to unnamed tributary of Swartz Run from Nihart single residence sewage treatment plant.

NPDES Permit No. PA0252581, Sewage, **Mahoning Township Supervisors**, R. D. 1, Box 110A, New Bethlehem, PA 16242. This proposed facility is in Mahoning Township, **Armstrong County**.

Description of Proposed Action/Activity: Discharge to unnamed tributary of Redbank Creek.

Northwest Region: Water Management Program Manager, 230 Chestnut Street, Meadville, PA 16335-3481.

NPDES Permit No. PAS208302, Industrial Waste, **Keystone Powdered Metal Company, Lewis Run Facility**, 8 Hanley Drive, P. O. Box 0424, Lewis Run, PA 16738. This proposed facility is in Borough of Lewis Run, **McKean County**.

Description of Proposed Action/Activity: This facility is authorized to discharge to various unnamed tributaries to the East Branch of Tunungwant Creek in Watershed 16-C.

NPDES Permit No. PA0289283, Industrial Waste, **Castle Cheese, Inc.**, Route 19, Box 378, Portersville, PA 16051. This proposed facility is in Scott Township, **Lawrence County**.

Description of Proposed Action/Activity: This facility is authorized to discharge to an unnamed tributary to Slippery Rock Creek in Watershed 20-C.

NPDES Permit No. PA0239232, Industrial Waste, **Taylor Ramsey Corporation, Spears Division**, P. O. Box 11888, Lynchburg, VA 24506-1888. This proposed facility is in City of Titusville, **Crawford County**.

Description of Proposed Action/Activity: This facility is authorized to discharge to Oil Creek in Watershed 16-E.

III. WQM Industrial Waste and Sewerage Actions under The Clean Streams Law (35 P. S. §§ 691.1— 691.1001)

Southcentral Region: Water Management Program Manager, 909 Elmerton Avenue, Harrisburg, PA 17110, (717) 705-4707.

WQM Permit No. 3103402, Sewerage, **Petersburg Borough Sewer Authority**, P. O. Box 6, Petersburg, PA 16669-0006. This proposed facility is in Petersburg Borough, **Huntingdon County**.

Description of Proposed Action/Activity: Permit transfer.

WQM Permit No. 0703404, Sewerage, **Hollidaysburg Sewer Authority**, 401 Blair Street, Hollidaysburg, PA 16648. This proposed facility is in Blair Township and Hollidaysburg Borough, **Blair County**.

Description of Proposed Action/Activity: Replacement of the existing Legion Park Interceptor from old manhole no. 75 to 37 near the Old Plant with 18-, 21- and 24-inch diameter pipe. Construction of four sewer extensions and construction of storm sewers along Hickory Street and Cedar Boulevard as shown in plans.

WQM Permit No. 0603411, Sewerage, **Berks County Service Center**, 633 Court Street, Reading, PA 19601. This proposed facility is in Bern Township, **Berks County**.

Description of Proposed Action/Activity: Construction of a 52,300 gpd, submersible grinder pump station to serve the new Berks Heim facility.

Northcentral Region: Water Management Program Manager, 208 West Third Street, Williamsport, PA 17701.

WQM Permit No. 5993403-T1, Sewerage, SIC 4952, Karivast, Inc., 4755 Route 6, Wellsboro, PA 16901. The existing facility is in Shippen Township, Tioga County.

Description of Proposed Action/Activity: Transfer of the permit authorizing the operation of a sewage treatment system serving the Coach Stop Inn. Discharge is to an unnamed tributary to Pine Creek (HQ-CWF).

WQM Permit No. 0803407, Sewerage 4952, **Curt Chaffee**, R. R. 1 Box 580, Warren Center, PA 18851. This proposed facility is in Warren Township, **Bradford County**.

Description of Proposed Action/Activity: Construction of small flow sewage treatment system to serve the Chaffee residence.

WQM Permit No. 0803404, Sewage 4952, **Russell Dibble**, R. R. 2, Box 26, Columbia Crossroads, PA 16914. This proposed facility is in Columbia Township, **Bradford County**.

Description of Proposed Action/Activity: Construction and operation of a single residence sewage plant. The sewage plant will be a septic tank, two free access filters and chlorination.

PENNSYLVANIA BULLETIN, VOL. 33, NO. 51, DECEMBER 20, 2003

Southwest Region: Water Management Program Manager, 400 Waterfront Drive, Pittsburgh, PA 15222-4745.

WQM Permit No. 5603201, Industrial Waste, **Mostoller Landfill Inc.**, 7095 Glades Pike, Somerset, PA 15501. This proposed facility is in Brothersvalley and Somerset Townships, **Somerset County**.

Description of Proposed Action/Activity: Reverse osmosis treatment plant.

WQM Permit No. 2603401, Sewage, **Markleysburg Borough**, P. O. Box 25, Markleysburg, PA 15456-0025. This proposed facility is in Markleysburg Borough, **Fayette County**.

Description of Proposed Action/Activity: Authorize the construction and operation of approximately 22,000 feet of 8- to 10-inch sewer and a two-tank .075 mgd average flow extended aeration sewage treatment plant.

WQM Permit No. 3202407, Sewerage, Indiana County Municipal Sanitary Authority, 827 Water Street, Indiana, PA 15701. This proposed facility is in Cherry Tree/Stifflertown, Indiana and Clearfield Counties.

Description of Proposed Action/Activity: Construction of a sewage treatment plant, pump stations and sanitary sewers to serve the Cherry Tree/Stifflertown area. WQM Permit No. 5603404, Sewerage, Deborah J. Miller, 878 Husband Road, Somerset, PA 15501. This proposed facility is in Lincoln Township, Somerset County.

Description of Proposed Action/Activity: Construct a small flow sewage treatment plant.

WQM Permit No. 6303404, Sewerage, **Theodore Taylor, III**, 608 East McMurray Road, McMurray, PA 15317. This proposed facility is in Peters Township, **Washington County**.

Description of Proposed Action/Activity: Pump station, force main and receiving sanitary sewers to serve Old Trail—Phase 9 Residential Plan.

Northwest Region: Water Management Program Manager, 230 Chestnut Street, Meadville, PA 16335-3481.

WQM Permit No. 6203417, Sewerage, **Gary D. Snook**, R. R. 1, Box 90, Sugar Grove, PA 16350. This proposed facility is in Freehold Township, **Warren County**.

Description of Proposed Action/Activity: Sewage discharge for a single residence.

IV. NPDES Stormwater Discharges from MS4 Permit Actions

V. NPDES Waiver Stormwater Discharges from MS4 Actions

VI. NPDES Discharges of Stormwater Associated with Construction Activities Individual Permit Actions

| Northeast Region: | Water Management Program Man | ager, 2 Public Square, | Wilkes-Barre, PA 187. | 11-0790. |
|-------------------|--|------------------------|----------------------------|-------------------------------|
| NPDES Permit No. | Applicant Name and Address | County | Municipality | Receiving Water/Use |
| PAI023903037 | Upper Macungie Township 8330 Schantz Rd. Breinigsville, PA 18031 | Lehigh | Upper Macungie Township | Little Lehigh Creek HQ-CWF |
| PAI023903032 | Lower Macungie Township 3400 Brookside Rd. Macungie, PA 18062 | Lehigh | Lower Macungie Township | Little Lehigh Creek HQ-CWF |
| PAI024803016 | Jack Calahan, Inc. 2767 Mill Road Doylestown, PA 18901 | Northampton | Forks Township | Bushkill Creek HQ-CWF |
| PAI024803029 | Newpro IV, Inc. 824 Eighth Ave. Bethlehem, PA 18018 | Northampton | Stockertown Borough | Bushkill Creek HQ-CWF |

Southwest Region: Water Management Program Manager, 400 Waterfront Drive, Pittsburgh, PA 15222-4745. Indiana County Conservation District: 1432 Route 286 Highway E, Indiana, PA 15701-1467 (724) 463-8547.

| NPDES Permit No. | Applicant Name and Address | County | Municipality | Receiving Water/Use |
|------------------|---|---------|------------------------|----------------------------------|
| PAI053203001 | Indiana County Municipal Services Authority 827 Water Street Indiana, PA 15701 | Indiana | Cherry Tree Borough | Cush Cushion Creek WWF/HQ-CWF |

VII. Approvals to Use NPDES and/or Other General Permits

The EPA Region III Administrator has waived the right to review or object to this permit action under the waiver provision 40 CFR 123.23(d).

List of NPDES and/or Other General Permit Types

| PAG-1 | General Permit for Discharges from Stripper Oil Well Facilities |
|-------|---|
| PAG-2 | General Permit for Discharges of Stormwater Associated with Construction Activities (PAR) |
| PAG-3 | General Permit for Discharges of Stormwater from Industrial Activities |

| PAG-4 | General Permit for Discharges from Single Residence Sewage Treatment Plant |
|-------------|---|
| PAG-5 | General Permit for Discharges from Gasoline Contaminated Ground Water Remediation Systems |
| PAG-6 | General Permit for Wet Weather Overflow Discharges from Combined Sewer Systems (CSO) |
| PAG-7 | General Permit for Beneficial Use of Exceptional Quality Sewage Sludge by Land Application |
| PAG-8 | General Permit for Beneficial Use of Nonexceptional Quality Sewage Sludge by Land Application to Agricultural Land, Forest, a Public Contact Site or a Land Reclamation Site |
| PAG-8 (SSN) | Site Suitability Notice for Land Application under Approved PAG-8 General Permit Coverage |
| PAG-9 | General Permit for Beneficial Use of Residential Septage by Land Application to Agricultural Land, Forest or a Land Reclamation Site |
| PAG-9 (SSN) | Site Suitability Notice for Land Application under Approved PAG-9 General Permit Coverage |
| PAG-10 | General Permit for Discharge Resulting from Hydrostatic Testing of Tanks and Pipelines |
| PAG-11 | (To Be Announced) |
| PAG-12 | CAFOs |
| PAG-13 | Stormwater Discharges from MS4 |

General Permit Type—PAG-2

| General Termit Type— | I AG-2 | | | |
|--|---------------|--|---|--|
| Facility Location and Municipality | Permit No. | Applicant Name and Address | Receiving Water/Use | Contact Office and Telephone No. |
| Northampton County Washington Township | PAG2004803024 | Bruce Lauerman Nestle Water North American, Inc. 405 Nestle Way Breinigsville, PA 18031 | Martins Creek TSF | Northampton County Conservation District (610) 746-1971 |
| Northampton County Lower Nazareth Township | PAG2004803035 | Mark Babbitt Higgins Development Partners 1420 Spring Hill Rd. Suite 470 McLean, VA 22102 | Shoeneck Creek WWF | Northampton County Conservation District (610) 746-1971 |
| Conewago Township Adams County | PAG2000103017 | Claude Murren 249 Sunday Drive Hanover, PA 17331 | Plum Run/Potomac River WWF | Adams County Conservation District 670 Old Harrisburg Road, Suite 201 Gettysburg, PA 17325 (717) 334-0636 |
| Arendtsville Borough Adams County | PAG2000103025 | Glenn Simpson 37 South 5th Street Gettysburg, PA 17325 | UNT to Conewago Creek/Potomac CWF | Adams County Conservation District 670 Old Harrisburg Road, Suite 201 Gettysburg, PA 17325 (717) 334-0636 |
| Reading Township Adams County | PAG2000103016 | Mark Disanto 5351 Jaycee Avenue Harrisburg, PA 17112 | Conewago Creek WWF | Adams County Conservation District 670 Old Harrisburg Road, Suite 201 Gettysburg, PA 17325 (717) 334-0636 |
| Centre Township Berks County | PAG2000603092 | Dionisios and Maria Kotsakis 602 Lambda Circle Wernersville, PA 19565 | Irish Creek WWF | Berks County Conservation District 1238 County Welfare Rd. P. O. Box 520 Leesport, PA 19533 (610) 372-4657, Ext. 201 |
| Hampden Township Cumberland County | PAG2002103052 | Hawks Landing Don Erwin Insite Development 4216 Little Run Road Harrisburg, PA 17110 | UNT to Conodoguinet Creek | Cumberland County Conservation District 43 Brookwood Avenue Carlisle, PA 17013 (717) 240-7812 |
| | | | | |

PENNSYLVANIA BULLETIN, VOL. 33, NO. 51, DECEMBER 20, 2003

6262

| Facility Location and Municipality | Permit No. | Applicant Name and Address | Receiving Water/Use | <i>Contact Office and Telephone No.</i> |
|---|---------------|---|--|---|
| Middlesex Township Cumberland County | PAG2002103039 | Hersha Construction Company M. G. Patel 148 Sheraton Drive Suite 112 New Cumberland, PA 17070 | Conodoguinet Creek WWF | Cumberland County Conservation District 43 Brookwood Avenue Carlisle, PA 17013 (717) 240-7812 |
| Tioga County Mansfield Borough | PAG2005903019 | New Cory Creek Apartments Inc. 555 Virginia Dr. Fort Washington, PA 19031 | Tioga River WWF | Tioga County Conservation District 29 East Avenue Wellsboro, PA 16901 (570) 724-1802 |
| Allegheny County McCandless Township | PAR10A315-1 | North Allegheny School District 200 Hillvue Lane Pittsburgh, PA 15237 | Pine Creek TSF | Allegheny County Conservation District (412) 241-7645 |
| Allegheny County Robinson Township | PAR10A351-1 | Burwood Dev. Group 136 Three Degree Rd. Pittsburgh, PA 15237 | Montour Run TSF | Allegheny County Conservation District (412) 241-7645 |
| Allegheny County Jefferson Hills Borough | PAG2000203021 | Cidar, Inc. 122 Cidar Lane McMurray, PA 15317 | Lick Run TSF | Allegheny County Conservation District (412) 241-7645 |
| | | East Suburban Association, Inc. 405 McNeilly Rd. Pittsburgh, PA 15226 | | |
| Allegheny County City of Pittsburgh | PAG2000203071 | Department of Transportation 45 Thoms Run Rd. Bridgeville, PA 15017 | Saw Mill Run WWF | Allegheny County Conservation District (412) 241-7645 |
| Allegheny County Etna Borough Shaler Township | PAG2000203077 | Department of Transportation 45 Thoms Run Rd. Bridgeville, PA 15017 | Pine Creek TSF | Allegheny County Conservation District (412) 241-7645 |
| Allegheny County Municipality of Monroeville | PAG2000203081 | Lowe's Home Centers, Inc. Highway 268 East North Wilkesboro, NC 28659 | Dirty Camp Run WWF | Allegheny County Conservation District (412) 241-7645 |
| Allegheny County South Fayette Township | PAG2000203082 | South Fayette School District 2250 Old Oakdale Rd. McDonald, PA 15057 | Unnamed tributary to Millers Run WWF | Allegheny County Conservation District (412) 241-7645 |
| Allegheny County Municipality of Bethel Park Upper St. Clair Township | PAG2000203086 | Simon Property Group 115 West Washington St. Indianapolis, IN 46204 | McLaughlin and Greasers Runs WWF | Allegheny County Conservation District (412) 241-7645 |
| Allegheny County Springdale Borough Springdale Township | PAG2000203087 | Orion Power Midwest, LP 2000 Cliff Mine Rd. Pittsburgh, PA 15275 | Tawney Run WWF | Allegheny County Conservation District (412) 241-7645 |
| Allegheny County Trafford Borough | PAG2000203088 | Viacom, Inc. 11 Stanwix Street Pittsburgh, PA 15222 | Turtle Creek TSF | Allegheny County Conservation District (412) 241-7645 |
| Allegheny County Elizabeth Township | PAG2000203090 | Belton Hill Dev. Co. 315 Payday's Dr. Elizabeth, PA 15037 | Wylie Run WWF | Allegheny County Conservation District (412) 241-7645 |
| Allegheny County Collier Township | PAG2000203091 | Sunil Wadhwani 1000 Commerce Dr. Pittsburgh, PA 15275 | Thoms Run WWF | Allegheny County Conservation District (412) 241-7645 |
| | | | | |

PENNSYLVANIA BULLETIN, VOL. 33, NO. 51, DECEMBER 20, 2003

| Facility Location and Municipality | Permit No. | Applicant Name and Address | Receiving Water/Use | Contact Office and Telephone No. |
|--|---------------|---|---|--|
| Allegheny County Municipality of Bethel Park | PAG2000203093 | Department of Transportation 45 Thoms Run Rd. Bridgeville, PA 15017 | McLaughlin Run WWF | Allegheny County Conservation District (412) 241-7645 |
| Allegheny County North Versailles Township | PAG2000203099 | Catholic Cemeteries Association, Inc. 1443 Lincoln Hwy. N. Versailles, PA 15137 | Unnamed tributary to Turtle Creek TSF | Allegheny County Conservation District (412) 241-7645 |
| Allegheny County City of Pittsburgh | PAG2000203100 | Phipps Conservatory and Botanical Gardens 1 Schenley Drive Pittsburgh, PA 15213 | Monongahela River WWF | Allegheny County Conservation District (412) 241-7645 |
| Beaver County Independence Township | PAG2000403023 | Frank Kempf Turnpike Commission P. O. Box 67676 Harrisburg, PA 17106-7676 | Raredon Run WWF | Beaver County Conservation District (724) 774-7090 |
| Beaver County Shippingport Borough | PAG2000403025 | David J. Petro First Energy Corp. Beaver Valley Power Station Mail Stop BV-SGRP Shippingport, PA 15077 | Ohio River WWF | Beaver County Conservation District (724) 774-7090 |
| General Permit Type— | PAG-3 | | | |
| Facility Location and Municipality | Permit No. | Applicant Name and Address | Receiving Water/Use | <i>Contact Office and Telephone No.</i> |
| Shenandoah Borough Schuylkill County | PAR122206 | Ateeco, Inc. 600 East Center Street P. O. Box 606 Shenandoah, PA 17976 | Shenandoah Creek CWF | NERO Water Management Program 2 Public Square Wilkes-Barre, PA 18711-0790 (570) 826-2511 |
| Shenandoah Borough Schuylkill County | PAR122201 | Ateeco, Inc. 600 East Center Street P. O. Box 606 Shenandoah, PA 17976 | Shenandoah Creek CWF | NERO Water Management Program 2 Public Square Wilkes-Barre, PA 18711-0790 (570) 826-2511 |
| Archbald Borough Lackawanna County | PAR322202 | Casket Shells, Inc. Eynon Plant First Street Eynon, PA 18403 | Tributary of Stony Creek | NERO Water Management Program 2 Public Square Wilkes-Barre, PA 18711-0790 (570) 826-2511 |
| Archbald Borough Lackawanna County | PAR322201 | Casket Shells, Inc. Finishing Plant First Street Eynon, PA 18403 | Tributary of Lackawanna River | NERO Water Management Program 2 Public Square Wilkes-Barre, PA 18711-0790 (570) 826-2511 |
| Town of Bloomsburg Columbia County | PAR804869 | Sunoco, Inc.—Montour Oil Service Company 112 Broad Street Montoursville, PA 17754-2241 | Susquehanna River WWF | Northcentral Regional Office Water Management Program 208 West Third Street Suite 101 Williamsport, PA 17701 (570) 327-3666 |

PENNSYLVANIA BULLETIN, VOL. 33, NO. 51, DECEMBER 20, 2003

| Facility Location and Municipality | Permit No. | Applicant Name and Address | Receiving Water/Use | <i>Contact Office and Telephone No.</i> |
|---|------------|--|--|--|
| Wysox Township Bradford County | PAR604801 | County Recovery Services, Inc. R. D. 2 Box 88-B Wysox, PA 18854 | UNT to Wysox C CWF | Creek Northcentral Regional Office Water Management Program 208 West Third Street Suite 101 Williamsport, PA 17701 (570) 327-3666 |
| General Permit Type— | -PAG-4 | | | |
| Facility Location and Municipality | Permit No. | Applicant Name and Address | Receiving Water/Use | <i>Contact Office and Telephone No.</i> |
| Warren Township PAG045167 Bradford County Sewerage | | Curt Chaffee R. R. 1 Box 580 Warren Center, PA 18851 | Wappasening Cr CWF | eek Water Management Program 208 West Third Street Williamsport, PA 17701 (570) 327-3666 |
| Columbia Township PAG045168 Bradford County | | Russell Dibble R. R. 2, Box 26 Columbia Crossroads, PA 16914 | Unnamed tributa North Branch Su Creek TSF | |
| Freehold Township Warren County | PAG048935 | Gary D. Snook R. R. 1, Box 90 Sugar Grove, PA 16350 | Unnamed tributa Little Brokenstra Creek | ary of NWRO Water aw Management 230 Chestnut Street Meadville, PA 16335-3481 (814) 332-6942 |
| General Permit Type— | -PAG-5 | | | |
| Facility Location and Municipality | Permit No. | Applicant Name and Address | Receiving Water/Use | <i>Contact Office and Telephone No.</i> |
| Cranberry Township Butler County | PAG058315 | Cranberry Township 2525 Rochester Road Cranberry Township, PA 16066 | Unnamed tributa Brush Creek 20-C | ary to NWRO Water Management 230 Chestnut Street Meadville, PA 16335-3481 (814) 332-6942 |
| General Permit Type— | -PAG-7 | | | |
| Facility Location and Municipality | Permit No | o. Applicant Nam | e and Address | Contact Office and Telephone No. |
| Springettsbury Township York County | o PAG07350 | 03 Springettsbury WWTF 1501 Mt. Zion F York, PA 17402 | Rd. | SCRO 909 Elmerton Avenue Harrisburg, PA 17110-8200 (717) 705-4707 |
| General Permit Type— | -PAG-8 | | | |
| Facility Location and Municipality | Permit No | o. Applicant Nam | e and Address | Contact Office and Telephone No. |
| Vanport Township Beaver County | PAG08611 | 13 Vanport Townsl Authority WWT 285 River Aven Vanport, PA 150 | [P] ue | Southwest Regional Office Water Management Program Manager 400 Waterfront Drive Pittsburgh, PA 15222-4745 (412) 442-4000 |

| General Permit Typ | e—PAG-8 (SSN) | | | | | |
|---|--|-----------------------|---|------------------------|-----------|--|
| Facility Location and Municipality | Permit No. | Applicant and Addi | | Site Name and Locat | | Contact Office and Telephone No. |
| Upper Macungie, Lower Macungie and Longswamp Townships Lehigh and Berks Counties | PAG083501 PAG070003 PAG080008 PAG080003 PAG083502 PAG083522 PAG083542 PAG083551 PAG080006 PAG083201 PAG082201 PAG082203 PAG083515 PAG083515 PAG083517 PAG083517 PAG083517 PAG083518 PAG083518 PAG083518 | 1605 Doo P. O. Box | | Daniel Hu Farm No. | | NERO 2 Public Square Wilkes-Barre, PA 18711 (570) 826-2511 |
| General Permit Typ | e—PAG-9 | | | | | |
| Facility Location and County/Municipality | Perm | it No. | Applicant Name and | Address | Contact O | office and Telephone No. |
| Kutztown Borough Berks County | PAG | 93517 | Fisher Sanitary Serv 482 E. Main St. Kutztown, PA 19530 | ice Inc. | | rton Avenue g, PA 17110-8200 4707 |
| Montgomery Townshij Franklin County | D PAG | 93522 | Carl Gipe Septic Tan 8014 Corner Road Mercersburg, PA 172 | 0 | | rton Avenue g, PA 17110-8200 4707 |

General Permit Type—PAG-13

Northeast Region: Water Management Program Manager, 2 Public Square, Wilkes-Barre, PA 18711-0790.

| NPDES Permit No. | Applicant Name and Address | County | Municipality | Receiving Water/Use | Department Protocol (Y/N) |
|---------------------|--|--------|--------------------------------|---|---------------------------------|
| PAG132215 | North Whitehall Township 3256 Levans Road Coplay, PA 18037 | Lehigh | North Whitehall Township | Rockdale Creek CWF Fells Creek CWF Spring Creek CWF Coplay Creek CWF Jordan Creek TSF, MF Lehigh River WWF | Y |

Northwest Region: Water Management Program Manager, 230 Chestnut Street, Meadville, PA 16335-3481.

| NPDES Permit No. | Applicant Name and Address | County | Municipality | Department Protocol (Y/N) |
|---------------------|--|----------|------------------|---------------------------------|
| PAG138309 | Ellport Borough 313 Burns Avenue Ellwood City, PA 16117-3910 | Lawrence | Ellport Borough | Y |
| PAG138327 | Valencia Borough 2031 Three Degree Road Valencia, PA 16059 | Butler | Valencia Borough | Y |

PUBLIC WATER SUPPLY (PWS) PERMITS

The Department of Environmental Protection has taken the following actions on applications received under the Safe Drinking Water Act for the construction, substantial modification or operation of a public water system.

Persons aggrieved by an action may appeal, under section 4 of the Environmental Hearing Board Act (35 P. S. § 7514) and 2 Pa.C.S. §§ 501-508 and 701-704 (relating to the Administrative Agency Law), to the Environmental Hearing Board, Second Floor, Rachel Carson State Office Building, 400 Market Street, P. O. Box 8457, Harrisburg, PA 17105-8457, (717) 787-3483. TDD users may contact the Environmental Hearing Board (Board) through the Pennsylvania Relay Service, (800) 654-5984. Appeals must be filed with the Board within 30 days of publication of this notice in the Pennsylvania Bulletin, unless the appropriate statute provides a different time period. Copies of the appeal form and the Board's rules of practice and procedure may be obtained from the Board. The appeal form and the Board's rules of practice and procedure are also available in Braille or on audiotape from the Secretary of the Board at (717) 787-3483. This paragraph does not, in and of itself, create any right of appeal beyond that permitted by applicable statutes and decision law.

For individuals who wish to challenge an action, appeals must reach the Board within 30 days. A lawyer is not needed to file an appeal with the Board.

Important legal rights are at stake, however, so individuals should show this notice to a lawyer at once. Persons who cannot afford a lawyer may qualify for free pro bono representation. Call the Secretary to the Board at (717) 787-3483 for more information.

SAFE DRINKING WATER

Actions taken under the Pennsylvania Safe Drinking Water Act (35 P. S. §§ 721.1—721.17).

Northeast Region: Water Supply Management Program Manager, 2 Public Square, Wilkes-Barre, PA 18711-0790.

Operations Permit issued to **Escape Property Owners Association**, P. O. Box 282, Greentown, PA 18426, PWS ID 2520036, Greene and Palmyra Townships, **Pike County** on November 25, 2003, for the operation of facilities approved under Construction Permit No. 5201502.

Operations Permit issued to **Birchwood Park**, HCR 1, Box 567, Brodheadsville, PA 18322, PWS ID 2450008, Ross Township, **Monroe County** on November 26, 2003, for the operation of facilities approved under Construction Permit No. 4589527.

Operations Permit issued to **Azure Blue Water Co., Inc.**, 310 Stoke Park Road, Bethlehem, PA 18017, PWS ID 3486442, Hanover Township, **Northampton County** on November 26, 2003, for the operation of facilities approved under Construction Permit N/A.

Operations Permit issued to **Pennsylvania Suburban Water Company**, 762 West Lancaster Avenue, Bryn Mawr, PA 19010-3487, PWS ID 2400125, Kingston Township, **Luzerne County** on December 2, 2003, for the operation of facilities approved under Construction Permit Nos. 4090519, 4091501 and Minor Amendment. Northcentral Region: Water Supply Management Program Manager, 208 West Third Street, Williamsport, PA 17701.

Permit No. Minor Amendment—Construction. Public Water Supply.

| Applicant | Walker Township Water Association David Foreman, President P. O. Box 160 Mingoville, PA 16856 |
|-----------------------------------|---|
| Township | Walker |
| County | Centre |
| Type of Facility | PWS—Rehabilitation of well no. 2. |
| Consulting Engineer | Uni-Tec Consulting Engineers, Inc. 2007 Cato Avenue State College, PA 16801 |
| Permit to Construct | December 5, 2003 |
| Permit No. 1403 Supply. | 503—Construction. Public Water |
| Applicant | Spring Township Water |
| | Authority Richard J. Payne, Chairperson 1309 Blanchard Street Bellefonte, PA 16823 |
| Township | Richard J. Payne, Chairperson 1309 Blanchard Street |
| Township County | Richard J. Payne, Chairperson 1309 Blanchard Street Bellefonte, PA 16823 |
| | Richard J. Payne, Chairperson 1309 Blanchard Street Bellefonte, PA 16823 Spring |
| County | Richard J. Payne, Chairperson 1309 Blanchard Street Bellefonte, PA 16823 Spring Centre PWS—Construction of a booster pump station, water transmission lines and installation of membrane liner and cover in the |

Southwest Region: Water Supply Management Program Manager, 400 Waterfront Drive, Pittsburgh, PA 15222-4745.

Permit No. 6303501, Public Water Supply.

| | 11 5 |
|-------------------------------|--|
| Applicant | Authority of the Borough of Charleroi 3 McKean Avenue P. O. Box 211 Chaleroi, PA 15022 |
| Borough or Township | Chaleroi Borough |
| County | Washington |
| Type of Facility | Water treatment plant |
| Consulting Engineer | Chester Engineers 441 Smithfield Street Pittsburgh, PA 15222 |
| Permit to Construct Issued | November 18, 2003 |

Operations Permit issued to **Hampton Township Municipal Authority**, 3101 McCully Road, Allison Park, PA 15101, PWS ID 5020061, Hampton Township, **Allegheny County** on November 18, 2003, for the operation of facilities approved under Construction Permit No. 8589-A2.

Operations Permit issued to **Hooversville Borough**, Box 176, Hooversville, PA 15936, PWS ID 4560037, Hooversville Borough, **Somerset County** on November 18, 2003, for the operation of facilities approved under Construction Permit No. 5677503-A2.

Operations Permit issued to **Pennsylvania American Water Company**, 800 West Hersheypark Drive, Hershey, PA 17033, PWS ID 5320025, White Township, **Indiana County** on November 26, 2003, for the operation of facilities approved under Construction Permit No. 3202502.

Operations Permit issued to **Beaver County Commissioners**, 810 Third Street, Beaver, PA 15009-2196, PWS ID 5040088, Aliquippa and Hopewell, **Beaver County** on November 25, 2003, for the operation of facilities approved under Construction Permit No. 0499503.

Northwest Region: Water Supply Management Program Manager, 230 Chestnut Street, Meadville, PA 16335-3481.

Permit No. 6102501, Public Water Supply.

| Permit No. 610250 | 1, Public Water Supply. |
|-------------------------------|---|
| Applicant | Barkeyville Municipal Authority 1610 Barkeyville Road Grove City, PA 16127-7904 |
| Borough or Township | Barkeyville Borough |
| County | Venango |
| Type of Facility | PWS—Improvements to existing water treatment plant including a new treatment building to house new iron and manganese treatment units, softening units and MIOX disinfection unit. |
| Consulting Engineer | Joseph P. Pacchioni, P. E. Hickory Engineering, Inc. 3755 East State Street Hermitage, PA 16148 |
| Permit to Construct Issued | December 2, 2003 |
| Permit No. 610350 | 1, Public Water Supply. |
| Applicant | Barkeyville Municipal Authority 1610 Barkeyville Road Grove City, PA 16127-7904 |
| Borough or Township | Barkeyville Borough |
| County | Venango |
| Type of Facility | PWS—Construction of new well no. 1 as the main source of supply for existing water system. |
| Consulting Engineer | Joseph P. Pacchioni, P. E. Hickory Engineering Inc. 3755 East State Street Hermitage, PA 16148 |

Permit to Construct December 2, 2003 Issued

STORMWATER MANAGEMENT

Action on plans submitted under the Storm Water Management Act (32 P. S. §§ 680.1—680.17)

Bureau of Watershed Management, P. O. Box 8555, Harrisburg, PA 17105-8555. **Plan No. 072:28, Conococheague Creek Stormwater Management Plan**, as submitted by **Franklin County**, was approved on November 10, 2003.

HAZARDOUS SITES CLEANUP UNDER THE ACT OF OCTOBER 18, 1988

Notice of Proposed Interim Response

Raymark Industries, Inc. Lower Mill Landfill Site, Manheim Township, Lancaster County

The Department of Environmental Protection (Department), under the Hazardous Sites Cleanup Act (HSCA) (35 P. S. §§ 6020.102—6020.1303), is proposing an interim response at the Raymark Industries, Inc. (Raymark) Lower Mill Landfill (landfill), Manheim Borough, Lancaster County.

The former 92-acre Raymark property is in the southeast portion of Manheim Borough, Lancaster County (USGS Manheim, PA Quadrangle map: North 40° 09' 29" latitude and West 76° 24' 34" longitude). This property can be found by measuring 6 1/2 inches north and 2 1/2 inches west of the southeastern corner of the map.

The 4.7-acre landfill is at the southern and southeastern borders of the Raymark property. This former disposal area (Site) comprises approximately 1.9 acres of the landfill area. The Site consists of a former in-filled lagoon and adjacent railroad right-of-way where waste and contaminated soil were placed. The Site is bordered to the north by the Norfolk Southern Railway Company and Pennsylvania Lines LLC right-of-way, to the west by Chickies Creek, to the east by Doe Run (tributary of Chickies Creek) and to the south by the confluence of Chickies Creek and Doe Run.

Prior to 1900, the Site was farmland. Plant operations began in 1908. These operations produced dry clutch brake linings or pads and other specialized friction products. The plant has produced these products throughout its history. All manufacturing operations were phased out during the 1990s. The Site was originally used as a settling basin/lagoon. Currently, this area contains lead and asbestos contaminated soil and solid waste with lead and asbestos content.

The Department proposes an interim response at this Site to protect public health and safety or the environment. This determination is based on the actual and potential human exposure to hazardous substances via inhalation, ingestion and dermal contact.

The Department is considering three alternatives: (1) No action, which allows the hazardous substances and contaminants to remain in place without modification. (2) Excavation of contaminated soil and waste from the railroad right-of-way with onsite disposal on the existing landfill, adding a 2-foot protective soil cover to the landfill area, institutional controls to prevent intrusive activities in the landfill area and routine groundwater monitoring. (3) Excavation of contaminated soil from the railroad right-of-way, removal of 2 feet of waste from the landfill area with off-site disposal, adding a 2-foot protective soil cover to the landfill area assuming original elevations and institutional controls and routine groundwater monitoring.

The Department is providing this notice under sections 505(b) and 506(b) of the HSCA (35 P. S. §§ 6020.505(b) and 6020.506(b)) and the publication of this notice starts

PENNSYLVANIA BULLETIN, VOL. 33, NO. 51, DECEMBER 20, 2003

the administrative record period under the HSCA. The Administrative Record, which contains information about the Site and supports the Department's decision to perform this action at the Site, is available for public review and comment. The Administrative Record can be examined from 8 a.m. to 4 p.m. at the Department's Southcentral Regional Office, 909 Elmerton Avenue, Harrisburg, PA 17110 by contacting Barbara Faletti, (717) 705-4864. It can also be reviewed at the Manheim Borough Municipal Building, 15 East High Street, Manheim, PA 17545 from 8 a.m. to 4 p.m. by contacting Trudi Golden or Rob Stoner, (717) 665-2461.

The Administrative Record will be open for comment from the date of publication of this notice in the *Pennsylvania Bulletin* and will remain open for 90 days. Persons may submit written comments regarding this action to the Department before March 20, 2004, by mailing them to Richard Morgan, 909 Elmerton Avenue, Harrisburg, PA 17110-8200.

The public will have an opportunity to present oral comments regarding the proposed action at a public hearing. The hearing has been scheduled for February 4, 2004, at 7 p.m. at the Manheim Central Middle School Auditorium, 123 East Gramby Street, Manheim, PA. The entrance to the auditorium is off Hazel Street. Persons wishing to present formal oral comment at the hearing should register before 4 p.m. on January 30, 2004, by calling Sandra Roderick, (717) 705-4931. An informational meeting will be held following the hearing.

Persons with a disability who wish to attend the hearing and require an auxiliary aid, service or other accommodation to participate in the proceedings should call Sandra Roderick at the previous number or through the Pennsylvania AT&T Relay Service at (800) 654-5984 (TDD) to discuss how the Department may accommodate their needs.

Notice of Proposed Interim Response

Boldan-Davis Site, Penn Township, Westmoreland County

The Department, under the HSCA, is proposing an interim response at the Boldan-Davis Site (Site), Penn Township, Westmoreland County. The Site is adjacent to Bolen Lane, approximately 0.25 mile south of Route 130. The Site consists of an area on the Davis and Blaine properties that contains an unknown quantity of buried and partially buried drums.

The Department has recently completed an investigation of the Site and is currently conducting an interim response at the Boldan Landfill Site (landfill), which is immediately adjacent to the south of the Site. William Bolen, the original owner and operator of the landfill, also owned the Site. William Bolen began operating an unpermitted landfill in 1958 that apparently included the landfill as well as the Site. Prior to waste disposal, the Site was used for coal strip mining. It appears that waste was deposited in pits left from the mining operation. The Site is currently used for residential purposes.

During the investigation, it was determined that waste is buried in a semicircle area at the base of the large hill on the Site. The buried waste portion of the Site is approximately 0.5 acre in size and contains pockets of industrial wastes including numerous 55-gallon drums and various amounts of debris. Samples collected during the investigation indicated the presence of hazardous substances in Site soil, groundwater and waste materials. The buried drums are in various states of deterioration. Continued deterioration of the buried drums will lead to a larger release of hazardous substances and a more extensive clean up. Several drums are also exposed at the surface presenting a direct contact threat. The current Site conditions present a substantial danger to the public health and the environment.

The Department considered several alternatives at the Site, including: no action; securing of the site; and removal and disposal of the hazardous substances at the Site. The Department determined that removal and disposal of the hazardous substances was the appropriate course of action. This alternative was selected because it complied with all applicable laws and regulations and was determined to be the most environmentally sound procedure for the Site.

Fieldwork for the prompt interim response to remove and dispose of the waste at the Site is anticipated to begin in early January 2004. All hazardous materials at the Site will be removed and properly disposed. The Department, following the public hearing and comment period, will complete a Statement of Decision and Response to Comments.

This notice is being provided under sections 505(b) and 506(b) of the HSCA. The administrative record contains the information that forms the basis and documents the selection of this response action is available for public review and comment at the Department's Southwest Regional Office in Pittsburgh and is available for review Monday through Friday from 8 a.m. to 4 p.m.

The administrative record will be open for comment from December 20, 2003, until March 20, 2004. Persons may submit written comments into the record during this time only by sending them to Kevin Halloran, Environmental Cleanup Program, 400 Waterfront Drive, Pittsburgh, PA 15222 or by delivering them to the Southwest Regional Office in person.

Persons with a disability who wish to attend the hearing and requite auxiliary aid, service or other accommodations to participate in the proceedings should contact Betsy Mallison, (412) 442-4182 or Helen Humphreys Short, (412) 442-4183 or the Pennsylvania AT&T Relay Service at (800) 654-5984 (TDD) to discuss how the Department may accommodate their needs.

In addition, persons may present oral comments, for inclusion in the administrative record, at a public hearing. The Department has scheduled a hearing on January 26, 2004, at 6:30 p.m. in the Harrison Room, 1010 Mill Street, Harrison City, PA 15636. Persons wishing to present comments must register with Helen Humphreys Short, 400 Waterfront Drive, Pittsburgh, PA 15222. If no person registers to present oral comments by the previous date, the hearing will not be held. Persons interested in finding out if anyone has registered and if the hearing will be held should contact Helen Humphreys Short.

Persons with a disability who wish to attend the hearing and require auxiliary aid, service or other accommodations to participate in the proceedings should call Helen Humphreys Short at the previous number or through the Pennsylvania AT&T Relay Service at (800) 654-5984 (TDD) to discuss how the Department may accommodate their needs.

LAND RECYCLING AND ENVIRONMENTAL REMEDIATION

UNDER ACT 2, 1995

PREAMBLE 2

The following plans and reports were submitted under the Land Recycling and Environmental Remediation Standards Act (35 P. S. §§ 6026.101— 6026.908).

Provisions of Chapter 3 of the Land Recycling and Environmental Remediation Standards Act (act) require the Department of Environmental Protection (Department) to publish in the Pennsylvania Bulletin a notice of submission of plans and reports. A final report is submitted to document cleanup of a release of a regulated substance at a site to one of the act's remediation standards. A final report provides a description of the site investigation to characterize the nature and extent of contaminants in environmental media, the basis for selecting the environmental media of concern, documentation supporting the selection of residential or nonresidential exposure factors, a description of the remediation performed and summaries of sampling analytical results which demonstrate that remediation has attained the cleanup standard selected. Submission of plans and reports, other than the final report, shall also be published in the Pennsylvania Bulletin. These include the remedial investigation report, risk assessment report and cleanup plan for a site-specific standard remediation. A remedial investigation report includes conclusions from the site investigation, concentration of regulated substances in environmental media; benefits of refuse of the property and, in some circumstances, a fate and transport analysis If required, a risk assessment report describes potential adverse effects caused by the presence of regulated substances. If required, a cleanup plan evaluates the abilities of potential remedies to achieve remedy requirements.

For further information concerning plans or reports, contact the Environmental Cleanup Program Manager in the Department regional office after which the notice of receipt of plans or reports appears. If information concerning plans or reports is required in an alternative form, contact the Community Relations Coordinator at the appropriate regional office. TDD users may telephone the Department through the AT&T Relay Service at (800) 654-5984.

The Department has received the following plans and reports:

Southeast Region: Environmental Cleanup Program Manager, Lee Park, Suite 6010, 555 North Lane, Conshohocken, PA 19428.

10 Union Avenue, Lower Merion Township, **Montgomery County**. Samuel J. Kucia, Environmental Consulting Inc., 500 E. Washington St., Norristown, PA 19401, on behalf of Fred Weitzman, President, 10 Union Ave. Associates, LP and Wynnewood Development Inc., 33 Rock Hill Rd., Bala Cynwyd, PA 19004, has submitted a Final Report concerning remediation of site soil contaminated with fuel oil no. 2. The report is intended to document remediation of the site to meet the Statewide Health Standard.

Mancill Mill Road Site, Upper Merion Township, **Montgomery County**. Matthew D. Williams, Advantage Engineering, 20 S. 36th St., Camp Hill, PA 17011, has submitted a Remedial Investigation Report concerning remediation of site soil contaminated with asbestos.

Spring Mill Development Inc., Plymouth Township, **Montgomery County**. Michael Christie, P. G., Penn E & R, Inc., 2755 Bergey Rd., Hatfield, PA 19440, has submitted a Final Report concerning remediation of site soil contaminated with lead, heavy metals, pesticides, solvents, BTEX, PHC and PAH. The report is intended to document remediation of the site to meet Site-Specific Standards.

Simpson Mid-Town, City of Philadelphia, **Philadelphia County**. Richard A. Pellissier, Accredited Environmental Technologies, Inc., 28 N. Pennell Rd., Media, PA 19063, on behalf of Simpson Mid-Town, Rev. David Powell, 150 Monument Rd., Suite 405, Bala Cynwyd, PA 19004, has submitted a Remedial Investigation/Final Report concerning remediation of site soil contaminated with lead. The report is intended to document remediation of the site to meet Site-Specific Standards.

Northcentral Region: Environmental Cleanup Program Manager, 208 West Third Street, Williamsport, PA 17701.

Ocker's Fuel Oil, Inc., Loyalsock Township, **Lycoming County**. Converse Consultants, on behalf of Robert Ocker, 1 Woodbryn Drive, Williamsport, PA 17701, has submitted a Final Report concerning site soil and groundwater contaminated with BTEX and PHCs. This Final Report is intended to demonstrate remediation of this site to meet the Site-Specific Standard.

SMS Sutton, Bellefonte Borough, **Centre County**. Chambers Environmental Group, Inc., on behalf of SMS Eumoco, Inc., 234 South Potter Street, Bellefonte, PA 16823, has submitted a Remedial Investigation Report and Risk Assessment Report concerning soil and groundwater contaminated with lead and inorganics. These reports have been submitted in partial fulfillment of the Site-Specific Standard. See additional information in the Actions section of this *Pennsylvania Bulletin*.

Mifflinburg Area School District Bus Barn, Mifflinburg Borough, **Union County**. Molesevich Environmental on behalf of Mifflinburg Area School District, 178 Maple Street, P. O. Box 285, Mifflinburg, PA 17844 has submitted Remedial Investigation Report and a Final Report concerning soil and groundwater contaminated with diesel fuel, leaded gasoline and unleaded gasoline. This combined submission is intended to demonstrate remediation of this site to meet the Site-Specific Standard.

LAND RECYCLING AND ENVIRONMENTAL REMEDIATION

UNDER ACT 2, 1995

PREAMBLE 3

The Department has taken action on the following plans and reports under the Land Recycling and Environmental Remediation Standards Act (35 P. S. §§ 6026.101—6026.908).

Provisions of 25 Pa. Code § 250.8 and the administration of the Land Recycling and Environmental Remedia-

tion Standards Act (act) require the Department of Environmental Protection (Department) to publish in the Pennsylvania Bulletin a notice of its final actions on plans and reports. A final report is submitted to document cleanup of a release of a regulated substance at a site to one of the remediation standards of the act. A final report provides a description of the site investigation to characterize the nature and extent of contaminants in environmental media, the basis of selecting the environmental media of concern, documentation supporting the selection of residential or nonresidential exposure factors, a description of the remediation performed and summaries of sampling methodology and analytical results which demonstrate that the remediation has attained the cleanup standard selected. Plans and reports required by provisions of the act for compliance with selection of remediation to a Site-Specific Standard, in addition to a final report, include a remedial investigation report, risk assessment report and cleanup plan. A remedial investigation report includes conclusions from the site investigation, concentration of regulated substances in environmental media, benefits of refuse of the property and, in some circumstances, a fate and transport analysis If required, a risk assessment report describes potential adverse effects caused by the presence of regulated substances. If required, a cleanup plan evaluates the abilities of potential remedies to achieve remedy requirements. A work plan for conducting a baseline remedial investigation is required by provisions of the act for compliance with selection of a special industrial area remediation. The baseline remedial investigation, based on the work plan, is compiled into the baseline environmental report to establish a reference point to show existing contamination, describe proposed remediation to be done and include a description of existing or potential public benefits of the use or reuse of the property. The Department may approve or disapprove plans and reports submitted. This notice provides the Department's decision and, if relevant, the basis for disapproval.

For further information concerning the plans and reports, contact the environmental cleanup program manager in the Department regional office after which the notice of the plan or report appears. If information concerning a final report is required in an alternative form, contact the community relations coordinator at the appropriate regional office. TDD users may telephone the Department through the AT&T Relay Service at (800) 654-5984.

The Department has received the following plans and reports:

Southeast Region: Environmental Cleanup Program Manager, Lee Park, Suite 6010, 555 North Lane, Conshohocken, PA 19428.

Former Cartex Site, Doylestown Borough, **Bucks County**. Kevin J. David, P. E., Pennoni Associates, Inc., 3001 Market St., Philadelphia, PA 19104-2897, on behalf of Catherine M. Ward, Esq., Attorney for Owner, 160 Veterans Lane, Doylestown, PA 18901, has submitted a Final Report concerning the remediation of site soil and groundwater contaminated with chlorinated solvents. The Final Report demonstrated attainment of the Statewide Health Standard and was approved by the Department on November 19, 2003.

Northeast Region: Joseph A. Brogna, Environmental Cleanup Program Manager, 2 Public Square, Wilkes-Barre, PA 18711-0790, (570) 826-2511. **The Preserve at College Hill Tract**, Forks Township, **Northampton County**. David B. Farrington, P. G., President, Walter B. Satterthwaite Associates, Inc. has submitted a combined Remedial Investigation Report and Cleanup Plan (on behalf of the property owners, John and Constance Panovec, Mitman Road, Easton, PA 18040 and the remediator, Jack Calahan, Jack Calahan, Inc., P. O. Box 1511, Bethlehem, PA 18016) concerning the characterization and remediation of soils found or suspected of being contaminated with lead, arsenic and/or other inorganics. The reports were submitted in partial fulfillment of a combination of the Statewide Health and Site-Specific Standards and were approved on November 14, 2003.

Giant Foodstore No. 313—Lehigh Shopping Center, City of Bethlehem, **Lehigh County**. Michael Tarormina, Project Manager, Kroll, Inc., 29 Winter Street, 5th Floor, Boston, MA 02108 submitted a Final Report (on behalf of Heritage SPE, LLC, 535 Boylston Street, Boston, MA 02116) concerning the remediation of soils found or suspected to have been contaminated with leaded gasoline constituents as the result of historic land use. The report documented attainment of the Statewide Health Standard and was approved on November 25, 2003.

Northcentral Region: Environmental Cleanup Program Manager, 208 West Third Street, Williamsport, PA 17701.

Loyal Plaza, Loyalsock Township, **Lycoming County**. Civil & Environmental Consultants, Inc., on behalf of Loyal Plaza Venture, L. P., 20 South Third Street, Columbus, OH 43215, has submitted a Remedial Investigation Report concerning soil, groundwater and surface water contaminated with solvents. This submission was made in partial fulfillment of the Site-Specific Standard. This report was approved by the Department on November 25, 2003.

SMS Sutton, Bellefonte Borough, **Centre County**. Chambers Environmental Group, Inc., on behalf of SMS Eumoco, Inc., 234 South Potter Street, Bellefonte, PA 16823, has submitted a Remedial Investigation Report and Risk Assessment Report concerning soil and groundwater contaminated with lead and inorganics. These reports have been submitted in partial fulfillment of the Site-Specific Standard. The Department approved these reports December 5, 2003. See additional information in the Actions section of this *Pennsylvania Bulletin*.

HAZARDOUS WASTE TRANSPORTER LICENSE

Actions on applications for Hazardous Waste Transporter License received under the Solid Waste Management Act (35 P. S. §§ 6018.101–6018.1003) and regulations to transport hazardous waste.

Central Office: Bureau of Land Recycling and Waste Management, Division of Hazardous Waste Management, P. O. Box 8471, Harrisburg, PA 17105-8471.

Hazardous Waste Transporter License Issued

AEG Environmental Products & Services, P. O. Box 286, Westminster, MD 21158. License No. PA-AH 0701. Effective October 29, 2003.

Barnett Transportation, Inc., P. O. Box 2385, Tuscaloosa, AL 35403. License No. PA-AH 0700. Effective October, 28, 2003.

Hazardous Waste Transporter License Renewed

Auchter Industrial Vac. Service, Inc., 4801 South Wood Avenue, Linden, NJ 07036. License No. PA-AH 0444. Effective November 20, 2003.

Casie Ecology Oil Salvage, Inc., P. O. Box 92, Franklinville, NJ 08322. License No. PA-AH 0307. Effective November 4, 2003.

Chemical Analytics, Inc., 29959 Beverly, Romulus, MI 48174. License No. PA-AH 0584. Effective December 8, 2003.

Environmental Industrial Services Corp., 200 Oak Grove Road, Swedesboro, NJ 08085. License No. PA-AH 0457. Effective December 8, 2003.

Fortress Trucking Limited, 4230 Fountain Street North, Cambridge, ON N3H 4R7. License No. PA-AH 0512. Effective November 4, 2003.

Frank's Vacuum Truck Service, Inc., 4500 Royal Avenue, Niagara Falls, NY 14303. License No. PA-AH 0331. Effective November 20, 2003.

McCutcheon Enterprises, Inc., 250 Park Road, Apollo, PA 15613-8730. License No. PA-AH 0130. Effective November 17, 2003.

Onyx Industrial Services, Inc., 6151 Executive Boulevard, Huber Heights, OH 45424. License No. PA-AH 0583. Effective October 23, 2003.

S-J Transportation, P. O. Box 169, Woodstown, NJ 08098. License No. PA-AH 015. Effective November 17, 2003.

Superior Carriers, Inc., 2122 York Road, Suite 150, Oak Brook, IL 60523. License No. PA-AH 0686. Effective October 28, 2003.

Von Roll America, Inc., 1250 St. George Street, East Liverpool, OH 43920. License No. PA-AH 0644. Effective December 5, 2003.

INFECTIOUS AND CHEMOTHERAPEUTIC WASTE TRANSPORTER LICENSE

Actions on applications for Infectious and Chemotherapeutic Waste Transporter License received under the Solid Waste Management Act (35 P. S. §§ 6018.101—6018.1003), the act of July 13, 1988 (P. L. 525, No. 93) (35 P. S. §§ 6019.1—6019.6) and regulations to transport infectious and chemotherapeutic waste.

Central Office: Bureau of Land Recycling and Waste Management, Division of Hazardous Waste Management, P. O. Box 8471, Harrisburg, PA 17105-8471.

Infectious and Chemotherapeutic Waste Transporter License Renewed

Geisinger System Services, 100 North Academy Avenue, Danville, PA 17822. License No. PA-HC 0141. Effective November 5, 2003.

Genesis Environmental, Ltd., 380 Locust Street, McKeesport, PA 15132. License No. PA-HC 0203. Effective November 5, 2003.

JPS Equipment Company, P. O. Box 788, Edgemont, PA 19028. License No. PA-HC 0142. Effective October 22, 2003.

Sanford Motors, Inc., 1307 South Pennsylvania Avenue, Morrisville, PA 19067-1275. License No. PA-HC 0122. Effective October 29, 2003.

University of Pittsburgh, 2700 O'Hara Street, B-50 Benedum Hall, Pittsburgh, PA 15261. License No. PA-HC 0183. Effective November 5, 2003.

RESIDUAL WASTE GENERAL PERMITS

Permits Reissued under the Solid Waste Management Act (35 P. S. §§ 6018.101—6018.1003), the Municipal Waste Planning, Recycling and Waste Reduction Act (53 P. S. §§ 4000.101—4000.1904) and residual waste regulations for a general permit to operate residual waste processing facilities and the beneficial use of residual waste other than coal ash.

Central Office: Division of Municipal and Residual Waste, Rachel Carson State Office Building, 14th Floor, 400 Market Street, Harrisburg, PA 17105-8472.

General Permit No. WMGR027M034. HRI, Inc., 1750 West College Avenue, State College, PA 16801-2719. General Permit No. WMGR027M034 was originally issued to Leslie L. Whitaker & Son, Inc., Box 306, Windber, PA 15963 for the beneficial use of hot-mix asphalt (HMA) plant residues consisting of baghouse fines and scrubber pond precipitates, generated at Johnstown HMA Plant in Richland Township, **Cambria County** as an aggregate in roadway construction or as an ingredient or component in cement or asphalt products.

Based on a notification of a change of ownership, the beneficial use of baghouse fines and scrubber pond precipitates produced at this plant is now under the ownership and management of HRI, Inc. Notice is given of the reissuance of General Permit No. WMGR027M034 granting HRI, Inc. the beneficial use of baghouse fines and scrubber pond precipitates generated at the plant as specified in the general permit. Central Office approved the reissuance of this general permit on December 5, 2003.

General Permit No. WMGR028M034. HRI, Inc., 1750 West College, Avenue, State College, PA 16801-2719. General Permit No. WMGR028M034 was originally issued to Whitaker Roads Corporation, P. O. Box 5657, Johnstown, PA 15904 for the beneficial use of baghouse fines and scrubber pond precipitates, generated at Johnstown HMA Plant in Richland Township, **Cambria County** as soil additive or soil amendment.

Based on a notification of a change of ownership, the beneficial use of baghouse fines and scrubber pond precipitates produced at this plant is now under the ownership and management of HRI, Inc. Notice is given of the reissuance of General Permit No. WMGR028M034 granting HRI, Inc. the beneficial use of baghouse fines and scrubber pond precipitates generated at the plant as specified in the general permit. Central Office approved the reissuance of this general permit on December 5, 2003.

Persons interested in reviewing a general permit should contact Ronald C. Hassinger, Chief, General Permits and Beneficial Use Section, Division of Municipal and Residual waste, Bureau of Land Recycling and Waste Management, P. O. Box 8472, Harrisburg, PA 17105-8472, (717) 787-7381. TDD users may contact the Department through the Pennsylvania Relay Service, (800) 654-5984.

OPERATE WASTE PROCESSING OR DISPOSAL AREA OR SITE

Permits Issued under the Solid Waste Management Act (35 P. S. §§ 6018.101–6018.1003), the Municipal Waste Planning, Recycling and Waste Reduction Act (53 P. S. §§ 4000.101–4000.1904) and regulations to operate solid waste processing or disposal area or site.

Northeast Region: Regional Solid Waste Manager, 2 Public Square, Wilkes-Barre, PA 18711-0790.

Permit No. 101308, Waste Management—Allentown Transfer Station, Waste Management of Pennsylvania, Inc., 2710 Golden Key Road, Kutztown, PA 19530. A Major Permit Modification approving the Radiation Protection Action Plan for radioactivity monitoring at this municipal waste transfer and material recovery facility in Weisenberg Township, Lehigh County. The permit was issued in the Regional Office on September 16, 2003. This permit does not authorize any other changes to the facility's construction or operations.

Permits issued under the Solid Waste Management Act, the Municipal Waste Planning, Recycling and Waste Reduction Act and regulations to operate solid waste processing or disposal area or site.

Northcentral Region: Regional Solid Waste Manager, 208 West Third Street, Williamsport, PA 17701.

Permit No. 101102. Strawser Disposal Services Inc., P. O. Box 613, Lewisburg, PA 17837-0613, Union Township, **Union County**. The permit modification for the implementation of a Radiation Protection and Action Plan was issued by the Williamsport Regional Office on November 18, 2003.

Persons interested in reviewing the permit may contact John C. Hamilton, P. E., Facilities Manager, Williamsport Regional Office, 208 West Third Street, Suite 101, Williamsport, PA 17701, (570) 327-3653. TDD users may contact the Department through the Pennsylvania Relay Service, (800) 654-5984.

MUNICIPAL AND RESIDUAL WASTE TRANSPORTER AUTHORIZATION

Issued applications for Municipal and Residual Waste Transporter Interim Authorization received under the Waste Transportation Safety Act (27 Pa.C.S. §§ 6201–6209) and regulations to transport municipal or residual waste.

Central Office: Bureau of Land Recycling and Waste Management, Division of Municipal and Residual Waste, P. O. Box 8472, Harrisburg, PA 17105-8472.

Hapchuk, Inc., 226 Rankin Road, R. R. 2 Box 205, Washington, PA 15301-9714. Authorization No. WH5640. Effective December 4, 2003.

R. Dale Ziegler Inc., 2455 Overlook Lane, Harleysville, PA 19438. Authorization No. WH5641. Effective December 4, 2003.

Nickerson Construction, HC 60 Box 310, Blossburg, PA 16912. Authorization No. WH5642. Effective December 4, 2003.

Ira B. Jordan Construction, 7920 Route 118 Highway, Unityville, PA 17774. Authorization No. WH5643. Effective December 4, 2003.

Disposal Express LLC, 7167 Kit Kat Road, Elkridge, MD 21075. Authorization No. WH5644. Effective December 4, 2003.

Berkebile Bros., Inc., 280 D St., Johnstown, PA 15906. Authorization No. WH5645. Effective December 4, 2003.

Paul E. Nauman Trucking, R. R. 3 Box 3253, Cresco, PA 18326-9716. Authorization No. WH5646. Effective December 4, 2003.

CC Allis & Sons Inc., R. R. 3 Box 173, Wyalusing, PA 18853-9565. Authorization No. WH5647. Effective December 4, 2003.

D. C. Contractors, 56 Primrose Lane, Levittown, PA 19504. Authorization No. WH5648. Effective December 4, 2003.

Ciccone Construction Inc., R. R. 2 Box 2455, Honesdale, PA 18431. Authorization No. WH5649. Effective December 4, 2003.

Hempt Bros., Inc., P. O. Box 278, 205 Creek Road, Camp Hill, PA 17011-7418. Authorization No. WH5650. Effective December 4, 2003.

Raymond E. Ricard, 28 Cote Ave., Woonsocket, RI 02895. Authorization No. WH5652. Effective December 4, 2003.

K. A. Morgan, 26 Laurel Lane, Hollidaysburg, PA 16648. Authorization No. WH5634. Effective December 5, 2003.

Michael J. Greco, 411 East A St., Girardville, PA 17935. Authorization No. WH5635. Effective December 5, 2003.

Hometown Waste & Recycling Service Inc., 4 Shadowlawn Drive, Old Bridge, NJ 08857. Authorization No. WH5636. Effective December 5, 2003.

Polaco Truck Services, P. O. Box 2515, Elizabeth, NJ 07207-2515. Authorization No. WH5506. Effective December 8, 2003.

Werleys Truck Service & Sales, 2333 Golden Key Rd., Kutztown, PA 19530-8525. Authorization No. WH5568. Effective December 8, 2003.

Luciano G. Amador, 419 10th St., Apt. 2, Union City, NJ 07087. Authorization No. WH5573. Effective December 8, 2003.

THC Enterprises, 10641 Cordova Rd., Easton, MD 21601. Authorization No. WH5574. Effective December 8, 2003.

Teets Excavating, Inc., 878 Halston Rd., West Sunbury, PA 16061. Authorization No. WH5578. Effective December 8, 2003.

Ablaaz Corp., 90 West Chestnut St., Washington, PA 15301-4524. Authorization No. WH5579. Effective December 8, 2003.

Bowman Masonary, R. R. 1, Box 245, Clearfield, PA 16830. Authorization No. WH5583. Effective December 8, 2003.

David W. Stover, 227 Wood Corner Rd., Lititz, PA 17543. Authorization No. WH5592. Effective December 8, 2003.

Kenneth B. Irvine Jr., 290 E. Macada Road, Bethlehem, PA 18017. Authorization No. WH5594. Effective December 8, 2003.

6273

Scott R. Brown, 420 Park Plaza 2H, Fort Lee, NJ 07024. Authorization No. WH5595. Effective December 8, 2003.

Boa Construction Co., 425 Delaware Dr., Fort Washington, PA 19034-2703. Authorization No. WH5596. Effective December 8, 2003.

Vladimir Podprugin, 11052 Greiner P., Philadelphia, PA 19116. Authorization No. WH5597. Effective December 8, 2003.

Sajo Transport, Inc., 65 Central Ave., Kearny, NJ 07032. Authorization No. WH5598. Effective December 8, 2003.

R. T. Friday Construction, Inc., 3830 Reiniger Rd., Hatboro, PA 19040. Authorization No. WH5599. Effective December 8, 2003.

Dill Construction Co., Inc., 757 Lloyd Ave., P. O. Box 228, Latrobe, PA 15650-0472. Authorization No. WH5600. Effective December 8, 2003.

J. Carmona Trucking Co., 150 Washington Ave., Elizabeth, NJ 07202. Authorization No. WH5601. Effective December 8, 2003.

Allen S. Koontz, 213 Stillhouse Rd., Bedford, PA 15522. Authorization No. WH5604. Effective December 8, 2003.

Hal I. Backer, 603 Dreshertown Rd., Dresher, PA 19025. Authorization No. WH5607. Effective December 8, 2003.

Alfred J. Fry III, Inc., 902 Camaro Run, West Chester, PA 19380. Authorization No. WH5608. Effective December 8, 2003.

Kelly Systems, Inc., 1213 Paxton Church Rd., Harrisburg, PA 17110. Authorization No. WH5609. Effective December 8, 2003.

Novinger Group, Inc., P. O. Box 60186, Harrisburg, PA 17106. Authorization No. WH5610. Effective December 8, 2003.

Magee Transportation Services, Inc., 1622 NY State Rt. 414, Waterloo, NY 13165-8410. Authorization No. WH5611. Effective December 8, 2003.

William Schaffner, 13022 Leslie Rd., Meadville, PA 16335. Authorization No. WH5612. Effective December 8, 2003.

WDW Transport, Inc., 24 McCallister Pl., Irvington, NJ 07111. Authorization No. WH5613. Effective December 8, 2003.

Luis H. Patino-Galindo, 520 Columbia Ave., Hillside, NJ 07205-1926. Authorization No. WH5614. Effective December 8, 2003.

James M. Williams, P. O. Box 205, Morrisdale, PA 16858. Authorization No. WH5617. Effective December 8, 2003.

Innovation Strategy, Inc., P. O. Box 337, Meadowlands, PA 15347. Authorization No. WH5618. Effective December 8, 2003.

German Garcia, 36 A Rail Rd., Netcong, NJ 07857. Authorization No. WH5619. Effective December 8, 2003.

Jose M. Romo, 3300 Neshaminy Blvd. 1522, Bensalem, PA 19020. Authorization No. WH5621. Effective December 8, 2003.

C B F Contracting, Inc., P. O. Box 186, Sligo, PA 16255-0186. Authorization No. WH5622. Effective December 8, 2003.

Crenshaw Bros. Construction, 1273 E. 38 St., Erie, PA 16504. Authorization No. WH5623. Effective December 8, 2003.

Weaver Companies, Inc., 161 Spring Grove Rd., Goodville, PA 17528-0130. Authorization No. WH5624. Effective December 8, 2003.

W. T. Chase Trucking, R. R. 6, Box 6127, Honesdale, PA 18431. Authorization No. WH5625. Effective December 8, 2003.

Angel L. Santana, Apt. 1A, 136 West 168th St., Bronx, NY 10452. Authorization No. WH5628. Effective December 8, 2003.

Voluntarily terminated applications for Municipal and Residual Waste Transporter Interim Authorization received under the Waste Transportation Safety Act and regulations to transport municipal or residual waste.

Central Office: Bureau of Land Recycling and Waste Management, Division of Municipal and Residual Waste, P. O. Box 8472, Harrisburg, PA 17105-8472.

BCJ Trucking, Inc., 850 Frelinghysen Ave., Newark, NJ 07114. Authorization No. WH1541. Voluntarily terminated November 21, 2003.

Lehigh Valley Home Maintenance, 105 Mile Road, Easton, PA 18042. Authorization No. WH0521. Voluntarily terminated December 1, 2003.

York Nationalease, Inc., 2200 Monroe St., York, PA 17404. Authorization No. WH1484. Voluntarily terminated October 29, 2003.

AIR QUALITY

General Plan Approval and Operating Permit Usage Authorized under the Air Pollution Control Act (35 P. S. §§ 4001—4015) and 25 Pa. Code Chapter 127 to construct, modify, reactivate or operate air contamination sources and associated air cleaning devices.

Northeast Region: Air Quality Program, 2 Public Square, Wilkes-Barre, PA 18711-0790; Michael Safko, Facilities Permitting Chief, (570) 826-2531.

48-310-049GP: Alan A. Myers, LP (1805 Berks Road, P. O. Box 98, Worcester, PA 19490) on November 26, 2003, for construction and operation of a portable stone crushing plant and associated air cleaning device at their Eastern Industries Facility, 1000 Tatamy Road, Lower Nazareth Township, **Northampton County**.

Southcentral Region: Air Quality Program, 909 Elmerton Avenue, Harrisburg, PA 17110; Yasmin Neidlinger, Facilities Permitting Chief, (717) 705-4702.

GP3-28-03047: Valley Quarries, Inc. (P. O. Box J, Chambersburg, PA 17201) on December 3, 2003, authorized to operate a portable nonmetallic mineral processing plant under GP3 in Peters and St. Thomas Townships, **Franklin County**.

Northcentral Region: Air Quality Program, 208 West Third Street, Williamsport, PA 17701; David Aldenderfer, Program Manager, (570) 327-3637.

GP5-53-01: Pennsylvania General Energy Co., LLC (208 Liberty Street, Warren, PA 16365) on November 12, 2003, to authorize construction and operation of a 150-horsepower natural gas-fired reciprocating internal combustion compressor engine and associated catalytic con-

verter under the General Plan Approval and General Operating Permit for Natural Gas Production Facilities (BAQ-GPA/GP-5) at their Avery Run Site in Wharton Township, **Potter County**.

Plan Approvals Issued under the Air Pollution Control Act and regulations in 25 Pa. Code Chapter 127, Subchapter B regarding construction, modification and reactivation of air contamination sources and associated air cleaning devices.

Southeast Region: Air Quality Program, Lee Park, Suite 6010, 555 North Lane, Conshohocken, PA 19428; Thomas McGinley, New Source Review Chief, (610) 832-6242.

15-0027F: Johnson Matthey, Inc. (456 Devon Park Drive, Wayne, PA 19087) on December 4, 2003, for operation of two dust collectors in Tredyffrin Township, **Chester County**.

15-0026A: American Inks and Coatings Corp. (330 Pawling Road, Valley Forge, PA 19482) on December 4, 2003, for operation of building 6 mixing tanks in Schuyl-kill Township, **Chester County**.

15-0114: Action Manufacturing Co. (500 Bailey Crossroads Road, Atglen, PA 19310) on December 9, 2003, for operation of a thermal treatment unit in West Fallowfield Township, Chester County.

Southcentral Region: Air Quality Program, 909 Elmerton Avenue, Harrisburg, PA 17110; Ronald Davis, New Source Review Chief, (717) 705-4702.

67-03069A: H and H Castings, Inc. (4300 Lincoln Highway, York, PA 17406) on December 3, 2003, for construction of a no-bake molding line and a sand storage bin controlled by two fabric collectors and a bin vent filter at their aluminum foundry in Hellam Township, **York County**.

67-03078A: Snyder's of Hanover, Inc. (1350 York Street, Hanover, PA 17313-6917) on December 1, 2003, for construction of a pellet fryer controlled by an oil mist eliminator in Penn Township, **York County**.

Northcentral Region: Air Quality Program, 208 West Third Street, Williamsport, PA 17701; David Aldenderfer, Program Manager, (570) 327-3637.

49-00010A: Fleetwood Motor Homes of Pennsylvania, Inc. (Route 487, P. O. Drawer 5, Paxinos, PA 17860) on November 3, 2003, for construction of a recreational vehicle surface coating operation and associated air cleaning devices (two regenerative thermal oxidizers) in Ralpho Township, **Northumberland County**. The surface coating operation is subject to Subpart PPPP of the National Emission Standards for Hazardous Air Pollutants.

18-00016A: Pine Creek Veterinary Associates (P. O. Box 82, McElhattan, PA 17740) on November 4, 2003, for construction of an animal crematory incinerator in Pine Creek Township, **Clinton County**.

41-303-008A: Glenn O. Hawbaker, Inc. (711 East College Avenue, Bellefonte, PA 16823) on November 12, 2003, for construction of a 2,000-gallon oil storage tank, a 25,000-gallon oil storage tank, a natural gas-fired oil preheater and a recycled asphalt pavement screen and four associated feeders, four associated bins and five associated conveyors and for the modification of a drum mix asphalt concrete plant and associated air cleaning device (a fabric collector) by using no. 5 fuel oil, no. 6 fuel oil and reprocessed/recycled oil as fuel in the plant's drum burner in addition to the no. 2 fuel oil and natural gas the plant was previously authorized to burn in Loyalsock

Township, **Lycoming County**. The plant is subject to Subpart I and the 25,000-gallon oil storage tank to Subpart Kb of the Federal Standards of Performance is subject for New Stationary Sources.

Southwest Region: Air Quality Program, 400 Waterfront Drive, Pittsburgh, PA 15222-4745; William Charlton, New Source Review Chief, (412) 442-4174.

03-00062A: Freeport Terminals, Inc. (514 North Main Street, Butler, PA 16001) on November 26, 2003, for installation and operation of crushing operation at the Freeport Plant in Freeport Borough, **Armstrong County**.

Department of Public Health, Air Management Services: 321 University Avenue, Philadelphia, PA 19104; Thomas Barsley, Chief, (215) 685-9428.

AMS 03071: Arway Linen and Rental (1696 Foulkrod Street, Philadelphia, PA 19004) on December 4, 2003, authorized to install one 300 hp no. 4 oil fired boiler, two 2.5 mmBtu/hr natural gas dryers and one 300,000 Btu/hr natural gas garment tunnel in Philadelphia, **Philadelphia County**.

AMS 03159: Bro-Tech Corp. (150 Monument Road, Bala Cynwyd, PA 19124) on December 4, 2003, authorized to connect polymer reactors 1 and 2, polymer washers 1 and 2, polymer holding tanks 1 and 2 and monomer holding tank exhaust lines to the existing caustic scrubber at Purolite Company, 3620 G Street, Philadelphia, **Philadelphia County**.

AMS 03164: Karabinchak Brothers Inc. (10 Liberty Street, New Jersey 08837) authorized to install one 100-ton per hour portable concrete crusher at 4500 Broad Street, Philadelphia, **Philadelphia County**.

Plan Approval Revisions Issued including Extensions, Minor Modifications and Transfers of Ownership under the Air Pollution Control Act and 25 Pa. Code §§ 127.13, 127.13a and 127.32.

Northcentral Region: Air Quality Program, 208 West Third Street, Williamsport, PA 17701; David Aldenderfer, Program Manager, (570) 327-3637.

53-329-011: Tennessee Gas Pipeline Co. (9 Greenway Plaza, Houston, TX 77046) on November 26, 2003, to extend the authorization to operate a natural gas transmission booster station (Ellisburg Booster Station) comprised of two 2,365 brake horsepower natural gas-fired reciprocating internal combustion compressor engines and a 367 brake horsepower natural gas-fired reciprocating internal combustion generator engine on a temporary basis to March 25, 2004, in Genesee Township, **Potter County**. The plan approval has been extended.

60-310-006A: Eastern Industries, Inc. (P. O. Box 177, Winfield, PA 17889) on November 26, 2003, to extend the authorization to operate a stone crushing operation and associated air cleaning devices (two waterspray dust suppression systems) on a temporary basis to March 25, 2004, in Buffalo Township, Union County. The plan approval has been extended.

8-322-001D: Northern Tier Solid Waste Authority (P. O. Box 10, Burlington, PA 18814) on November 26, 2003, to extend the authorization to operate a landfill gas-fired reciprocating internal combustion engine on a temporary basis to March 25, 2004, at the Northern Tier Landfill in West Burlington Township, **Bradford County**. The plan approval has been extended. **14-318-001B: Spectra Wood** (2651 Carolean Industrial Drive, State College, PA 16801) on December 1, 2003, to extend the authorization to operate a modified wood furniture finishing operation on a temporary basis to March 30, 2004, in College Township, **Centre County**. The plan approval has been extended.

59-00003B: OSRAM SYLVANIA Products, Inc. (1 Jackson Street, Wellsboro, PA 16901) on December 3, 2003, to extend the authorization to operate a 16.8 million Btu per hour natural gas and propane-fired boiler equipped with a low NOx burner and flue gas recirculation system on a temporary basis to April 1, 2004, in Wellsboro Borough, **Tioga County**. The plan approval has been extended.

41-0001B: Stroehmann Bakeries, LC (3375 Old Lycoming Creek Road, Williamsport, PA 17701) on December 3, 2003, to extend the authorization to operate two bread ovens and an associated air cleaning device (a catalytic oxidizer) on a temporary basis to April 1, 2004, in Old Lycoming Township, Lycoming County. The plan approval has been extended.

Title V Operating Permits Issued under the Air Pollution Control Act and 25 Pa. Code Chapter 127, Subchapter G.

Southeast Region: Air Quality Program, Lee Park, Suite 6010, 555 North Lane, Conshohocken, PA 19428; Edward Brown, Facilities Permitting Chief, (610) 832-6242.

46-00020: Superior Tube Co. (3900 Germantown Pike, Collegeville, PA 19426) on December 5, 2003, in Lower Providence Township, **Montgomery County**. This amendment is to address changes in the responsible official and the permit contact. Administrative Amendment of Title V Operating Permit issued under the Air Pollution Control Act and 25 Pa. Code § 127.450.

Northcentral Region: Air Quality Program, 208 West Third Street, Williamsport, PA 17701; Muhammad Zaman, Facilities Permitting Chief, (570) 327-0512.

60-00004: New Columbia Joist Co. (2093 Old Highway 15, New Columbia, PA 17856) on November 4, 2003, issued a revised operating permit, Revision No. 1, for the steel joist manufacturing facility in White Deer Township, **Union County**. The revision of this permit is to incorporate conditions of equivalency for Armorchem 4500 gray primer (that is, the same primer that was used in the equivalency laboratory demonstration that was commenced on August 6, 2002, with an as supplied VOC content of between 3.25 and 3.30 pounds of VOCs per gallon of coating) as provided for in 25 Pa. Code § 129.51(a). In addition, this Title V operating permit revision includes the requirements specified in 25 Pa. Code § 129.63(a) for the two parts washers identified in the Title V operating permit. This Title V operating permit contains all applicable regulatory requirements including monitoring, recordkeeping and reporting conditions.

18-00001: Columbia Gas Transmission Corporation (P. O. Box 1273, Charleston, WV 25325) on November 10, 2003, issued a Title V operating permit for their Renovo Natural Gas Compressor Station in Chapman Township, Clinton County. The facility's sources include ten storage tanks, five reciprocating engines, four space heaters, three catalytic heaters, two water heaters, two boilers and associated pipeline flanges and valves. The Title V operating permit contains all applicable regulatory requirements including monitoring, recordkeeping and reporting conditions.

Operating Permits for Non-Title V Facilities Issued under the Air Pollution Control Act and 25 Pa. Code Chapter 127, Subchapter F.

Southcentral Region: Air Quality Program, 909 Elmerton Avenue, Harrisburg, PA 17110; Yasmin Neidlinger, Facilities Permitting Chief, (717) 705-4702.

01-05024: McDermitt, Inc. (83 Hunterstown Road, Gettysburg, PA 17325) on December 3, 2003, for operation of their concrete and asphalt plant in Straban Township, **Adams County**.

67-05076: Eisenhart Wallcoverings Co. (P. O. Box 464, Hanover, PA 17331-0464) on December 2, 2003, for operation of their wallpaper manufacturing facility in Hanover Borough, **York County**.

67-05099: Kinsley Construction, Inc. (1110 East Princess Street, York, PA 17403) on December 1, 2003, for operation of a surface coating operation at their Kinsley Manufacturing steel fabrication plant in the City of York, **York County**.

Northcentral Region: Air Quality Program, 208 West Third Street, Williamsport, PA 17701; Muhammad Zaman, Facilities Permitting Chief, (570) 327-0512.

49-00019: Sunoco Partners Marketing and Terminals, LP (1801 Market Street, 19/10 PC, Philadelphia, PA 19103) on November 20, 2003, issued State-only (Synthetic Minor) operating permit for their petroleum bulk storage and distribution (Northumberland Terminal) facility in Point Township, Northumberland County. The facility's main sources include six storage tanks and two loading racks. The State-only (Synthetic Minor) operating permit contains all applicable regulatory requirements including monitoring, recordkeeping and reporting conditions.

49-00012: Eldorado Properties Corp. (P. O. Box 2621, Harrisburg, PA 17105) on October 16, 2003, issued a State-only (Synthetic Minor) operating permit for their facility in Point Township, **Northumberland County**. The facility's sources include eight bulk storage tanks, eight additive storage tanks, two oil/water separators, one gasoline and distillate loading rack, one emergency generator and miscellaneous pumps, valves and flanges. The State-only (Synthetic Minor) operating permit contains all applicable regulatory requirements including monitoring, recordkeeping and report conditions.

Southwest Region: Air Quality Program, 400 Waterfront Drive, Pittsburgh, PA 15222-4745; Mark Wayner, Facilities Permitting Chief, (412) 442-4174.

26-00521: Uniontown Cremation Services, Inc. (136 N. Gallatin Ave., Uniontown, PA 15401) on November 24, 2003, for a State-only operating permit for a crematory in Uniontown City, **Fayette County**.

26-00291: Silbaugh Vault and Burial Service, Inc. (542 Morgantown St., Uniontown, PA 15401) on December 4, 2003, for a State-only operating permit for two crematories in South Union Township, **Fayette County**.

Operating Permit Revisions Issued including Administrative Amendments, Minor Modifications or Transfers of Ownership under the Air Pollution Control Act and 25 Pa. Code §§ 127.412, 127.450, 127.462 and 127.464.

Southcentral Region: Air Quality Program, 909 Elmerton Avenue, Harrisburg, PA 17110; Yasmin Neidlinger, Facilities Permitting Chief, (717) 705-4702. **07-05008: Team Ten LLC** (1600 Pennsylvania Avenue, Tyrone, PA 16686) on November 25, 2003, for operation of their Tyrone facility in Tyrone Borough, **Blair County**. The Title V Operating Permit was administratively amended to reflect the change of ownership from Westvaco Corporation to Team Ten, LLC. This is Revision No. 1 of the operating permit.

Northcentral Region: Air Quality Program, 208 West Third Street, Williamsport, PA 17701; David Aldenderfer, Program Manager, (570) 327-3637.

41-00025: Lycoming County Resource Management Services (P. O. Box 187, Montgomery, PA 17752) on October 24, 2003, issued a revised operating permit, Revision No. 3, for their landfill in Brady Township, Lycoming County. The revision of this operating permit incorporates into the operating permit the requirements of Plan Approval 41-00025A for the operation of a newly constructed Morbark 1300 tubgrinder and associated 750 horsepower CAT 3412E diesel fired engine. The new tubgrinder and engine replace a Morbark 1200 tubgrinder and associated engine. This revision also removes all applicability of 40 CFR Part 60, Subpart OOO to a portable stone screening unit, because of the removal of all crushing operations at the facility. This Title V operating permit contains all applicable regulatory requirements including monitoring, recordkeeping and reporting conditions.

Southwest Region: Air Quality Program, 400 Waterfront Drive, Pittsburgh, PA 15222-4745; Mark Wayner, Facilities Permitting Chief, (412) 442-4174.

26-00177: Golden Eagle Construction Co. (P. O. Box 945, Uniontown, PA 15401) for their Coolspring Asphalt Plant in North Union Township, **Fayette County**. This Department has revised the State-only Operating Permit to incorporate the name of the new Responsible Official.

04-00033: NOVA Chemicals, Inc. (400 Frankfort Road, Monaca, PA 15061-2298) for their Beaver Valley facility in Potter Township, **Beaver County**. The Department has revised the Title V Operating Permit to incorporate the name of the new responsible official.

ACTIONS ON COAL AND NONCOAL MINING ACTIVITY APPLICATIONS

Actions on applications under the Surface Mining Conservation and Reclamation Act (52 P. S. §§ 1396.1–1396.19a); the Noncoal Surface Mining Conservation and Reclamation Act (52 P. S. §§ 3301–3326); The Clean Streams Law (35 P. S. §§ 691.1–691.1001); the Coal Refuse Disposal Control Act (52 P. S. §§ 30.51–30.66); and The Bituminous Mine Subsidence and Land Conservation Act (52 P. S. §§ 1406.1–1406.21). The final action on each application also constitutes action on the request for 401 Water Quality Certification and the NPDES permit application. Mining activity permits issued in response to the applications will also address the application permitting requirements of the following statutes: the Air Quality Control Act (35 P. S. §§ 4001–4015); the Dam Safety and Encroachments Act (32 P. S. §§ 693.1–693.27); and the Solid Waste Management Act (35 P. S. §§ 6018.101–6018.1003).

California District Mining Office: 25 Technology Drive, California Technology Park, Coal Center, PA 15423, (724) 769-1100. **30841314. NPDES Permit No. PA0215368, Eberhart Coal Company** (258 Woodside-Old Frame Road, Smithfield, PA 15478), to revise the permit for the Titus Mine in Dunkard Township, **Greene County**. Surface Acres Proposed 22.7, Underground Acres Proposed 214.3, SCP Acres Proposed 214.3. Dunkard Creek is classified for WWF and Chapter 105 permit; ACOE Pittsburgh District (Garards Fort Quadrangle from N: 2.05 inches; W: 0.1 inch to N: 2.25 inches; W: 0.15 inch).

This is a Chapter 105 Water Obstruction and Encroachment permit application (Stream Module 15) and 401 Water Quality Certification request, if applicable, submitted as part of the mining permit revision application to authorize the reconstruction of Titus Run.

Written comments or objections on the request for section 401 Water Quality Certification or to the issuance of the Water Obstruction and Encroachment Permit (Stream Module 15) may be submitted to the Department within 30 days of the date of this notice to the district mining office previously identified. Comments should contain the name, address and telephone number of the person commenting, identification of the request for 401 Water Quality Certification and Chapter 105 permit application (Stream Module 15) to which the comments or objections are addressed and a concise statement of comments, objections or suggestions including relevant facts upon which they are based.

The Water Obstruction and Encroachment Permit application is available for review at the California District Mining Office, by appointment, at the previous address. Permit issued December 3, 2003.

30841314. NPDES Permit No. PA0215368, Dana Mining Company of PA, Inc. (P. O. Box 1209, Morgantown, WV 26507), to transfer the permit for the Titus Deep Mine in Dunkard Township, Greene County, from Eberhart Coal Company. No additional discharges. Permit issued December 3, 2003.

02941601. NPDES Permit No. PA0215627, Weleski Terminals, Inc. (140 West Fourth Avenue, P. O. Box 428, Tarentum, PA 15084), to transfer the permit for the Allegheny River Dock Preparation Plant in Tarentum Borough, Allegheny County, from Allegheny River Dock Company, Inc. No additional discharges. Permit issued December 4, 2003.

Knox District Mining Office: White Memorial Building, P. O. Box 669, Knox, PA 16232-0669, (814) 797-1191.

10890115 and NPDES Permit No. PA0207683. Mahoning Mining, Inc. (P. O. Box 44, New Bethlehem, PA 16242). Renewal of an existing bituminous strip and tipple refuse disposal operation in Brady and Worth Townships, **Butler County**, affecting 114.0 acres. This renewal is issued for reclamation only. Receiving streams: unnamed tributary to Hogue Run. Application received January 18, 2000. Permit issued December 1, 2003.

33860107 and NPDES Permit No. PA0107123. Terry Coal Sales, Inc. (P. O. Box 58, Distant, PA 16223). Renewal of an existing bituminous strip operation in Perry and Oliver Townships, **Jefferson County**, affecting 67.0 acres. This renewal is issued for reclamation only. Receiving streams: Big Run. Application received December 17, 2001. Permit issued December 1, 2003.

Coal Permit Actions

33910106 and NPDES Permit No. PA0208451. Terry Coal Sales, Inc. (P. O. Box 58, Distant, PA 16223). Renewal of an existing bituminous strip and auger operation in Perry Township, **Jefferson County**, affecting 195.0 acres. This renewal is issued for reclamation only. Receiving streams: two unnamed tributaries to Foundry Run and Foundry Run. Application received April 5, 2001. Permit issued December 1, 2003.

10860105 and NPDES Permit No. PA0107051. Mahoning Mining, Inc. (P. O. Box 44, New Bethlehem, PA 16242). Renewal of an existing bituminous strip operation in Slippery Rock and Worth Townships, **Butler County**, affecting 251.0 acres. This renewal is issued for reclamation only. Receiving streams: Wolf Creek, unnamed tributaries to Slippery Rock Creek and Slippery Rock Creek. Application received August 31, 2001. Permit issued December 1, 2003.

16830113 and NPDES Permit No. PA0601799. Colt Resources, Inc. (1824 Fisher Road, Strattanville, PA 16258). Renewal of an existing bituminous strip and tipple refuse disposal operation in Perry Township, **Clarion County**, affecting 112.5 acres. This renewal is issued for reclamation only. Receiving streams: two unnamed tributaries to the Clarion River. Application received September 26, 2003. Permit issued December 1, 2003.

Greensburg District Mining Office: Armbrust Building, R. R. 2 Box 603-C, Greensburg, PA 15601-0982, (724) 925-5500.

03020115 and NPDES Permit No. PA0250295. Walter L. Houser Coal Co., Inc. (13448 SR 422, Suite 1, Kittanning, PA 16201). Permit issued for commencement, operation and reclamation of a bituminous surface mining site in Sugarcreek Township, **Armstrong County**, affecting 195.6 acres. Receiving streams: unnamed tributaries to Snyder and Huling Run. Application received November 25, 2002. Permit issued December 2, 2003.

Noncoal Permit Actions

Knox District Mining Office: White Memorial Building, P. O. Box 669, Knox, PA 16232-0669, (814) 797-1191.

20030804. Charles E. Irwin (23703 State Highway 285, Cochranton, PA 16314). Commencement, operation and restoration of a small noncoal sand and gravel operation in Fairfield Township, **Crawford County**, affecting 5.1 acres. Receiving streams: Wymans Run. Application received June 2, 2003. Permit issued November 24, 2003.

16030302 and NPDES Permit No. PA0242365. I. A. Construction Corporation (P. O. Box 8, Concordville, PA 19331). Commencement, operation and restoration of a Limestone operation in Richland Township, **Clarion County**, affecting 129.5 acres. Receiving streams: two unnamed tributaries to Turkey Run and two unnamed tributaries to the Clarion River. Application received April 10, 2003. Permit issued November 21, 2003.

4379306. H & H Materials, Inc. (190 Canon Road, Stoneboro, PA 16153). Renewal of NPDES Permit No. PA0118699, Lake Township, Mercer County. Receiving streams: unnamed tributary to Little Shenango River. Application received October 6, 2003. Permit issued December 1, 2003.

ACTIONS ON BLASTING ACTIVITY APPLICATIONS

Actions on applications under the Explosives Acts of 1937 and 1957 (73 P.S. §§ 151—161) and 25 Pa. Code § 211.124. Blasting activity performed as part of a coal or noncoal mining activity will be regulated by the mining permit for that coal or noncoal mining activity.

Pottsville District Mining Office: 5 West Laurel Boulevard, Pottsville, PA 17901-2454, (570) 621-3118.

22034025. Hall Explosives, Inc. (2981 Elizabethtown Road, Hershey, PA 17033), construction blasting at Stone Creek Industrial Park in Lower Swatara Township, **Dauphin County**, with an expiration date of December 6, 2004. Permit issued December 5, 2003.

360340116. Hall Explosives, Inc. (2981 Elizabethtown Road, Hershey, PA 17033), construction blasting in East Lampeter Township, **Lancaster County**, with an expiration date of December 25, 2004. Permit issued December 5, 2003.

21034066. M & J Explosives, Inc. (P. O. Box 608, Carlisle, PA 17013), construction blasting at Carlisle Reformed Presbyterian Church in South Middleton Township, **Cumberland County**, with an expiration date of October 31, 2004. Permit issued December 5, 2003.

28034040. David H. Martin, Inc. (4961 Cumberland Highway, Chambersburg, PA 17201), construction blasting at Galen Yerger Job (Lance Summers Home) in St. Thomas Township, **Franklin County**, with an expiration date of December 17, 2004. Permit issued December 5, 2003.

06034057. J. Roy's, Inc. (Box 125 Bowmansville, PA 17507), construction blasting in Cumru Township, **Berks County**, with an expiration date of December 31, 2004. Permit issued December 5, 2003.

360340118. Warren's Excavating & Drilling, Inc. (P. O. Box 189, Bowmansville, PA 17507), construction blasting at Bridle Path Development in East Donegal Township, Lancaster County, with an expiration date of December 25, 2008. Permit issued December 5, 2003.

Persons aggrieved by an action may appeal, under section 4 of the Environmental Hearing Board Act (35 P. S. § 7514) and 2 Pa.C.S. §§ 501—508 and 701—704 (relating to the Administrative Agency Law), to the Environmental Hearing Board, Second Floor, Rachel Carson State Office Building, 400 Market Street, P. O. Box 8457, Harrisburg, PA 17105-8457, (717) 787-3483. TDD users may contact the Environmental Hearing Board (Board) through the Pennsylvania Relay Service, (800) 654-5984. Appeals must be filed with the Board within 30 days of publication of this notice in the *Pennsylvania Bulletin*, unless the appropriate statute provides a different time period. Copies of the appeal form and the Board's rules of practice and procedure may be obtained from the Board. The appeal form and the Board's rules of practice and procedure are also available in Braille or on audiotape from the Secretary of the Board at (717) 787-3483. This paragraph does not, in and of itself, create any right of appeal beyond that permitted by applicable statutes and decision law.

For individuals who wish to challenge an action, appeals must reach the Board within 30 days. A lawyer is not needed to file an appeal with the Board.

Important legal rights are at stake, however, so individuals should show this notice to a lawyer at once. Persons who cannot afford a lawyer may qualify for free pro bono representation. Call the Secretary to the Board at (717) 787-3483 for more information.

FEDERAL WATER POLLUTION CONTROL ACT SECTION 401

The Department of Environmental Protection (Department) has taken the following actions on previously received permit applications, requests for Environmental Assessment approval and requests for Water Quality Certification under section 401 of the Federal Water Pollution Control Act (FWPCA) (33 U.S.C.A. § 1341).

Except as otherwise noted, the Department has granted 401 Water Quality Certification certifying that the construction and operation described will comply with the applicable provisions of sections 301—303, 306 and 307 of the FWPCA (33 U.S.C.A. §§ 1311—1313, 1316 and 1317) and that the construction will not violate applicable Federal and State water quality standards.

Persons aggrieved by an action may appeal, under section 4 of the Environmental Hearing Board Act (35 P. S. § 7514) and 2 Pa.C.S. §§ 501-508 and 701-704 (relating to the Administrative Agency Law), to the Environmental Hearing Board, Second Floor, Rachel Carson State Office Building, 400 Market Street, P. O. Box 8457, Harrisburg, PA 17105-8457, (717) 787-3483. TDD users may contact the Environmental Hearing Board (Board) through the Pennsylvania Relay Service, (800) 654-5984. Appeals must be filed with the Board within 30 days of publication of this notice in the Pennsylvania Bulletin, unless the appropriate statute provides a different time period. Copies of the appeal form and the Board's rules of practice and procedure may be obtained from the Board. The appeal form and the Board's rules of practice and procedure are also available in Braille or on audiotape from the Secretary of the Board at (717) 787-3483. This paragraph does not, in and of itself, create any right of appeal beyond that permitted by applicable statutes and decision law.

For individuals who wish to challenge an action, appeals must reach the Board within 30 days. A lawyer is not needed to file an appeal with the Board.

Important legal rights are at stake, however, so individuals should show this notice to a lawyer at once. Persons who cannot afford a lawyer may qualify for free pro bono representation. Call the Secretary to the Board at (717) 787-3483 for more information.

Actions on applications for the following activities filed under the Dam Safety and Encroachments Act (32 P. S. §§ 693.1—693.27), section 302 of the Flood Plain Management Act (32 P. S. § 679.302) and The Clean Streams Law (35 §§ 691.1—691.702) and Notice of Final Action for Certification under section 401 of the FWPCA (33 U.S.C.A. § 1341).

Permits, Environmental Assessments and 401 Water Quality Certifications Issued

WATER OBSTRUCTIONS AND ENCROACHMENTS

Northeast Region: Water Management Program Manager, 2 Public Square, Wilkes-Barre, PA 18711-0790.

E40-623. City of Wilkes-Barre, 40 East Market Street, Wilkes-Barre, PA 18711-0451. City of Wilkes-Barre, Luzerne County, Army Corps of Engineers Baltimore District, Subbasin 05B.

To remove the existing outfall structure and to construct and maintain: (1) a 7.0-foot by 4.0-foot stormwater outfall structure along the right bank of Solomon Creek (CWF) impacting approximately 10 L. feet; and (2) approximately 3,500 feet of new roadway (known as Martin Luther King, Jr. Blvd.) on-grade within the floodplain of Solomon Creek, including relocation of an existing railroad. The project is along an existing railroad bed and will extend Pennsylvania Blvd. westward from South Franklin Street to Carey Avenue (SR 2005) (Wilkes-Barre West, PA Quadrangle N: 19.9 inches; W: 5.0 inches).

E58-258. James J. Cleary, 8 Barr Road, White House Farm, Berwyn, PA 19312. Ararat Township, **Susquehanna County**, Army Corps of Engineers Baltimore District.

To construct and maintain a single-span bridge, having a span of approximately 30 feet and an underclearance of approximately 7 feet, across East Branch Lackawanna River (HQ-CWF, wild trout), for the purpose of providing access to a single-family house. The project is on the north side of T-732 (Mud Pond Road), just west of the Susquehanna/Wayne County boundary (Orson, PA Quadrangle N: 10.1 inches; W: 13.4 inches) (Subbasin 5A).

E64-242. Department of Transportation, Engineering District 4-0, P. O. Box 111, Scranton, PA 18501. Dreher Township, **Wayne County**, Army Corps of Engineers Philadelphia District (Subbasin 01C).

To remove the existing structure and to construct and maintain a road crossing of a tributary to Wallenpaupack Creek (HQ-CWF), consisting of an 8.0-foot by 8.0-foot by 98.0-foot precast concrete box culvert with its invert depressed 1.0 foot below streambed elevation. The project is along SR 0196, Segment 0040, Offset 0050, approximately 1.0 mile south of the intersection of SR 0507 and SR 0196 (Newfoundland, PA Quadrangle N: 2.7 inches; W: 16.1 inches).

E40-616. Peter J. Quigley, P. O. Box 1041, Stroudsburg, PA 18360. Harveys Lake Borough, Luzerne County, Army Corps of Engineers Baltimore District.

To construct and maintain a pile-supported structure, including a building, deck and boat slip, in Harveys Lake (HQ-CWF). The structure will extend approximately 40 feet from the shoreline and will have a width of 38 feet. The project includes placement of approximately 120 square feet of pea gravel for fish spawning, as part of a mitigation area. In addition, approximately 31 linear feet (approximately 190 square feet) of rock will be placed to separate the mitigation area from an existing stormwater outflow. The project is at Pole No. 310, along Lakeside Drive (Harveys Lake, PA Quadrangle N: 18.4 inches; W: 4.8 inches) in Harveys Lake Borough, Luzerne County (Subbasin 5B).

Northcentral Region: Water Management Program Manager, 208 West Third Street, Williamsport, PA 17701.

E55-193. Moyer's Marine Sales, R. R. 2, Box 263-M, Selinsgrove, PA 17870. Water Obstruction and Encroachment Permit in Shamokin Dam Borough, **Snyder County**, ACOE Susquehanna River Basin District (Sunbury, PA Quadrangle N: 19.4 inches; W: 8.7 inches).

To construct and maintain 85-feet of 12-foot diameter corrugated steel pipe in a tributary to the Susquehanna River (WWF). The project is along SR 0015 North 0.2 mile north of the intersection of SR 0015 and SR 0011 in Shamokin Dam Borough, Snyder County. This permit was issued under section 105.13(e) "Small Projects." This permit also includes 401 Water Quality Certification.

Southwest Region: Water Management Program Manager, 400 Waterfront Drive, Pittsburgh, PA 15222-4745.

E30-207. Department of Transportation, District 12-0, P.O. Box 459, Uniontown, PA 15401. SR 0019, Section G10 in Whiteley Township, Greene County, Pittsburgh ACOE District (Garards Fort, Oak Forest, PA Quadrangle N: 9.48 inches; W: 16.5 inches). For the purpose of preparing a detour route for I-79 traffic during underground mining, the applicant is proposing to remove the existing structures and: (1) to construct and maintain a prestressed concrete spread box beam bridge having a normal clear span of 40.0 feet and an underclearance of 8.95 feet over Whitely Creek (TSF). Also to construct and maintain an 18-inch diameter reinforced concrete pipe stormwater outfall at Whiteley Creek (Latitude: 30° 48' 08"-Longitude: 80° 07' 03"); (2) to construct and maintain a prestressed concrete spread box beam bridge having a normal clear span of 57.7 feet and an underclearance of 7.25 feet over Dyers Fork (TSF). Also to construct and maintain an 18-inch diameter reinforced concrete pipe stormwater outfall at Dyers Fork (Latitude: 39° 49′ 35″-Longitude: 80° 07′ 18″); (3) to construct and maintain a reinforced concrete box culvert having a normal span of 15.0 feet and an effective underclearance of 2.42 feet (1.0 foot depressed invert) in an unnamed tributary to Dyers Fork (TSF). Also to construct and maintain a temporary stream crossing consisting of three 48-inch diameter pipes in an unnamed tributary to Dyers Fork and to permanently place and maintain fill in a de minimis area of PEM wetland equal to 0.0219 acre and to temporarily place and maintain fill in 0.008 acre of PEM wetland (Latitude: 39° 49' 51"-Longitude: 80° 07' 19"); and (4) to construct and maintain a reinforced concrete box culvert having a normal span of 16.0 feet and an effective underclearance of 4.40 feet (1.0 foot depressed invert) in Mt. Phoebe Run (TSF). Also to construct and maintain an 18-inch diameter reinforced concrete pipe stormwater outfall at Mt. Phoebe Run and construct and maintain a temporary stream crossing consisting of two 48-inch diameter pipes in Mt. Phoebe Run (Latitude: 39° 49′ 59″—Longitude: 80° 07′ 35″). The project proposes to directly affect, through bridges, 110 linear feet of perennial stream and through box culverts, 100 linear feet of perennial stream channel and 0.0219 acre of PEM wetland.

Northwest Region: Water Management Program Manager, 230 Chestnut Street, Meadville, PA 16335-3481.

E10-381, Penreco, 138 Petrolia Street, Karns City, PA 16041-9299. Aboveground tank installation in the Borough of Karns City, **Butler County**, ACOE Pittsburgh District (Chicora, PA Quadrangle N: 21.9 inches; W: 13.9 inches).

The applicant proposes to remove four existing 10-foot diameter aboveground tanks and to construct and maintain seven 12-foot diameter aboveground petrolatum storage tanks and associated piping, pumps, stairs and platforms and a concrete pad surrounded by a 2-foot high concrete containment wall having a perimeter of approximately 212 feet in the floodway of the S. Branch Bear Creek (WWF, perennial) approximately 0.2 mile northeast of the intersection of SR 268 and SR 1010.

E25-673, Department of Transportation, District 1-0, 255 Elm Street, P. O. Box 398, Oil City, PA 16301-1412. SR 3002 Bridge Replacement in Conneaut Township, **Erie County**, ACOE Pittsburgh District (East Springfield, PA Quadrangle N: 4.6 inches; W: 0.1 inch).

The applicant proposes to remove the existing structure and to construct and maintain a two-span, prestressed concrete adjacent box beam bridge having two clear spans of 76 feet each and an average underclearance of 21.0 feet on a 90 degree skew across Conneaut Creek (WWF, MF, perennial) on SR 3002 (Cherry Hill Road), Section B02, Segment 0170, Offset 1887 approximately 0.7 mile northeast of the intersection of SR 3002 (Cherry Hill Road) and U. S. Route 6 N. The project includes: (1) scour protection on the abutment slopes with rock riprap; (2) scour protection with rock riprap radially from the pier; (3) construction of a temporary construction causeway and cofferdams; and (4) roadway construction and widening for approximately 200 feet on the northern approach and 200 feet on the southern approach. The project proposes to directly affect a total of approximately 75 linear feet of stream channel.

E37-145, Pulaski Township Municipal Authority, R. D. 1 Box 1043, Pulaski, PA 16143. New Bedford, Pine Glenn, Frizzleburg and the Village of Pulaski sewage collection and treatment system in Pulaski Township, **Lawrence County**, ACOE Pittsburgh District.

To conduct the following activities associated with the construction of sewage collection and treatment system servicing New Bedford, Pine Glenn, Frizzleburg and the Village of Pulaski in Pulaski Township, Lawrence County:

1. Construct and maintain an outfall and endwall along the left (east) bank of the Shenango River from the Pulaski Wastewater Treatment Plant approximately 900 feet upstream of the SR 208 bridge.

2. Construct and maintain an outfall and endwall along the right (south) bank of Deer Creek from the New Bedford Wastewater Treatment Plant approximately 950 feet downstream of Valley View Road.

3. Construct and maintain the New Bedford Wastewater Treatment Plant partially within the 100-year flood plain of Deer Creek and impacting 0.076 acre of wetland approximately 700 feet east of Valley View Road south of Deer Creek.

4. Fill 0.0592 acre of wetland for an access roadway to the Pulaski Wastewater Treatment Plant.

5. Fill 0.0394 acre of wetland for access to a pump station in the Frizzleburg Service Area south of Maple Lane.

6. Construct and maintain sanitary sewer gravity lines and force mains across 15 wetland areas totaling 0.81 acre of temporary impact. Of these impacts, two are within the Pulaski Service Area, one is within the Frizzleburg Service Area, seven are within the Pine Glenn Service Area and four are within the New Bedford Service Area.

7. Construct and maintain a sanitary sewer force main across the Shenango River, approximately 470 feet downstream of the SR 208 bridge.

8. Construct and maintain four sanitary sewer line crossings of tributaries to the Shenango River in the Frizzleburg Service Area.

9. Construct and maintain a sanitary sewer line crossing Deer Creek two times in the New Bedford service, one approximately 800 feet east of Valley View Road and another approximately 200 feet west of Valley View Road.

10. Construct and maintain 23 sanitary sewer line crossings of tributaries to Deer Creek, of which 12 are within the Pine Glenn Service Area and 11 are within the New Bedford Service Area.

Project includes contribution to the Pennsylvania Wetland Replacement Fund for replacement of a total of 0.175 acre of permanent wetland impact. **E37-151, Norfolk Southern Corporation**, 99 Spring Street, SW, Atlanta, GA 30303-0142. Norfolk Southern railroad bridge (YG-81.99) over the Beaver River in Wampum Borough and Wayne Township, **Lawrence County**, ACOE Pittsburgh District (New Castle South, PA Quadrangle N: 2.3 inches; W: 11.7 inches).

To replace the superstructure, modify two piers and maintain the seven-span railroad bridge (YG-81.99) having three 116-foot long and one 125-foot long span over the Beaver River on the existing Norfolk Southern Railroad line approximately 800 feet south (downstream) of the SR 288 bridge.

E62-352A, Kinzua Warren Joint Authority, Mead Township Building, Mead Blvd., P. O. Box 412, Clarendon, PA 16313, Kinzua-Warren Phase II Sewer Project in Mead and Pleasant Townships, **Warren County**, ACOE Pittsburgh District (Clarendon, Sheffield and Warren).

The applicant proposes to construct and maintain 80,000 linear feet of 1.5-inch, 2.0-inch, 2.5-inch and 3.0-inch plastic low-pressure line to provide public sewage treatment to 290 units in 6 areas of Mead and Pleasant Townships, Warren County. The project includes the following as described in the specifications submitted with the joint application: (1) three crossings of PEM wetlands; (2) seven crossings of unnamed tributaries to the Allegheny River; (3) two crossings of Dutchman Run; (4) one crossing of Farnsworth Branch; (5) two crossings of the W. Branch of Tionesta Creek; (6) three crossings of unnamed tributaries to the W. Branch of Tionesta Creek; (7) three crossings of Six Mile Run; (8) three crossing of Elkhorn Creek; and (10) one crossing of Mead Run.

SPECIAL NOTICES

Submission Date for Grant Applications under the Solid Waste-Resource Recovery Development Act

The Department of Environmental Protection (Department) announces that it is accepting resource recovery demonstration grant applications from counties, municipalities and municipal authorities within this Commonwealth under the Pennsylvania Solid Waste-Resource Recovery Development Act (act). Projects must be capable of demonstrating, for a minimum of 2 years, the production of energy or the recovery of materials from solid waste (except sewage sludge). Grant applications must meet the terms and conditions established in 25 Pa. Code Chapter 76, adopted under the act.

Priority in selecting successful applicants during this application solicitation will be given to unique and innovative resource recovery projects not previously demonstrated or currently being demonstrated in this Commonwealth. Priority in selecting successful applicants during this application solicitation will also be given to unique and innovative resource recovery demonstration projects involving regional cooperative projects involving more than one county or municipality. Other types of resource recovery projects may also be considered. All projects must be capable of being replicated in other areas of this Commonwealth.

Applicants must provide a business plan and market commitments for energy or materials produced by the demonstration project. All projects should be capable of reaching full scale production within 12 months of notice of a grant award.

A lead municipality or county serving as the development agency for regional projects must have resolutions from other participating counties or municipalities in support of the project. Counties and municipalities may sponsor cooperative projects with private sector entities provided that a minimum of 5% equity in the project is maintained by the development agency for the term of the demonstration period.

The Department will award no more than three grants from applications received during this grant solicitation period. The Department will award no more than \$100,000 for any demonstration project selected for funding.

The deadline for submission of grant applications is 3 p.m. on April 22, 2004. Applications must be on forms provided by the Department. Applications received by the Department or postmarked after the deadline will not be considered during this application solicitation.

Counties and municipalities must contact the appropriate Department Planning and Recycling Coordinator to obtain a grant application. A preapplication conference with the Department Regional Planning and Recycling Coordinator is required. Inquiries concerning this notice should be directed to John Lundsted, Recycling Technical Assistance Coordinator, Department of Environmental Protection, Bureau of Land Recycling and Waste Management, Division of Waste Minimization and Planning, Rachel Carson State Office Building, P. O. Box 8472, Harrisburg, PA 17105-8472.

Regional Planning and Recycling Coordinators

Southeast Region

Bucks, Chester, Delaware, Montgomery and Philadelphia Counties

Department of Environmental Protection Bureau of Land Recycling and Waste Management Lee Park, Suite 6010, 555 North Lane Conshohocken, PA 19428-2233 (610) 832-6212 (610) 832-6143 (fax)

Calvin Ligons (cligons@state.pa.us) Ann Ryan (aryan@state.pa.us) MaryAlice Reisse (mreisse@state.pa.us)

Northeast Region

Carbon, Lackawanna, Lehigh, Luzerne, Monroe, Northampton, Pike, Schuylkill, Susquehanna, Wayne and Wyoming Counties

Department of Environmental Protection Bureau of Land Recycling and Waste Management 2 Public Square Wilkes-Barre, PA 18711-0790 (570) 826-2516 (570) 826-5448 (fax)

Chris Fritz (cfritz@state.pa.us)

Southcentral Region

Adams, Bedford, Berks, Blair, Cumberland, Dauphin, Franklin, Fulton, Huntingdon, Juniata, Lancaster, Lebanon, Mifflin, Perry and York Counties

Department of Environmental Protection Bureau of Land Recycling and Waste Management 909 Elmerton Avenue Harrisburg, PA 17110-8200 (717) 705-4706 (717) 705-4930 (fax)

Mark Vottero (mvottero@state.pa.us)

Northcentral Region

Bradford, Cameron, Centre, Clearfield, Clinton, Columbia, Lycoming, Montour, Northumberland, Potter, Snyder, Sullivan, Tioga and Union Counties

Department of Environmental Protection Bureau of Land Recycling and Waste Management 208 W. 3rd Street, Suite 101 Williamsport, PA 17701 (570) 327-3653 (570) 327-3420 (fax)

Rick Illig (rillig@state.pa.us)

Southwest Region

Allegheny, Armstrong, Beaver, Cambria, Fayette, Greene, Indiana, Somerset, Washington and Westmoreland Counties

Department of Environmental Protection Bureau of Land Recycling and Waste Management 400 Waterfront Drive Pittsburgh, PA 15222-4745 (412) 442-4000 (412) 442-4194 (fax)

Sharon Svitek (ssvitek@state.pa.us) Bob Emmert (remmert@state.pa.us) Stephen Sales (ssales@state.pa.us)

Northwest Region

Butler, Clarion, Crawford, Elk, Erie, Forest, Jefferson, Lawrence, McKean, Mercer, Venango and Warren Counties

Department of Environmental Protection Bureau of Land Recycling and Waste Management 230 Chestnut Street Meadville, PA 16335-3481 (814) 332-6848 (814) 332-6117 (fax)

Guy McUmber (gmcumber@state.pa.us)

Public Hearing for NPDES Permit No. PAI024803028

The Department of Environmental Protection (Department) will hold a public hearing to accept comment on Individual NPDES Permit Application No. PAI024803028 for the discharge of stormwater from construction activities at the proposed Orchard View Estates, Lower Saucon Township, Northampton County.

The public hearing will be held on February 10, 2004, at 7 p.m. in the Lower Saucon Township Building, 3700 Old Philadelphia Pike, Lower Saucon Township, Northampton County by the Water Management Program, Soils and Waterways Section, 2 Public Square, Wilkes-Barre, PA 18711-0790, (570) 826-2553. The hearing is in response to an application submitted by Dolores Grunstra. The NPDES permit application proposes the discharge of stormwater from construction activities to Cooks Creek.

If the public hearing is cancelled due to inclement weather conditions, the hearing will be rescheduled on Tuesday, February 17, 2004, at 7 p.m. in the Lower Saucon Township Building.

The Department will notify Lower Saucon Township of the public hearing cancellation prior to 1 p.m. on the day of the proposed meeting.

The Department requests that individuals wishing to testify at the hearing submit a written notice of intent to Orchard View Estates Hearing, Department of Environmental Protection, Water Management Program, 2 Public Square, Wilkes-Barre, PA 18711. The Department will accept notices up to the day of the hearing. The Department requests that individuals limit their testimony to 10 minutes so that all individuals have the opportunity to testify. The Department can only review comments made with regard to NPDES Permit Application No. PAI024803028. Written copies of oral testimony are requested. Relinquishing time to others will not be allowed. All individuals attending the hearing will have the opportunity to testify if they so desire. However, individuals who pre-register to testify will be given priority on the agenda.

Persons with a disability who wish to testify and require an auxiliary aid, service or other accommodation should contact Christine Domashinski, (570) 826-2511 or the Pennsylvania AT&T Relay Service at (800) 654-5984 (TDD) to discuss how the Department can meet their needs.

The NPDES permit application is available for review at the Northampton County Conservation District Office, Nazareth, PA, (610) 746-1971.

For further information, contact Mark Carmon, Northeast Regional Office, (570) 826-2511.

[Pa.B. Doc. No. 03-2400. Filed for public inspection December 19, 2003, 9:00 a.m.]

Extension of General Permits for the Beneficial Use of Sewage Sludge by Land Application (PAG-7, PAG-8 and PAG-9)

In accordance with the provisions of the Federal Clean Water Act, The Clean Streams Law (35 P. S. §§ 691.1—691.1001), sections 1905-A, 1917-A and 1920-A of The Administrative Code of 1929 (71 P. S. §§ 510-5, 510-17 and 510-20), the Solid Waste Management Act (35 P. S. §§ 6018.101—6018.1003) and the Municipal Waste Planning, Recycling and Waste Reduction Act (53 P. S. §§ 4000.101—4000.1904), the Department of Environmental Protection (Department), by this notice, issues a 6-month time extension of its current three general permits, PAG-7, PAG-8 and PAG-9, for the beneficial use of sewage sludge by land application.

The current general permits are scheduled to expire December 23, 2003. The proposed extension will extend the current general permits, in their entirety, until June 23, 2004. The extension will be effective on December 24, 2003, and shall expire at 12 a.m. on June 23, 2004. On or before December 23, 2003, the Department will redate the permits as Amendment No. 4. No other changes will be made to the permits under Amendment No. 4.

The Department has also, and separately, proposed to revise the general permits. The proposals were published for public comment at 33 Pa.B. 5477 and 5478 (November 1, 2003), with the comment period ending December 1, 2003. The proposed changes focus on enhancing the existing enforcement tools, providing incentives to produce higher quality products and clarifying regulatory requirements. When finalized, the revised general permits will replace the existing extended general permits will replace the existing extended general permits in their entirety and a notice will be published in the *Pennsylvania Bulletin.* Extension of the existing general permits keeps these general permits under this notice in effect while the Department completes the revision process. The extended permits documents package will continue to be available from the Department's Regional and Central Offices until it is replaced or updated.

The extended permits document package is available by contacting the Bureau of Water Supply and Wastewater Management, P. O. Box 8467, Harrisburg, PA 17105-8467, (717) 783-3795, trutroutm@state.pa.us.

Persons with a disability who wish to review the extended permits document package may use the AT&T Relay Service, (800) 654-5984 (TDD users) or (800) 654-5988 (voice users) to discuss how the Department may accommodate their needs.

KATHLEEN A. MCGINTY, Secretary

[Pa.B. Doc. No. 03-2401. Filed for public inspection December 19, 2003, 9:00 a.m.]

DEPARTMENT OF HEALTH

Application of Abington Memorial Hospital for Exception

Under 28 Pa. Code § 51.33 (relating to requests for exceptions), the Department of Health (Department) gives notice that Abington Memorial Hospital has requested an exception to the requirements of 28 Pa. Code § 107.62(a) (relating to oral orders).

This request is on file with the Department. Persons may receive a copy of a request for exception by requesting a copy from the Department of Health, Division of Acute and Ambulatory Care, Room 532, Health and Welfare Building, Harrisburg, PA 17120, (717) 783-8980, fax: (717) 772-2163, ra-paexcept@state.pa.us.

Persons who wish to comment on an exception request may do so by sending a letter by mail, e-mail or facsimile to the Division and address previously listed.

Comments received by the Department within 10 days after the date of publication of this notice will be reviewed by the Department before it decides whether to approve or disapprove the request for exception.

Persons with a disability who wish to obtain a copy of a request and/or provide comments to the Department and require an auxiliary aid, service or other accommodation to do so should contact the Director, Division of Acute and Ambulatory Care, (717) 783-8980, for speech and/or hearing impaired persons V/TT: (717) 783-6154 or the Pennsylvania AT&T Relay Service at (800) 654-5984 (TT).

CALVIN B. JOHNSON, M.D., M.P.H., Secretary

[Pa.B. Doc. No. 03-2402. Filed for public inspection December 19, 2003, 9:00 a.m.]

Application of Chestnut Hill Hospital for Exception

Under 28 Pa. Code § 51.33 (relating to requests for exceptions), the Department of Health (Department) gives notice that Chestnut Hill Hospital has requested an exception to the requirements of 28 Pa. Code § 153.1 (relating to minimum standards), which requires compli-

ance with minimum standards in the *Guidelines for Design and Construction of Hospital and Healthcare Facilities.* The facility specifically requests exemption from the following standard contained in this publication: 7.8.A2b(18) (relating to exam/treatment room). Chestnut Hill Hospital has also requested an exception to the requirements of 28 Pa. Code § 137.21(b)(5) (relating to policies and procedures).

This request is on file with the Department. Persons may receive a copy of a request for exception by requesting a copy from the Department of Health, Division of Acute and Ambulatory Care, Room 532, Health and Welfare Building, Harrisburg, PA 17120, (717) 783-8980, fax: (717) 772-2163, ra-paexcept@state.pa.us.

Persons who wish to comment on an exception request may do so by sending a letter by mail, e-mail or facsimile to the Division and address previously listed.

Comments received by the Department within 10 days after the date of publication of this notice will be reviewed by the Department before it decides whether to approve or disapprove the request for exception.

Persons with a disability who wish to obtain a copy of a request and/or provide comments to the Department and require an auxiliary aid, service or other accommodation to do so should contact the Director, Division of Acute and Ambulatory Care, (717) 783-8980, for speech and/or hearing impaired persons V/TT: (717) 783-6154 or the Pennsylvania AT&T Relay Service at (800) 654-5984 (TT).

CALVIN B. JOHNSON, M.D., M.P.H., Secretary

[Pa.B. Doc. No. 03-2403. Filed for public inspection December 19, 2003, 9:00 a.m.]

Application of Clarion Hospital for Exception

Under 28 Pa. Code § 51.33 (relating to requests for exceptions), the Department of Health (Department) gives notice that Clarion Hospital has requested an exception to the requirements of 28 Pa. Code § 51.23 (relating to positron emission tomography).

This request is on file with the Department. Persons may receive a copy of a request for exception by requesting a copy from the Department of Health, Division of Acute and Ambulatory Care, Room 532, Health and Welfare Building, Harrisburg, PA 17120, (717) 783-8980, fax: (717) 772-2163, ra-paexcept@state.pa.us.

Persons who wish to comment on an exception request may do so by sending a letter by mail, e-mail or facsimile to the Division and address previously listed.

Comments received by the Department within 10 days after the date of publication of this notice will be reviewed by the Department before it decides whether to approve or disapprove the request for exception.

Persons with a disability who wish to obtain a copy of a request and/or provide comments to the Department and require an auxiliary aid, service or other accommodation to do so should contact the Director, Division of Acute and Ambulatory Care, (717) 783-8980, for speech and/or hear-

ing impaired persons V/TT: (717) 783-6154 or the Pennsylvania AT&T Relay Service at (800) 654-5984 (TT).

CALVIN B. JOHNSON, M.D., M.P.H., Secretary

[Pa.B. Doc. No. 03-2404. Filed for public inspection December 19, 2003, 9:00 a.m.]

Application of Frick Hospital and Westmoreland Regional Hospital for Exception

Under 28 Pa. Code § 51.33 (relating to requests for exceptions), the Department of Health (Department) gives notice that Frick Hospital and Westmoreland Regional Hospital has requested an exception to the requirements of 28 Pa. Code § 107.26(b)(2) (relating to additional committees).

This request is on file with the Department. Persons may receive a copy of a request for exception by requesting a copy from the Department of Health, Division of Acute and Ambulatory Care, Room 532, Health and Welfare Building, Harrisburg, PA 17120, (717) 783-8980, fax: (717) 772-2163, ra-paexcept@state.pa.us.

Persons who wish to comment on an exception request may do so by sending a letter by mail, e-mail or facsimile to the Division and address previously listed.

Comments received by the Department within 10 days after the date of publication of this notice will be reviewed by the Department before it decides whether to approve or disapprove the request for exception.

Persons with a disability who wish to obtain a copy of a request and/or provide comments to the Department and require an auxiliary aid, service or other accommodation to do so should contact the Director, Division of Acute and Ambulatory Care, (717) 783-8980, for speech and/or hearing impaired persons V/TT: (717) 783-6154 or the Pennsylvania AT&T Relay Service at (800) 654-5984 (TT).

CALVIN B. JOHNSON, M.D., M.P.H.,

Secretarv

[Pa.B. Doc. No. 03-2405. Filed for public inspection December 19, 2003, 9:00 a.m.]

Application of Gettysburg Hospital for Exception

Under 28 Pa. Code § 51.33 (relating to requests for exceptions), the Department of Health (Department) gives notice that Gettysburg Hospital has requested an exception to the requirements of 28 Pa. Code § 51.6 (relating to identification of personnel).

This request is on file with the Department. Persons may receive a copy of a request for exception by requesting a copy from the Department of Health, Division of Acute and Ambulatory Care, Room 532, Health and Welfare Building, Harrisburg, PA 17120, (717) 783-8980, fax: (717) 772-2163, ra-paexcept@state.pa.us.

Persons who wish to comment on an exception request may do so by sending a letter by mail, e-mail or facsimile to the Division and address previously listed.

Comments received by the Department within 10 days after the date of publication of this notice will be reviewed by the Department before it decides whether to approve or disapprove the request for exception. Persons with a disability who wish to obtain a copy of a request and/or provide comments to the Department and require an auxiliary aid, service or other accommodation to do so should contact the Director, Division of Acute and Ambulatory Care, (717) 783-8980, for speech and/or hearing impaired persons V/TT: (717) 783-6154 or the Pennsylvania AT&T Relay Service at (800) 654-5984 (TT).

CALVIN B. JOHNSON, M.D., M.P.H.,

Secretary

[Pa.B. Doc. No. 03-2406. Filed for public inspection December 19, 2003, 9:00 a.m.]

Application of Miners Medical Center for Exception

Under 28 Pa. Code § 51.33 (relating to requests for exceptions), the Department of Health (Department) gives notice that Miners Medical Center has requested an exception to the requirements of 28 Pa. Code § 107.26(b)(2) (relating to additional committees).

This request is on file with the Department. Persons may receive a copy of a request for exception by requesting a copy from the Department of Health, Division of Acute and Ambulatory Care, Room 532, Health and Welfare Building, Harrisburg, PA 17120, (717) 783-8980, fax: (717) 772-2163, ra-paexcept@state.pa.us.

Persons who wish to comment on an exception request may do so by sending a letter by mail, e-mail or facsimile to the Division and address previously listed.

Comments received by the Department within 10 days after the date of publication of this notice will be reviewed by the Department before it decides whether to approve or disapprove the request for exception.

Persons with a disability who wish to obtain a copy of a request and/or provide comments to the Department and require an auxiliary aid, service or other accommodation to do so should contact the Director, Division of Acute and Ambulatory Care, (717) 783-8980, for speech and/or hearing impaired persons V/TT: (717) 783-6154 or the Pennsylvania AT&T Relay Service at (800) 654-5984 (TT).

CALVIN B. JOHNSON, M.D., M.P.H.,

Secretary

[Pa.B. Doc. No. 03-2407. Filed for public inspection December 19, 2003, 9:00 a.m.]

Application of SCCI Hospital for Exception

Under 28 Pa. Code § 51.33 (relating to requests for exceptions), the Department of Health (Department) gives notice that SCCI Hospital has requested an exception to the requirements of 28 Pa. Code § 107.61 (relating to written orders).

This request is on file with the Department. Persons may receive a copy of a request for exception by requesting a copy from the Department of Health, Division of Acute and Ambulatory Care, Room 532, Health and Welfare Building, Harrisburg, PA 17120, (717) 783-8980, fax: (717) 772-2163, ra-paexcept@state.pa.us.

Persons who wish to comment on an exception request may do so by sending a letter by mail, e-mail or facsimile to the Division and address previously listed.

Comments received by the Department within 10 days after the date of publication of this notice will be

reviewed by the Department before it decides whether to approve or disapprove the request for exception.

Persons with a disability who wish to obtain a copy of a request and/or provide comments to the Department and require an auxiliary aid, service or other accommodation to do so should contact the Director, Division of Acute and Ambulatory Care, (717) 783-8980, for speech and/or hearing impaired persons V/TT: (717) 783-6154 or the Pennsylvania AT&T Relay Service at (800) 654-5984 (TT).

CALVIN B. JOHNSON, M.D., M.P.H.,

Secretary

[Pa.B. Doc. No. 03-2408. Filed for public inspection December 19, 2003, 9:00 a.m.]

Application of St. Mary Medical Center for Exception

Under 28 Pa. Code § 51.33 (relating to requests for exceptions), the Department of Health (Department) gives notice that St. Mary Medical Center has requested an exception to the requirements of 28 Pa. Code § 51.23 (relating to positron emission tomography).

This request is on file with the Department. Persons may receive a copy of a request for exception by requesting a copy from the Department of Health, Division of Acute and Ambulatory Care, Room 532, Health and Welfare Building, Harrisburg, PA 17120, (717) 783-8980, fax: (717) 772-2163, ra-paexcept@state.pa.us.

Persons who wish to comment on an exception request may do so by sending a letter by mail, e-mail or facsimile to the Division and address previously listed.

Comments received by the Department within 10 days after the date of publication of this notice will be reviewed by the Department before it decides whether to approve or disapprove the request for exception.

Persons with a disability who wish to obtain a copy of a request and/or provide comments to the Department and require an auxiliary aid, service or other accommodation to do so should contact the Director, Division of Acute and Ambulatory Care, (717) 783-8980, for speech and/or hearing impaired persons V/TT: (717) 783-6154 or the Pennsylvania AT&T Relay Service at (800) 654-5984 (TT).

CALVIN B. JOHNSON, M.D., M.P.H.,

Secretary

[Pa.B. Doc. No. 03-2409. Filed for public inspection December 19, 2003, 9:00 a.m.]

Application of Shamokin Area Community Hospital for Exception

Under 28 Pa. Code § 51.33 (relating to requests for exceptions), the Department of Health (Department) gives notice that Shamokin Area Community Hospital has requested an exception to the requirements of 28 Pa. Code § 153.1 (relating to minimum standards), which requires compliance with minimum standards), which *Guidelines for Design and Construction of Hospital and Healthcare Facilities.* The facility specifically requests exemption from the following standards contained in this publication: 7.3.A3 and 7.3.A6 (relating to patient space; and window in patient rooms).

This request is on file with the Department. Persons may receive a copy of a request for exception by requesting a copy from the Department of Health, Division of Acute and Ambulatory Care, Room 532, Health and Welfare Building, Harrisburg, PA 17120, (717) 783-8980, fax: (717) 772-2163, ra-paexcept@state.pa.us.

Persons who wish to comment on an exception request may do so by sending a letter by mail, e-mail or facsimile to the Division and address previously listed.

Comments received by the Department within 10 days after the date of publication of this notice will be reviewed by the Department before it decides whether to approve or disapprove the request for exception.

Persons with a disability who wish to obtain a copy of a request and/or provide comments to the Department and require an auxiliary aid, service or other accommodation to do so should contact the Director, Division of Acute and Ambulatory Care, (717) 783-8980, for speech and/or hearing impaired persons V/TT: (717) 783-6154 or the Pennsylvania AT&T Relay Service at (800) 654-5984 (TT).

CALVIN B. JOHNSON, M.D., M.P.H.,

Secretary

[Pa.B. Doc. No. 03-2410. Filed for public inspection December 19, 2003, 9:00 a.m.]

Application of Temple University School of Podiatric Medicine Ambulatory Surgical Center for Exception

Under 28 Pa. Code § 51.33 (relating to requests for exceptions), the Department of Health (Department) gives notice that Temple University School of Podiatric Medicine Ambulatory Surgical Center has requested an exception to the requirements of 28 Pa. Code § 561.2(a) (relating to pharmaceutical service).

This request is on file with the Department. Persons may receive a copy of a request for exception by requesting a copy from the Department of Health, Division of Acute and Ambulatory Care, Room 532, Health and Welfare Building, Harrisburg, PA 17120, (717) 783-8980, fax: (717) 772-2163, ra-paexcept@state.pa.us.

Persons who wish to comment on an exception request may do so by sending a letter by mail, e-mail or facsimile to the Division and address previously listed.

Comments received by the Department within 10 days after the date of publication of this notice will be reviewed by the Department before it decides whether to approve or disapprove the request for exception.

Persons with a disability who wish to obtain a copy of a request and/or provide comments to the Department and require an auxiliary aid, service or other accommodation to do so should contact the Director, Division of Acute and Ambulatory Care, (717) 783-8980, for speech and/or hearing impaired persons V/TT: (717) 783-6154 or the Pennsylvania AT&T Relay Service at (800) 654-5984 (TT).

CALVIN B. JOHNSON, M.D., M.P.H.,

Secretary

[Pa.B. Doc. No. 03-2411. Filed for public inspection December 19, 2003, 9:00 a.m.]

Application of Wyomissing Hills Podiatric Surgical Center for Exception

Under 28 Pa. Code § 51.33 (relating to requests for exceptions), the Department of Health (Department) gives notice that Wyomissing Hills Podiatric Surgical Center has requested an exception to the requirements of 28 Pa. Code § 571.1 (relating to minimum standards), which requires compliance with minimum standards), which requires compliance with minimum standards in the *Guidelines for Design and Construction of Hospital and Healthcare Facilities.* The facility specifically requests exemption from the following standards in this publication: 9.2.A8, 9.2.B7, 9.5.D8, 9.5.E1, 9.5.E2, 9.5.F2, 9.5.F5(b), (d), (f)—(i), (k) and (m), 9.5.H1(a), (b) and (e), 9.5.H2(a)(2) and (3) and (c)(3) and 9.5.L.

This request is on file with the Department. Persons may receive a copy of a request for exception by requesting a copy from the Department of Health, Division of Acute and Ambulatory Care, Room 532, Health and Welfare Building, Harrisburg, PA 17120, (717) 783-8980, fax: (717) 772-2163, ra-paexcept@state.pa.us.

Persons who wish to comment on an exception request may do so by sending a letter by mail, e-mail or facsimile to the Division and address previously listed.

Comments received by the Department within 10 days after the date of publication of this notice will be reviewed by the Department before it decides whether to approve or disapprove the request for exception.

Persons with a disability who wish to obtain a copy of a request and/or provide comments to the Department and require an auxiliary aid, service or other accommodation to do so should contact the Director, Division of Acute and Ambulatory Care, (717) 783-8980, for speech and/or hearing impaired persons V/TT: (717) 783-6154 or the Pennsylvania AT&T Relay Service at (800) 654-5984 (TT).

CALVIN B. JOHNSON, M.D., M.P.H., Secretary

[Pa.B. Doc. No. 03-2412. Filed for public inspection December 19, 2003, 9:00 a.m.]

Requests for Exception; Long-Term Care Nursing Facilities

The following long-term care nursing facilities are seeking an exception to 28 Pa. Code § 201.3 (relating to definitions):

Somerset Hospital Center for Health 225 South Center Avenue Somerset, PA 15501 Northhampton County Home—Gracedale Gracedale Avenue Nazareth, PA 18064-9213

Pocopson Home 1695 Lenape Road West Chester, PA 19382-6800

Fair Acres Geriatric Center 340 North Middletown Road P. O. Box 496 Lima, PA 19037-0496

Wood River Village Nursing Center 3200 Bensalem Boulevard Bensalem, PA 19020

The following long-term care nursing facilities are seeking an exception to 28 Pa. Code § 205.6(a) (relating to function of building):

Beverly Healthcare York Terrace 2401 West Market Street Pottsville, PA 17901-1833

The 58th Street Presbyterian Home 2050 South 58th Street Philadelphia, PA 19143-5932

These requests are on file with the Department of Health (Department). Persons may receive a copy of a request for exception by requesting a copy from Division of Nursing Care Facilities, Room 526, Health and Welfare Building, Harrisburg, PA 17120, (717) 787-1816, fax: (717) 772-2163, ra-paexcept@state.pa.us.

Persons who wish to comment on an exception request may do so by sending a letter by mail, e-mail or facsimile to the division and address listed previously.

Comments received by the Department within 15 days after the date of publication of this notice will be reviewed by the Department before it decides whether to approve or disapprove the request for exception.

Persons with a disability who require an alternative format of this document or who wish to comment in an alternative format (for example, large print, audiotape or Braille) should contact the Division of Nursing Care Facilities at the address listed previously, for speech and/or hearing impaired persons, V/TT: (717) 783-6514 or the Pennsylvania AT&T Relay Service at (800) 654-5984 (TT).

CALVIN B. JOHNSON, M.D., M.P.H.,

Secretary

Mavimum

[Pa.B. Doc. No. 03-2413. Filed for public inspection December 19, 2003, 9:00 a.m.]

Special Supplemental Nutrition Program for Women, Infants and Children (WIC Program)

Maximum Allowable Prices

Under 28 Pa. Code § 1103.4(5) (relating to selection criteria for authorization and reauthorization), the WIC Program hereby publishes notice of the maximum allowable prices. Effective January 1, 2004, through March 31, 2004, the maximum allowable prices the Department of Health (Department) will pay for a WIC allowable food are as follows:

| Description | Allowable Price |
|---|-----------------|
| 1/2 gallon of Milk: Whole, Reduced Fat, Low Fat or Skim | \$2.12 |
| 12 oz. Evaporated Milk | \$1.03 |
| 16 oz. Dry Milk | \$5.22 |
| 1/2 gallon Lactose Reduced Milk | \$3.72 |
| 1/2 gallon Kosher Milk | \$2.76 |
| | |

6286

| Description | Maximum Allowable Price |
|---|----------------------------|
| 1 oz. Kosher Infant Juice | \$0.18 |
| 1 oz. Kosher Infant Cereal | \$0.24 |
| 1 dozen Grade A Eggs | \$3.02 |
| 1 lb. Fresh Carrots | \$0.98 |
| 14 to 16 oz. Canned Carrots 1 lb. Cheese | \$0.98 \$5.61 |
| 1 lb. Dry Beans or Peas | \$1.28 |
| 1 oz. Adult WIC Cereal | \$0.37 |
| 8 oz. Gerber Infant Cereal | \$1.92 |
| 15 to 18 oz. Peanut Butter | \$2.43 |
| 46 oz. Single Strength Juice or 11.5 or 12 oz. Juice Concentrate | \$2.41 |
| 6 oz. Cans Juice | \$1.56 |
| 6 to 6.5 oz. Chunk Light Tuna Packed in Water | \$0.95 |
| 4 oz. Gerber Infant Juice | \$0.69 |
| 32 oz. Alimentum Ready-to-Feed | \$8.59 |
| 32 oz. Alimentum Advance Ready-to-Feed | \$9.32 |
| 16 oz. Alimentum Powdered | \$26.02 |
| 13 oz. Isomil Advance Concentrate 32 oz. Isomil Advance Ready-to-Feed | \$4.70 \$5.80 |
| 12.9 oz. Isomil Advance Powdered | \$5.80 \$14.42 |
| 32 oz. Isomil DF Ready-to-Feed | \$6.07 |
| 13 oz. Isomil with Iron Concentrate | \$4.36 |
| 12.9 oz. Isomil with Iron Powdered | \$13.29 |
| 14 oz. Isomil with Iron Powdered | \$14.42 |
| 13 oz. Nutramigen Lipil Concentrate | \$6.81 |
| 32 oz. Nutramigen Lipil Powder | \$23.58 |
| 13 oz. Nutramigen Concentrate | \$6.81 |
| 32 oz. Nutramigen Ready-to-Feed | \$8.57 |
| 16 oz. Nutramigen Powdered | \$23.58 |
| 8 oz. Pediasure Ready-to-Feed | \$2.24 |
| 13 oz. Similac Advance Concentrate | \$4.38 \$6.20 |
| 32 oz. Similac Advance Ready-to-Feed 12.9 oz. Similac Advance Powdered | \$0.20 \$13.66 |
| 13 oz. Similac Lactose Free Advance Concentrate | \$4.81 |
| 32 oz. Similac Lactose Free Advance Ready-to-Feed | \$5.92 |
| 12.9 oz. Similac Lactose Free Advance Powder | \$14.74 |
| 13 oz. Similac Lactose Free Concentrate | \$4.59 |
| 32 oz. Similac Lactose Free Ready-to-Feed | \$5.49 |
| 12.9 oz. Similac Lactose Free Powdered | \$13.16 |
| 14 oz. Similac Lactose Free Powdered | \$14.26 |
| 12.8 oz. Similac Neosure Advance Powder | \$15.65 |
| 13 oz. Similac with Iron Concentrate | \$4.07 |
| 32 oz. Similac with Iron Ready-to-Feed | \$5.39 |
| 12.9 oz. Similac with Iron Powdered | \$12.95 \$14.15 |
| 14.1 oz. Similac with Iron Powdered | \$14.15 |

A store must permit purchase of WIC allowable foods that exceed the maximum allowable price by WIC participants using a WIC check; however, the amounts that exceed the maximum allowable price of any WIC allowable foods sold to WIC participants will be billed to the store on a quarterly basis in accordance with 28 Pa. Code § 1105.2 (relating to price adjustment).

Persons with a disability who require an alternative format of this listing (for example, large print, audiotape or Braille) should contact Chris Harr, Department of Health, Division of WIC, Room 604, Health and Welfare Building, Harrisburg, PA 17120, (717) 783-1289, for speech and/or hearing impaired persons, V/TT (717) 783-6514 or the Pennsylvania AT&T Relay Services at (800) 654-5984.

CALVIN B. JOHNSON, M.D., M.P.H., Secretary

[Pa.B. Doc. No. 03-2414. Filed for public inspection December 19, 2003, 9:00 a.m.]

DEPARTMENT OF LABOR AND INDUSTRY

Current Prevailing Wage Act Debarments

The following contractors have been determined to have intentionally violated the Pennsylvania Prevailing Wage Act (act) (43 P. S. §§ 165-1—165-17). This notice is published for the information and convenience of public bodies subject to the act. Under section 11(e) of the act (43 P. S. § 165-11(e)), these contractors or their firms, or any firms, corporations or partnerships in which these contractors or their firms have an interest, shall be awarded no contract for 3 years after the date listed.

ContractorAddressDate of
DebarmentP & J Construction
Company, Inc. a/k/a467 Squankum
Yellowbrook Road12/04/03P & J Roofing, Joann
Spampanato and Paul
SpampanatoFarmingdale, NJ

STEPHEN M. SCHMERIN, Secretary

[Pa.B. Doc. No. 03-2415. Filed for public inspection December 19, 2003, 9:00 a.m.]

Request for Proposals to Conduct Telephone Customer Satisfaction Surveys for Federally-Funded Workforce Development Programs

The Department of Labor and Industry (Department) is seeking a qualified vendor to provide ongoing customer satisfaction survey research services to gather customer satisfaction information from Pennsylvania CareerLink jobseeker customers.

This Request for Proposals (RFP) is for vendors who can provide customer telephone interview services and the necessary expertise in accordance with the activities described in Part IV—Work Statement of the RFP. These critical areas of expertise include: telephone survey administration, survey methodology, data collection and reporting. Also desirable is a demonstrated understanding of the Pennsylvania CareerLink system, the Workforce Investment Act and the Employment Service Labor Exchange requirements to measure performance and customer satisfaction and familiarity with the operations and customer needs.

Interested and qualified vendors are invited to submit a written proposal and cost projection by 2 p.m. on Friday, January, 23, 2004. Proposals received after that time and date will not be considered. There will be a preproposal conference on Friday, January 9, 2004, at 10 a.m. in the Labor & Industry Building, Room E-100, 7th and Forster Streets, Harrisburg, PA. At the preproposal conference, representatives from the Department will explain the background of the RFP, emphasize portions of the RFP considered especially important and answer written questions from attendees. Questions should be submitted by e-mail to Daniel Krynak at the following address by Friday, January 2, 2004. Questions may be asked from the floor at the preproposal conference if they are in writing and answers will be included in the written

response forwarded to all attending the preproposal conference.

RFP packages are available from the Department's Procurement Office. Individuals interested in receiving a copy of the RFP package should contact Daniel Krynak, Procurement Manager, Department of Labor and Industry, Labor and Industry Building, Room 210, 7th and Forster Streets, Harrisburg, PA 17120, (717) 783-0326, dkrynak@state.pa.us.

STEPHEN M. SCHMERIN, Secretary

[Pa.B. Doc. No. 03-2416. Filed for public inspection December 19, 2003, 9:00 a.m.]

DEPARTMENT OF REVENUE

Pennsylvania Magnificent 7's Instant Lottery Game

Under the State Lottery Law (72 P. S. §§ 3761-101— 3761-314) and 61 Pa. Code § 819.203 (relating to notice of instant game rules), the Secretary of Revenue hereby provides public notice of the rules for the following instant lottery game:

1. *Name:* The name of the game is Pennsylvania Magnificent 7's.

2. *Price:* The price of a Pennsylvania Magnificent 7's instant lottery game ticket is \$5.

3. Play Symbols:

(a) Each Pennsylvania Magnificent 7's instant lottery game ticket will contain seven play areas known as Game 1, Game 2, Game 3, Game 4, Game 5, Game 6 and Game 7. Each game is played separately.

(b) The play symbols and their captions located in the "Lucky Symbol" and "Your Symbols" area for Game 1 are: Money Bag Symbol (MNYBG), Pot of Gold Symbol (PTGLD), Rabbit Foot Symbol (RBTFT), Horse Shoe Symbol (SHOE), Star Symbol (STAR) and Diamond Symbol (DIMND).

(c) The play symbols and their captions located in the play areas for Game 2, Game 3, Game 5 and in the "Winning Number" and "Your Numbers" areas for Game 7 are: 1 (ONE), 2 (TWO), 3 (THREE), 4 (FOUR), 5 (FIVE), 6 (SIX), 7 (SEVEN), 8 (EIGHT), 9 (NINE), 10 (TEN), 11 (ELEVN) and 12 (TWLV).

(d) The play symbols and their captions located in the play area for Game 4 are: $$5^{.00}$ (FIV DOL), $$7^{.00}$ (SVN DOL), $$10^{.00}$ (TEN DOL), \$15\$ (FIFTN), \$17\$ (SVNTN), \$20\$ (TWENTY), \$27\$ (TWY SVN), \$775 (SVY SVN), \$117 (HUNSVNTN), \$777 (SNHNSVYSN), \$7,777 (7x4) and \$77,777 (7X5).

(e) The play symbols and their captions located in the "Fast Cash Bonus" area for Game 6 are: $57^{.00}$ (SVN DOL), $$10^{.00}$ (TEN DOL), \$15\$ (FIFTN), \$17\$ (SVNTN), \$20\$ (TWENTY), \$77\$ (SVY SVN), \$117 (HUNSVNTN) and NO BONUS (TRY AGAIN).

4. *Prize Play Symbols:* The prize play symbols and their captions located in the play areas for Game 1 and Game 7, and in the "Prize" areas for Game 2, Game 3 and Game 5 are: $$5^{.00}$ (FIV DOL), $$7^{.00}$ (SVN DOL), $$10^{.00}$

(TEN DOL), \$15\$ (FIFTN), \$17\$ (SVNTN), \$20\$ (TWENTY), \$27\$ (TWY SVN), \$77\$ (SVY SVN), \$117 (HUNSVNTN), \$777 (SNHNSVYSN), \$7,777 (7X4) and \$77,777 (7X5).

5. *Prizes:* The prizes that can be won in Game 1, Game 2, Game 3, Game 4, Game 5 and Game 7 are \$5, \$7, \$10, \$15, \$17, \$20, \$27, \$77, \$117, \$777, \$7,777 and \$77,777. The prizes that can be won in Game 6 are \$7, \$10, \$15, \$17, \$20, \$77 and \$117. A player can win up to six times on a ticket.

6. Approximate Number of Tickets Printed for the Game: Approximately 5,040,000 tickets will be printed for the Pennsylvania Magnificent 7's instant lottery game.

7. Determination of Prize Winners:

(a) Determination of prize winners for Game 1 are:

(1) Holders of tickets upon which any one of the "Your Symbols" play symbols matches the "Lucky Symbol" play symbol and a prize play symbol of \$77,777 (7X5) appears under the matching "Your Symbols" play symbol, on a single ticket, shall be entitled to a prize of \$77,777.

(2) Holders of tickets upon which any one of the "Your Symbols" play symbols matches the "Lucky Symbol" play symbol and a prize play symbol of \$7,777 (7X4) appears under the matching "Your Symbols" play symbol, on a single ticket, shall be entitled to a prize of \$7,777.

(3) Holders of tickets upon which any one of the "Your Symbols" play symbols matches the "Lucky Symbol" play symbol and a prize play symbol of \$777 (SNHNSVYSN) appears under the matching "Your Symbols" play symbol, on a single ticket, shall be entitled to a prize of \$777.

(4) Holders of tickets upon which any one of the "Your Symbols" play symbols matches the "Lucky Symbol" play symbol and a prize play symbol of \$117 (HUNSVNTN) appears under the matching "Your Symbols" play symbol, on a single ticket, shall be entitled to a prize of \$117.

(5) Holders of tickets upon which any one of the "Your Symbols" play symbols matches the "Lucky Symbol" play symbol and a prize play symbol of \$77\$ (SVY SVN) appears under the matching "Your Symbols" play symbol, on a single ticket, shall be entitled to a prize of \$77.

(6) Holders of tickets upon which any one of the "Your Symbols" play symbols matches the "Lucky Symbol" play symbol and a prize play symbol of \$27\$ (TWY SVN) appears under the matching "Your Symbols" play symbol, on a single ticket, shall be entitled to a prize of \$27.

(7) Holders of tickets upon which any one of the "Your Symbols" play symbols matches the "Lucky Symbol" play symbol and a prize play symbol of \$20\$ (TWENTY) appears under the matching "Your Symbols" play symbol, on a single ticket, shall be entitled to a prize of \$20.

(8) Holders of tickets upon which any one of the "Your Symbols" play symbols matches the "Lucky Symbol" play symbol and a prize play symbol of \$17\$ (SVNTN) appears under the matching "Your Symbols" play symbol, on a single ticket, shall be entitled to a prize of \$17.

(9) Holders of tickets upon which any one of the "Your Symbols" play symbols matches the "Lucky Symbol" play symbol and a prize play symbol of \$15\$ (FIFTN) appears under the matching "Your Symbols" play symbol, on a single ticket, shall be entitled to a prize of \$15. (10) Holders of tickets upon which any one of the "Your Symbols" play symbols matches the "Lucky Symbol" play symbol and a prize play symbol of $$10^{-00}$ (TEN DOL) appears under the matching "Your Symbols" play symbol, on a single ticket, shall be entitled to a prize of \$10.

(11) Holders of tickets upon which any one of the "Your Symbols" play symbols matches the "Lucky Symbol" play symbol and a prize play symbol of \$7^{.00} (SVN DOL) appears under the matching "Your Symbols" play symbol, on a single ticket, shall be entitled to a prize of \$7.

(12) Holders of tickets upon which any one of the "Your Symbols" play symbols matches the "Lucky Symbol" play symbol and a prize play symbol of 5^{00} (FIV DOL) appears under the matching "Your Symbols" play symbol, on a single ticket, shall be entitled to a prize of 5^{5} .

(b) Determination of prize winners for Game 2 and Game 3 are:

(1) Holders of tickets with two 7 (SEVEN) play symbols in the same play area and a prize play symbol of \$77,777 (7X5) appearing in the "Prize" area for that Game, on a single ticket, shall be entitled to a prize of \$77,777.

(2) Holders of tickets with two 7 (SEVEN) play symbols in the same play area and a prize play symbol of \$7,777 (7X4) appearing in the "Prize" area for that Game, on a single ticket, shall be entitled to a prize of \$7,777.

(3) Holders of tickets with two 7 (SEVEN) play symbols in the same play area and a prize play symbol of \$777 (SNHNSVYSN) appearing in the "Prize" area for that Game, on a single ticket, shall be entitled to a prize of \$777.

(4) Holders of tickets with two 7 (SEVEN) play symbols in the same play area and a prize play symbol of \$117 (HUNSVNTN) appearing in the "Prize" area for that Game, on a single ticket, shall be entitled to a prize of \$117.

(5) Holders of tickets with two 7 (SEVEN) play symbols in the same play area and a prize play symbol of \$77\$ (SVY SVN) appearing in the "Prize" area for that Game, on a single ticket, shall be entitled to a prize of \$77.

(6) Holders of tickets with two 7 (SEVEN) play symbols in the same play area and a prize play symbol of \$27\$ (TWY SVN) appearing in the "Prize" area for that Game, on a single ticket, shall be entitled to a prize of \$27.

(7) Holders of tickets with two 7 (SEVEN) play symbols in the same play area and a prize play symbol of \$20\$ (TWENTY) appearing in the "Prize" area for that Game, on a single ticket, shall be entitled to a prize of \$20.

(8) Holders of tickets with two 7 (SEVEN) play symbols in the same play area and a prize play symbol of \$17\$ (SVNTN) appearing in the "Prize" area for that Game, on a single ticket, shall be entitled to a prize of \$17.

(9) Holders of tickets with two 7 (SEVEN) play symbols in the same play area and a prize play symbol of \$15\$ (FIFTN) appearing in the "Prize" area for that Game, on a single ticket, shall be entitled to a prize of \$15.

(10) Holders of tickets with two 7 (SEVEN) play symbols in the same play area and a prize play symbol of $$10^{.00}$ (TEN DOL) appearing in the "Prize" area for that Game, on a single ticket, shall be entitled to a prize of \$10.

(11) Holders of tickets with two 7 (SEVEN) play symbols in the same play area and a prize play symbol of $\$7^{.00}$ (SVN DOL) appearing in the "Prize" area for that Game, on a single ticket, shall be entitled to a prize of \$7.

(12) Holders of tickets with two 7 (SEVEN) play symbols in the same play area and a prize play symbol of $$5^{.00}$ (FIV DOL) appearing in the "Prize" area for that Game, on a single ticket, shall be entitled to a prize of \$5.

(c) Determination of prize winners for Game 4 are:

(1) Holders of tickets with three matching play symbols of \$77,777 (7X5) in the play area, on a single ticket, shall be entitled to a prize of \$77,777.

(2) Holders of tickets with three matching play symbols of \$7,777 (7X4) in the play area, on a single ticket, shall be entitled to a prize of \$7,777.

(3) Holders of tickets with three matching play symbols of \$777 (SNHNSVYSN) in the play area, on a single ticket, shall be entitled to a prize of \$777.

(4) Holders of tickets with three matching play symbols of \$117 (HUNSVNTN) in the play area, on a single ticket, shall be entitled to a prize of \$117.

(5) Holders of tickets with three matching play symbols of \$77\$ (SVY SVN) in the play area, on a single ticket, shall be entitled to a prize of \$77.

(6) Holders of tickets with three matching play symbols of \$27\$ (TWY SVN) in the play area, on a single ticket, shall be entitled to a prize of \$27.

(7) Holders of tickets with three matching play symbols of \$20\$ (TWENTY) in the play area, on a single ticket, shall be entitled to a prize of \$20.

(8) Holders of tickets with three matching play symbols of \$17\$ (SVNTN) in the play area, on a single ticket, shall be entitled to a prize of \$17.

(9) Holders of tickets with three matching play symbols of \$15\$ (FIFTN) in the play area, on a single ticket, shall be entitled to a prize of \$15.

(10) Holders of tickets with three matching play symbols of 10^{-00} (TEN DOL) in the play area, on a single ticket, shall be entitled to a prize of 10.

(11) Holders of tickets with three matching play symbols of $7^{.00}$ (SVN DOL) in the play area, on a single ticket, shall be entitled to a prize of 7.

(12) Holders of tickets with three matching play symbols of $5^{.00}$ (FIV DOL) in the play area, on a single ticket, shall be entitled to a prize of 5.

(d) Determination of prize winners for Game 5 are:

(1) Holders of tickets with three matching 7 (SEVEN) play symbols in the same row, column or diagonal and a prize play symbol of \$77,777 (7X5) appearing in the "Prize" area for the Game, on a single ticket, shall be entitled to a prize of \$77,777.

(2) Holders of tickets with three matching 7 (SEVEN) play symbols in the same row, column or diagonal and a prize play symbol of \$7,777 (7X4) appearing in the "Prize" area for the Game, on a single ticket, shall be entitled to a prize of \$7,777.

(3) Holders of tickets with three matching 7 (SEVEN) play symbols in the same row, column or diagonal and a prize play symbol of \$777 (SNHNSVYSN) appearing in the "Prize" area for the Game, on a single ticket, shall be entitled to a prize of \$777.

(4) Holders of tickets with three matching 7 (SEVEN) play symbols in the same row, column or diagonal and a prize play symbol of \$117 (HUNSVNTN) appearing in the "Prize" area for the Game, on a single ticket, shall be entitled to a prize of \$117.

(5) Holders of tickets with three matching 7 (SEVEN) play symbols in the same row, column or diagonal and a prize play symbol of \$77\$ (SVY SVN) appearing in the "Prize" area for the Game, on a single ticket, shall be entitled to a prize of \$77.

(6) Holders of tickets with three matching 7 (SEVEN) play symbols in the same row, column or diagonal and a prize play symbol of \$27\$ (TWY SVN) appearing in the "Prize" area for the Game, on a single ticket, shall be entitled to a prize of \$27.

(7) Holders of tickets with three matching 7 (SEVEN) play symbols in the same row, column or diagonal and a prize play symbol of \$20\$ (TWENTY) appearing in the "Prize" area for the Game, on a single ticket, shall be entitled to a prize of \$20.

(8) Holders of tickets with three matching 7 (SEVEN) play symbols in the same row, column or diagonal and a prize play symbol of \$17\$ (SVNTN) appearing in the "Prize" area for the Game, on a single ticket, shall be entitled to a prize of \$17.

(9) Holders of tickets with three matching 7 (SEVEN) play symbols in the same row, column or diagonal and a prize play symbol of \$15\$ (FIFTN) appearing in the "Prize" area for the Game, on a single ticket, shall be entitled to a prize of \$15.

(10) Holders of tickets with three matching 7 (SEVEN) play symbols in the same row, column or diagonal and a prize play symbol of $$10^{.00}$ (TEN DOL) appearing in the "Prize" area for the Game, on a single ticket, shall be entitled to a prize of \$10.

(11) Holders of tickets with three matching 7 (SEVEN) play symbols in the same row, column or diagonal and a prize play symbol of $\$7^{.00}$ (SVN DOL) appearing in the "Prize" area for the Game, on a single ticket, shall be entitled to a prize of \$7.

(12) Holders of tickets with three matching 7 (SEVEN) play symbols in the same row, column or diagonal and a prize play symbol of $$5^{.00}$ (FIV DOL) appearing in the "Prize" area for the Game, on a single ticket, shall be entitled to a prize of \$5.

(e) Determination of prize winners for Game 6 are:

(1) Holders of tickets with a \$117 (HUNSVNTN) play symbol in the "Fast Cash Bonus" area, on a single ticket, shall be entitled to a prize of \$117.

(2) Holders of tickets with a \$77\$ (SVY SVN) play symbol in the "Fast Cash Bonus" area, on a single ticket, shall be entitled to a prize of \$77.

(3) Holders of tickets with a \$20\$ (TWENTY) play symbol in the "Fast Cash Bonus" area, on a single ticket, shall be entitled to a prize of \$20.

(4) Holders of tickets with a \$17\$ (SVNTN) play symbol in the "Fast Cash Bonus" area, on a single ticket, shall be entitled to a prize of \$17.

(5) Holders of tickets with a \$15\$ (FIFTN) play symbol in the "Fast Cash Bonus" area, on a single ticket, shall be entitled to a prize of \$15.

(6) Holders of tickets with a $\$10^{.00}$ (TEN DOL) play symbol in the "Fast Cash Bonus" area, on a single ticket, shall be entitled to a prize of \$10.

(7) Holders of tickets with a \$7^{.00} (SVN DOL) play symbol in the "Fast Cash Bonus" area, on a single ticket, shall be entitled to a prize of \$7.

(f) Determination of prize winners for Game 7 are:

(1) Holders of tickets upon which any one of the "Your Numbers" play symbols matches the "Winning Number" play symbol and a prize play symbol of \$77,777 (7X5) appears under the matching "Your Numbers" play symbol, on a single ticket, shall be entitled to a prize of \$77,777.

(2) Holders of tickets upon which any one of the "Your Numbers" play symbols matches the "Winning Number" play symbol and a prize play symbol of \$7,777 (7X4) appears under the matching "Your Numbers" play symbol, on a single ticket, shall be entitled to a prize of \$7,777.

(3) Holders of tickets upon which any one of the "Your Numbers" play symbols matches the "Winning Number" play symbol and a prize play symbol of \$777 (SNHNSVYSN) appears under the matching "Your Numbers" play symbol, on a single ticket, shall be entitled to a prize of \$777.

(4) Holders of tickets upon which any one of the "Your Numbers" play symbols matches the "Winning Number" play symbol and a prize play symbol of \$117 (HUNSVNTN) appears under the matching "Your Numbers" play symbol, on a single ticket, shall be entitled to a prize of \$117.

(5) Holders of tickets upon which any one of the "Your Numbers" play symbols matches the "Winning Number" play symbol and a prize play symbol of \$77\$ (SVY SVN) appears under the matching "Your Numbers" play symbol, on a single ticket, shall be entitled to a prize of \$77.

(6) Holders of tickets upon which any one of the "Your Numbers" play symbols matches the "Winning Number" play symbol and a prize play symbol of \$27\$ (TWY SVN) appears under the matching "Your Numbers" play symbol, on a single ticket, shall be entitled to a prize of \$27.

(7) Holders of tickets upon which any one of the "Your Numbers" play symbols matches the "Winning Number" play symbol and a prize play symbol of \$20\$ (TWENTY) appears under the matching "Your Numbers" play symbol, on a single ticket, shall be entitled to a prize of \$20.

(8) Holders of tickets upon which any one of the "Your Numbers" play symbols matches the "Winning Number" play symbol and a prize play symbol of \$17\$ (SVNTN) appears under the matching "Your Numbers" play symbol, on a single ticket, shall be entitled to a prize of \$17.

(9) Holders of tickets upon which any one of the "Your Numbers" play symbols matches the "Winning Number" play symbol and a prize play symbol of \$15\$ (FIFTN) appears under the matching "Your Numbers" play symbol, on a single ticket, shall be entitled to a prize of \$15.

(10) Holders of tickets upon which any one of the "Your Numbers" play symbols matches the "Winning Number" play symbol and a prize play symbol of \$10^{.00} (TEN DOL) appears under the matching "Your Numbers" play symbol, on a single ticket, shall be entitled to a prize of \$10.

(11) Holders of tickets upon which any one of the "Your Numbers" play symbols matches the "Winning Number" play symbol and a prize play symbol of \$7^{.00} (SVN DOL) appears under the matching "Your Numbers" play symbol, on a single ticket, shall be entitled to a prize of \$7.

(12) Holders of tickets upon which any one of the "Your Numbers" play symbols matches the "Winning Number" play symbol and a prize play symbol of \$5^{.00} (FIV DOL) appears under the matching "Your Numbers" play symbol, on a single ticket, shall be entitled to a prize of \$5.

8. Number and Description of Prizes and Approximate Odds: The following table sets forth the approximate number of winners, amounts of prizes and approximate odds of winning:

Approximate No of

| Win With Prize(s) of: Win Approxima | ate Odds Winners Per 5,040,000 Tickets |
|---|---|
| \$5 \$5 1:9.84 | 512,400 |
| \$7 \$7 1:300 | 16,800 |
| \$7 (Fast Cash) \$7 1:21.43 | 235,200 |
| \$5 × 2 \$10 1:85.71 | 58,800 |
| \$10 \$10 1:300 | 16,800 |
| \$10 (Fast Cash) \$10 1:600 | 8,400 |
| \$5 × 3 \$15 1:600 | 8,400 |
| \$10 + \$5 \$15 1:600 | 8,400 |
| \$15 \$15 1:600 | 8,400 |
| \$15 (Fast Cash) \$15 1:300 | 16,800 |
| \$10 + \$7 \$17 1:300 | 16,800 |
| \$17 (Fast Cash) \$17 1:46.15 | 109,200 |
| \$17 \$17 1:120 | 42,000 |
| \$5 × 4 \$20 1:200 | 25,200 |
| \$10 × 2 \$20 1:300 | 16,800 |
| \$20 \$20 1:300 | 16,800 |
| \$20 (Fast Cash) \$20 1:200 | 25,200 |
| $17 (Fast Cash) + 20 \times 3$ $77 $ 1:240 | 21,000 |
| $\$27 + \10×5 $\$77$ 1:240 | 21,000 |
| \$77 \$77 1:240 | 21,000 |
| \$77 (Fast Cash) \$77 1:240 | 21,000 |
| 117 (Fast Cash) + 20×5 117 $117,143$ | 294 |
| \$10 × 4 + \$77 \$117 1:17,143 | 294 |
| \$20 × 2 + \$77 \$117 1:17,143 | 294 |
| \$117 \$117 1:20,000 | 252 |
| \$117 (Fast Cash) \$117 1:17,143 | 294 |

| Win With Prize(s) of: | Win | Approximate Odds | <i>Approximate No. of Winners Per 5,040,000 Tickets</i> |
|-----------------------|----------|------------------|---|
| \$777 | \$777 | 1:240,000 | 21 |
| \$7,777 | \$7,777 | 1:360,000 | 14 |
| \$77,777 | \$77,777 | 1:720,000 | 7 |

Game 1—When any of "Your Symbols" match the "Lucky Symbol," win prize shown under the matching symbol.

Game 2—Get 2 "7" symbols, win prize shown.

Game 3—Get 2 "7" symbols, win prize shown.

Game 4—Get 3 like amounts, win that prize.

Game 5—Get 3 "7" symbols in a row, column or diagonal, win prize shown.

Game 6-Reveal prize amount between \$7 and \$117 in "Fast Cash Bonus" and win that prize.

Game 7—When any of "Your Numbers" match the "Winning Number," win prize shown under the matching number.

9. *Retailer Incentive Awards:* The Lottery may conduct a separate Retailer Incentive Game for retailers who sell Pennsylvania Magnificent 7's instant lottery game tickets. The conduct of the game will be governed by 61 Pa. Code § 819.222 (relating to retailer bonuses and incentives).

10. Unclaimed Prize Money: For a period of 1 year from the announced close of Pennsylvania Magnificent 7's, prize money from winning Pennsylvania Magnificent 7's instant lottery game tickets will be retained by the Secretary for payment to the persons entitled thereto. If no claim is made within 1 year of the announced close of the Pennsylvania Magnificent 7's instant lottery game, the right of a ticket holder to claim the prize represented by the ticket, if any, will expire and the prize money will be paid into the State Lottery Fund and used for purposes provided for by statute.

11. Governing Law: In purchasing a ticket, the customer agrees to comply with and abide by the State Lottery Law (72 P. S. §§ 3761-101-3761-314), the regulations contained in 61 Pa. Code Part V (relating to State Lotteries) and the provisions contained in this notice.

12. Termination of the Game: The Secretary may announce a termination date, after which no further tickets from this game may be sold. The announcement will be disseminated through media used to advertise or promote Pennsylvania Magnificent 7's or through normal communications methods.

GREGORY C. FAJT, Secretary [Pa.B. Doc. No. 03-2417. Filed for public inspection December 19, 2003, 9:00 a.m.]

Realty Transfer Tax Revised; 2002 Common Level Ratio Real Estate Valuation Factors

The following real estate valuation factors are based on sales data compiled by the State Tax Equalization Board in 2002. These factors are the mathematical reciprocals of the actual common level ratio. For Pennsylvania Realty Transfer Tax purposes, these factors are applicable for documents accepted from January 1, 2004, to June 30, 2004. The date of acceptance of a document is rebuttably presumed to be its date of execution, that is, the date specified in the body of the document as the date of the instrument (61 Pa. Code § 91.102 (relating to acceptance of documents)).

| | Revised |
|-----------|---------------------------|
| County | Common Level Ratio Factor |
| *Sullivan | 1.00 |

*Adjusted by the Department of Revenue to reflect assessment base change effective January 1, 2004.

GREGORY C. FAJT,

Secretary

[Pa.B. Doc. No. 03-2418. Filed for public inspection December 19, 2003, 9:00 a.m.]

FISH AND BOAT COMMISSION

Designation of Wild Trout Streams

Under 58 Pa. Code § 57.11 (relating to listing of wild trout streams), it is the policy of the Fish and Boat Commission (Commission) to accurately identify and classify stream sections supporting naturally reproducing populations of trout as wild trout stream sections. The list of a stream section as a wild trout stream section is a biological designation that does not determine how it is managed. The Commission uses many factors in determining the appropriate management of streams. The Commission's Fisheries Management Division maintains the list of wild trout streams. The Executive Director, with the approval of the Commission, will from time-to-time publish the list of wild trout streams in the *Pennsylvania Bulletin.*

At the next Commission meeting on January 26 and 27, 2004, the Commission will consider the following list of wild trout streams. Persons with comments, objections or suggestions concerning the classification of the streams listed may submit them in writing to Executive Director, Fish and Boat Commission, P. O. Box 67000, Harrisburg, PA 17106-7000, within 30 days after publication of this notice in the *Pennsylvania Bulletin*. Comments submitted by facsimile will not be accepted.

Comments also may be submitted to ra-pfbcregs@state.pa.us. A subject heading of the proposal and a return name and address must be included in each transmission. In addition, all electronic comments must be contained in the text of the transmission, not in an attachment. If an acknowledgment of electronic comments is not received by the sender within 2 working days, the comments should be retransmitted to ensure receipt.

DENNIS T. GUISE, Deputy Executive Director

| | | | Deputy Executive Director |
|-----------|--------------------------|----------------------------------|---|
| COUNTY | STREAM NAME | TRIBUTARY TO | SECTION LIMITS |
| Adams | Latimore Creek | Bermudian Creek | Headwaters downstream to mouth |
| Adams | Little Marsh Creek | Marsh Creek | Headwaters downstream to T-315 |
| Adams | Marsh Creek | Monocacy River | Headwaters downstream to SR0030 |
| Adams | Opossum Creek | Conewago Creek | Headwaters downstream to mouth |
| Adams | Stillhouse Run | Conococheague Creek | Headwaters downstream to mouth |
| Allegheny | Allegheny River | Ohio River | Headwater downstream to confluence with Allegheny Portage Creek |
| Armstrong | Bullock Run | North Fork Pine Creek | Headwaters downstream to mouth |
| Armstrong | Crooked Creek | Allegheny River | Headwaters to confluence with Pine Run |
| Armstrong | Glade Run | Allegheny River | Headwaters downstream to mouth |
| Armstrong | North Fork Pine Creek | Pine Creek | Headwaters downstream to mouth |
| Armstrong | Pine Run | Sugar Creek | Headwaters downstream to mouth |
| Armstrong | Scrubgrass Creek | Mahoning Creek | Headwaters downstream to mouth |
| Armstrong | Snyders Run | Allegheny River | Headwaters downstream to mouth |
| Bedford | Bear Run | Maple Run | Headwaters downstream to mouth |
| Bedford | Beaver Creek | Yellow Creek | Headwaters downstream to mouth |
| Bedford | Bobs Creek | Dunning Creek | Headwaters downstream to mouth |
| Bedford | Brush Creek | Raystown Branch Juniata River | Headwaters downstream to Bedford County Line |
| Bedford | Cove Creek | Raystown Branch Juniata River | Headwaters downstream to mouth |
| Bedford | Maple Run | Yellow Creek | Headwaters downstream to mouth |
| Bedford | Ottown Run | Cove Creek | Headwaters downstream to mouth |
| Bedford | Potter Creek | Yellow Creek | Headwaters downstream to mouth |
| Bedford | Rhodes Run | Bobs Creek | Headwaters downstream to mouth |
| Bedford | Sherman Valley Run | Raystown Branch Juniata River | Headwaters downstream to mouth |
| Bedford | Sweet Root Creek | Town Creek | Headwaters downstream to mouth |
| Bedford | Sweet Root Run | Sweet Root Creek | Headwaters downstream to mouth |
| Bedford | Three Springs Run | Yellow Creek | Headwaters downstream to mouth |
| Bedford | Wallacks Branch | Bobs Creek | Headwaters downstream to mouth |
| Bedford | Yellow Creek | Raystown Branch Juniata River | Headwaters downstream to SR0026 bridge |
| Berks | Allegheny Creek | Schuylkill River | Sleepy Hollow Run downstream to T342 Gunhart Rd. |
| Berks | Angelica Creek | Schuylkill River | SR 3003 Bdg downstream to Angelica Lake |
| Berks | Antietam Creek | Schuylkill River | Headwaters downstream to 1st unnamed tributary downstream from T434 Gibralter Rd. |
| Berks | Beaver Run | Hay Creek | Headwaters downstream to mouth |
| Berks | Bieber Creek | Manatawny Creek | SR 12 @ Boyer's Junction downstream to mouth |
| Berks | Cacoosing Creek | Tulpehocken Creek | SR 3012 Mountain Home Rd. downstream to mouth |
| Berks | Furnace Creek | Maiden Creek | Headwaters downstream to a point 930 m. upstream of SR 4044 Mountain Rd. |
| Berks | Furnace Creek | Spring Creek | Headwaters downstream to mouth |

| COUNTY | STREAM NAME | TRIBUTARY TO | SECTION LIMITS |
|--------|---------------------------------------|---------------------------|---|
| Berks | Furnace Creek | Little Manatawny Creek | Headwaters downstream to T454 Water St. |
| Berks | Furnace Run | Manatawny Creek | Headwaters downstream to mouth |
| Berks | Hay Creek | Schuylkill River | Headwaters downstream to mouth |
| Berks | Hospital Creek | Spring Creek | Headwaters downstream to mouth |
| Berks | Indian Corn Creek | Schuylkill River | Headwaters downstream to mouth |
| Berks | Ironstone Creek | Manatawny Creek | Headwaters downstream to SR 2045 |
| Berks | Laurel Run | Schuylkill River | Headwaters downstream to a point 1.3 km upstream from SR 222 |
| Berks | Little Manatawny Creek | Manatawny Creek | Point approx. 100 m. upstream from Snyder Rd. downstream to mouth |
| Berks | Little Sacony Creek | Sacony Creek | Headwaters downstream to mouth |
| Berks | Mill Creek | Sacony Creek | 500 m upstream from T799 downstream to mouth |
| Berks | Mill Creek | Little Swatara Creek | Headwaters downstream to T-674 |
| Berks | Monocacy Creek | Schuylkill River | Headwaters downstream to SR 562 |
| Berks | Moselem Creek | Maiden Creek | Headwaters downstream to mouth |
| Berks | Northkill Creek | Tulpehocken Creek | Headwaters downstream to Ltl. Northkill Creek |
| Berks | Ontelaunee Creek | Maiden Creek | Headwaters downstream to SR 4024 |
| Berks | Oysterville Creek | Manatawny Creek | Headwaters downstream to T615 |
| Berks | Peters Creek | Maiden Creek | Headwaters downstream to mouth |
| Berks | Pine Creek | Maiden Creek | Headwaters downstream to mouth |
| Berks | Pine Creek | Manatawny Creek | Headwaters downstream to mouth |
| Berks | Plum Creek | Tulpehocken Creek | Spring 351 m upstream from Reber's Bridge Rd. downstream to mouth |
| Berks | Sacony Creek | Maiden Creek | Headwaters downstream to T506 Saucony Bridge |
| Berks | Sixpenny Creek | Schuylkill River | Headwaters downstream to mouth |
| Berks | Sleepy Hollow Run | Allegheny Creek | Headwaters downstream to mouth |
| Berks | Spring Creek | Tulpehocken Creek | Headwaters downstream to mouth |
| Berks | Trout Run | Manatawny Creek | Headwaters downstream to mouth |
| Berks | Tulpehocken Creek | Schuylkill River | Headwaters downstream to T580 Mill Ave. @ Myerstown |
| Berks | Unt (Packwechen Run) | Perkiomen Creek | Headwaters downstream to mouth |
| Berks | Unt Monocacy Ck (Alsace T-539) | Monocacy Creek | Headwaters downstream to mouth |
| Berks | Unt Perkiomen Ck W Br | Perkiomen Creek, W Br | Headwaters downstream to mouth |
| Berks | Unt Pine Ck (Eckville) | Pine Creek | Headwaters downstream to mouth |
| Berks | Unt Schuylkill R (W of Unionville) | Schuylkill River | Headwaters downstream to mouth |
| Berks | Unt Sixpenny Ck | Sixpenny Creek | Headwaters downstream to mouth |
| Berks | Unt Tulpehocken (Womelsdorf) | Tulpehocken Creek | Headwaters downstream to mouth |
| Berks | Unt Willow Ck (Rt. 73) | Willow Creek | Headwaters downstream to mouth |
| Berks | West Branch Pine Creek | Pine Creek | Headwaters downstream to mouth |
| Berks | Willow Creek | Maiden Creek | Headwaters downstream to SR 1010; 375 m. upstream from T707 downstream to mouth |
| Berks | Wyomissing Creek | Schuylkill River | Dam near Mohnton's southern boundary downstream to mouth |
| Blair | Mulligan Hollow | Tipton Run | Headwaters downstream to mouth |
| Blair | Adams Run | Blair Run | Headwaters downstream to mouth |

PENNSYLVANIA BULLETIN, VOL. 33, NO. 51, DECEMBER 20, 2003

6294

| COUNTY | STREAM NAME | TRIBUTARY TO | SECTION LIMITS |
|----------|----------------------------|------------------------------------|-------------------------------------|
| Blair | Bald Eagle Creek | Little Juniata River | Headwaters downstream to mouth |
| Blair | Beaverdam Creek | Frankstown Branch Juniata River | Headwaters downstream to mouth |
| Blair | Bells Gap Run | Little Juniata River | Headwaters downstream to mouth |
| Blair | Big Fill Run | Bald Eagle Creek | Headwaters downstream to mouth |
| Blair | Blair Run | Blair Gap Run | Headwaters downstream to mouth |
| Blair | Boiling Spring Run | Beaverdam Creek | Headwaters downstream to mouth |
| Blair | Cabbage Creek | Halter Creek | Headwaters downstream to mouth |
| Blair | Canoe Creek | Frankstown Branch Juniata River | Headwaters downstream to Canoe Lake |
| Blair | Clover Creek | Frankstown Branch Juniata River | Headwaters downstream to mouth |
| Blair | Fox Run | Frankstown Branch Juniata River | Headwaters downstream to mouth |
| Blair | Halter Creek | Frankstown Branch Juniata River | Headwaters downstream to mouth |
| Blair | Loup Run | Tipton Run | Headwaters downstream to mouth |
| Blair | Mill Run | Beaverdam Branch | Headwaters downstream to mouth |
| Blair | Piney Creek | Frankstown Branch Juniata River | Headwaters downstream to mouth |
| Blair | Redlick Run | Adams Run | Headwaters downstream to mouth |
| Blair | Sandy Run | Little Juniata River | Headwaters downstream to mouth |
| Blair | South Poplar Run | Frankstown Branch Juniata River | Headwaters downstream to mouth |
| Blair | Three Springs Run | Tipton Run | Headwaters downstream to mouth |
| Blair | Tipton Run | Little Juniata River | Headwaters downstream to mouth |
| Blair | Vanscoyoc Run | Bald Eagle Creek | Headwaters downstream to mouth |
| Bradford | Deep Hollow | Millstone Creek | Headwaters downstream to mouth |
| Bradford | Bull Run | Schrader Creek | Headwaters downstream to mouth |
| Bradford | Chilson Run | Millstone Creek | Headwaters downstream to mouth |
| Bradford | Foster Branch Sugar Run | Sugar Run | T-414 downstream to mouth |
| Bradford | Kent Run | South Branch Towanda Creek | Headwaters downstream to mouth |
| Bradford | Ladds Creek | South Branch Towanda Creek | Headwaters downstream to mouth |
| Bradford | Little Schrader Creek | Schrader Creek | Marsh Creek downstream to mouth |
| Bradford | Lye Run | Schrader Creek | Headwaters downstream to mouth |
| Bradford | Marsh Run | Little Schrader Creek | Headwaters downstream to mouth |
| Bradford | McCraney Run | Little Schrader Creek | Headwaters downstream to mouth |
| Bradford | Millstone Creek | Schrader Creek | Headwaters downstream to mouth |
| Bradford | Nates Run | Schrader Creek | Headwaters downstream to mouth |
| Bradford | Panther Lick Creek | Sugar Run Creek | Headwaters downstream to mouth |
| Bradford | Pine Swamp Run | Lye Run | Headwaters downstream to mouth |
| Bradford | Rollinson Run | Schrader Creek | Headwaters downstream to mouth |
| Bradford | Satterlee Run | South Branch Towanda Creek | Headwaters downstream to mouth |
| Bradford | Schrader Creek | Towanda Creek | Headwaters downstream to Bull Run |
| Bradford | Seeley Creek | Chemung River | Headwaters downstream to mouth |
| Bradford | Sugar Run | Schrader Creek | Headwaters downstream to mouth |
| Bradford | Swamp Run | Little Schrader Creek | Headwaters downstream to mouth |

| COUNTY | STREAM NAME | TRIBUTARY TO | SECTION LIMITS |
|----------|--|--------------------------------------|---|
| Bradford | Turnip Patch Run | McCraney Run | Headwaters downstream to mouth |
| Bucks | Cooks Creek | Delaware River | T485 Township Rd. downstream to mouth |
| Bucks | Gallows Run | Delaware River | Headwaters downstream to mouth |
| Bucks | UNT Cooks Ck (along Slifer Val. Rd) | Cooks Creek | Headwaters downstream to mouth |
| Bucks | Unt Cooks Ck (Coon Hollow Rn) | Cooks Creek | Headwaters downstream to mouth |
| Bucks | Unt Cooks Ck (Silver Ck) | Cooks Creek | Headwaters downstream to mouth |
| Bucks | Watson Creek | Mill Creek | Headwaters downstream to mouth |
| Butler | Unnamed Trib | Silver Creek | Headwaters downstream to mouth |
| Butler | Silver Creek | Bear Creek | Headwaters downstream to mouth |
| Butler | Stony Run | Connoquenessing Creek | Headwaters downstream to mouth |
| Cambria | Coon Hollow | South Fork Little Conemaugh River | Headwaters downstream to mouth |
| Cambria | Dividing Hollow | Bens Creek | Headwaters downstream to mouth |
| Cambria | Bear Wallow Run | South Fork Little Conemaugh River | Headwaters downstream to mouth |
| Cambria | Beaverdam Run | Clearfield Creek | Headwaters downstream to mouth |
| Cambria | Beaverdam Run | South Fork Little Conemaugh River | Headwaters downstream to mouth |
| Cambria | Bens Creek | Little Conemaugh River | Headwaters downstream to mouth |
| Cambria | Big Cedar Run | Beaverdam Run | Headwaters downstream to mouth |
| Cambria | Birch Run | Laurel Run | Headwaters downstream to mouth |
| Cambria | Bottle Run | South Fork Little Conemaugh River | Headwaters downstream to mouth |
| Cambria | Carney Run | North Branch Blacklick Creek | Headwaters downstream to mouth |
| Cambria | Custer Run | Saltlick Run | Headwaters downstream to mouth |
| Cambria | Duclos Run | Chest Creek | Headwaters downstream to mouth |
| Cambria | Kane Run | Trout Run | Headwaters downstream to mouth |
| Cambria | Killbuck Run | Beaverdam Run | Headwaters downstream to mouth |
| Cambria | Laurel Lick Run | Chest Creek | Headwaters downstream to mouth |
| Cambria | Laurel Run | Clearfield Creek | Headwaters downstream to mouth |
| Cambria | Laurel Run | Conemaugh River | Headwaters downstream to mouth |
| Cambria | Laurel Run | South Fork Little Conemaugh River | Headwaters downstream to mouth |
| Cambria | Little Killbuck Run | Killbuck Run | Headwaters downstream to mouth |
| Cambria | Little Mill Creek | Mill Creek | Headwaters downstream to mouth |
| Cambria | Little Paint Creek | Paint Creek | Elton Sportsmens Club Dam downstream to T305 bridge |
| Cambria | Little Saltlick Run | Saltlick Run | Headwaters downstream to mouth |
| Cambria | Moss Creek | West Branch Susquehanna River | Headwaters downstream to mouth |
| Cambria | Mud Run | Laurel Run | Headwaters downstream to mouth |
| Cambria | Otto Run | South Fork Little Conemaugh River | Headwaters downstream to mouth |
| Cambria | Rachel Run | South Fork Little Conemaugh River | Headwaters downstream to mouth |
| Cambria | Red Run | Laurel Run | Headwaters downstream to mouth |
| Cambria | Rock Run | Chest Creek | Headwaters downstream to mouth |
| Cambria | Saltlick Run | Little Conemaugh River | Headwaters downstream to mouth |

6296

| COUNTY | STREAM NAME | TRIBUTARY TO | SECTION LIMITS |
|---------|--------------------------------------|--------------------------------------|--------------------------------|
| Cambria | Sandy Run | Clearfield Creek | Headwaters downstream to mouth |
| Cambria | Sandy Run | South Fork Little Conemaugh River | Headwaters downstream to mouth |
| Cambria | South Fork Little Conemaugh River | 8 | Headwaters downstream to mouth |
| Cambria | Stewart Run | South Branch Blacklick Creek | Headwaters downstream to mouth |
| Cambria | Sulphur Creek | Otto Run | Headwaters downstream to mouth |
| Cambria | Trout Run | Little Conemaugh River | Headwaters downstream to mouth |
| Cambria | Wildcat Run | Laurel Run | Headwaters downstream to mouth |
| Cameron | Al Wright Hollow | Clear Creek | Headwaters downstream to mouth |
| Cameron | Archie Bark Hollow | Mix Run | Headwaters downstream to mouth |
| Cameron | Beldin Hollow | East Branch Hicks Run | Headwaters downstream to mouth |
| Cameron | Big Basin Hollow | West Branch Hicks Run | Headwaters downstream to mouth |
| Cameron | Big Spring Draft | Wykoff Run | Headwaters downstream to mouth |
| Cameron | Bingman Hollow | Bobby Run | Headwaters downstream to mouth |
| Cameron | Bog Ore Hollow | Wykoff Run | Headwaters downstream to mouth |
| Cameron | Bucher Hollow | Salt Run | Headwaters downstream to mouth |
| Cameron | Chadwick Draft | Cooks Run | Headwaters downstream to mouth |
| Cameron | Climax Hollow | Sinnemahoning Portage Creek | Headwaters downstream to mouth |
| Cameron | Colbert Hollow | Hunts Run | Headwaters downstream to mouth |
| Cameron | Cooney Hollow | Lushbaugh Run | Headwaters downstream to mouth |
| Cameron | Cow Hollow | Cooks Run | Headwaters downstream to mouth |
| Cameron | Deloy Hollow | Hunts Run | Headwaters downstream to mouth |
| Cameron | Dry Hollow | East Branch Hicks Run | Headwaters downstream to mouth |
| Cameron | Eighteen Hollow | Left Branch Cooks Run | Headwaters downstream to mouth |
| Cameron | Eleven Hollow | Cooks Run | Headwaters downstream to mouth |
| Cameron | Foley Draft | Gore Draft | Headwaters downstream to mouth |
| Cameron | Ford Hollow | Right Branch Cooks Run | Headwaters downstream to mouth |
| Cameron | Fourmile Hollow | North Creek | Headwaters downstream to mouth |
| Cameron | Gore Draft | Wykoff Run | Headwaters downstream to mouth |
| Cameron | High Dry Hollow | Cooks Run | Headwaters downstream to mouth |
| Cameron | Horsehead Hollow | Mix Run | Headwaters downstream to mouth |
| Cameron | Jerry Lick Draft | Upper Jerry Run | Headwaters downstream to mouth |
| Cameron | Jordan Hollow | West Branch Hicks Run | Headwaters downstream to mouth |
| Cameron | Laurel Draft | Wykoff Run | Headwaters downstream to mouth |
| Cameron | Little Dry Hollow | Beldin Hollow | Headwaters downstream to mouth |
| Cameron | Little Fork Draft | Mix Run | Headwaters downstream to mouth |
| Cameron | Lockwood Hollow | Bobby Run | Headwaters downstream to mouth |
| Cameron | Mason Hollow | Clear Creek | Headwaters downstream to mouth |
| Cameron | Moore Draft | Hunts Run | Headwaters downstream to mouth |
| Cameron | Oil Well Hollow | North Creek | Headwaters downstream to mouth |
| Cameron | Owl Hollow | First Fork Sinnemahoning Creek | Headwaters downstream to mouth |

| 629 | 98 |
|-----|----|
|-----|----|

| COUNTY | STREAM NAME | TRIBUTARY TO | SECTION LIMITS |
|--------------------------|---|---|--|
| <i>COUNTY</i> Cameron | STREAM NAME Panther Lick Hollow | Salt Run | SECTION LIMITS Headwaters downstream to mouth |
| Cameron | Poormans Draft | Grove Run | Headwaters downstream to mouth |
| Cameron | Poormans Drait Post Hollow | Clear Creek | Headwaters downstream to mouth |
| Cameron | Rakestraw Hollow | West Branch | Headwaters downstream to mouth |
| Califerni | Rakestraw Honow | Hicks Run | Treatwaters downstream to mouth |
| Cameron | Rednor Hollow | Salt Run | Headwaters downstream to mouth |
| Cameron | Rocky Draft | Bobby Run | Headwaters downstream to mouth |
| Cameron | Russell Hollow | Salt Run | Headwaters downstream to mouth |
| Cameron | Six And One Half Mile Hollow | North Creek | Headwaters downstream to mouth |
| Cameron | Smoke Draft | Lower Jerry Run | Headwaters downstream to mouth |
| Cameron | Smoke Draft | Lower Three Runs | Headwaters downstream to mouth |
| Cameron | Sugar Bush Hollow | West Branch Hicks Run | Headwaters downstream to mouth |
| Cameron | Twelve Hollow | Cooks Run | Headwaters downstream to mouth |
| Cameron | Twenty Hollow | North Creek | Headwaters downstream to mouth |
| Cameron | Upper Pine Draft | Upper Pine Hollow | Headwaters downstream to mouth |
| Cameron | Upper Pine Hollow | Wykoff Run | Headwaters downstream to mouth |
| Cameron | Wheatfield Hollow | Salt Run | Headwaters downstream to mouth |
| Cameron | Whippoorwill Hollow | Bigger Run | Headwaters downstream to mouth |
| Cameron | White Oak Draft | Wykoff Run | Headwaters downstream to mouth |
| Cameron | Arksill Run | First Fork Sinnemahoning Creek | Headwaters downstream to mouth |
| Cameron | Barr Run | North Creek | Headwaters downstream to mouth |
| Cameron | Bell Run | East Branch Hicks Run | Headwaters downstream to mouth |
| Cameron | Bobby Run | Driftwood Branch Sinnemahoning Creek | Headwaters downstream to mouth |
| Cameron | Brewer Fork | Elk Fork | Headwaters downstream to mouth |
| Cameron | Britton Run | Driftwood Branch Sinnemahoning Creek | Headwaters downstream to mouth |
| Cameron | Bronson Run | First Fork Sinnemahoning Creek | Headwaters downstream to mouth |
| Cameron | Brooks Run | First Fork Sinnemahoning Creek | Headwaters downstream to mouth |
| Cameron | Canoe Run | Driftwood Branch Sinnemahoning Creek | Headwaters downstream to mouth |
| Cameron | Chop Run | Clear Creek | Headwaters downstream to mouth |
| Cameron | Clear Creek | Driftwood Branch Sinnemahoning Creek | Headwaters downstream to mouth |
| Cameron | Cooks Run | Driftwood Branch Sinnemahoning Creek | Headwaters downstream to mouth |
| Cameron | Cowley Run | Sinnemahoning Portage Creek | Headwaters downstream to mouth |
| Cameron | Dells Run | Cooks Run | Headwaters downstream to mouth |
| Cameron | Driftwood Branch Sinnemahoning Creek | Sinnemahoning Creek | Headwaters to Delayed Harvest Area |
| Cameron | East Branch Cowley Run | Cowley Run | Headwaters downstream to mouth |
| Cameron | Elk Fork | Driftwood Branch Sinnemahoning Creek | Headwaters downstream to mouth |
| Cameron | Ellicott Run | First Fork Sinnemahoning Creek | Headwaters downstream to mouth |

| COUNTY | STREAM NAME | TRIBUTARY TO | SECTION LIMITS |
|---------|-----------------------------------|---|---|
| Cameron | Finley Run | Sterling Run | Headwaters to 3.4 km upstream of mouth. |
| Cameron | First Fork Sinnemahoning Creek | Sinnemahoning Creek | Headwaters to Freeman Run. |
| Cameron | Fivemile Run | North Creek | Headwaters downstream to mouth |
| Cameron | Fourmile Run | Sinnemahoning Portage Creek | Headwaters downstream to mouth |
| Cameron | Franks Run | Cooks Run | Headwaters downstream to mouth |
| Cameron | Frenchmans Branch | West Branch Hicks Run | Headwaters downstream to mouth |
| Cameron | Gravel Lick | Mix Run | Headwaters downstream to mouth |
| Cameron | Gravelly Run | Lick Island Run | Headwaters downstream to mouth |
| Cameron | Grove Run | Sinnemahoning Creek | Headwaters downstream to mouth |
| Cameron | Hicks Run | Bennett Branch Sinnemahoning Creek | Headwaters downstream to mouth |
| Cameron | Hunting Shanty Branch | McNuff Branch | Headwaters downstream to mouth |
| Cameron | Hunting Shanty Run | Waldy Run | Headwaters downstream to mouth |
| Cameron | Hunts Run | Driftwood Branch Sinnemahoning Creek | Headwaters downstream to mouth |
| Cameron | Indian Camp Run | Driftwood Branch Sinnemahoning Creek | Headwaters downstream to mouth |
| Cameron | Jenks Run | Clear Creek | Headwaters downstream to mouth |
| Cameron | Johns Run | Driftwood Branch Sinnemahoning Creek | Headwaters downstream to mouth |
| Cameron | Johnson Run | Driftwood Branch Sinnemahoning Creek | Headwaters downstream to mouth |
| Cameron | Left Branch Cooks Run | Cooks Run | Headwaters downstream to mouth |
| Cameron | Left Fork Brooks Run | Brooks Run | Headwaters downstream to mouth |
| Cameron | Left Fork Canoe Run | Canoe Run | Headwaters downstream to mouth |
| Cameron | Left Fork Grove Run | Grove Run | Headwaters downstream to mouth |
| Cameron | Lewis Run | North Creek | Headwaters downstream to mouth |
| Cameron | Lick Island Run | First Fork Sinnemahoning Creek | Headwaters downstream to mouth |
| Cameron | Little Bailey Run | First Fork Sinnemahoning Creek | Headwaters downstream to mouth |
| Cameron | Little Clear Creek | Clear Creek | Headwaters downstream to mouth |
| Cameron | Little Dent Run | Bennett Branch Sinnemahoning Creek | Headwaters downstream to mouth |
| Cameron | Logue Run | First Fork Sinnemahoning Creek | Headwaters downstream to mouth |
| Cameron | Lower Jerry Run | Sinnemahoning Creek | Headwaters downstream to mouth |
| Cameron | Lower Pine Run | Wykoff Run | Headwaters downstream to mouth |
| Cameron | Lushbaugh Run | First Fork Sinnemahoning Creek | Headwaters downstream to mouth |
| Cameron | McKinnon Branch | Hunts Run | Headwaters downstream to mouth |
| Cameron | McNuff Branch | Hunts Run | Headwaters downstream to mouth |
| Cameron | Middle Branch Hicks Run | West Branch Hicks Run | Headwaters downstream to mouth |
| Cameron | Mill Run | First Fork Sinnemahoning Creek | Headwaters downstream to mouth |
| Cameron | Miller Run | Bennett Branch Sinnemahoning Creek | Headwaters downstream to mouth |

| 6300 |
|------|
|------|

| COUNTY | STREAM NAME | TRIBUTARY TO | SECTION LIMITS |
|---------|--------------------------------|---|--------------------------------|
| Cameron | Mix Run | Bennett Branch Sinnemahoning Creek | Headwaters downstream to mouth |
| Cameron | Mooley Hollow Run | Hunts Run | Headwaters downstream to mouth |
| Cameron | Moon Run | North Creek | Headwaters downstream to mouth |
| Cameron | Mud Run | Clear Creek | Headwaters downstream to mouth |
| Cameron | Muley Run | First Fork Sinnemahoning Creek | Headwaters downstream to mouth |
| Cameron | Nanny Run | Bennett Branch Sinnemahoning Creek | Headwaters downstream to mouth |
| Cameron | Nichols Run | Elk Fork | Headwaters downstream to mouth |
| Cameron | Norcross Run | First Fork Sinnemahoning Creek | Headwaters downstream to mouth |
| Cameron | North Creek | Driftwood Branch Sinnemahoning Creek | Headwaters downstream to mouth |
| Cameron | Oviatt Branch | Elk Fork | Headwaters downstream to mouth |
| Cameron | Pepper Run | North Creek | Headwaters downstream to mouth |
| Cameron | Portable Run | Sterling Run | Headwaters downstream to mouth |
| Cameron | Rattlesnake Run | First Fork Sinnemahoning Creek | Headwaters downstream to mouth |
| Cameron | Right Branch Cooks Run | Cooks Run | Headwaters downstream to mouth |
| Cameron | Right Fork Brooks Run | Brooks Run | Headwaters downstream to mouth |
| Cameron | Roaring Branch | Waldy Run | Headwaters downstream to mouth |
| Cameron | Robinson Run | Driftwood Branch Sinnemahoning Creek | Headwaters downstream to mouth |
| Cameron | Rock Run | Whitehead Run | Headwaters downstream to mouth |
| Cameron | Rocky Run | Clear Creek | Headwaters downstream to mouth |
| Cameron | Russell Hollow Run | Hunts Run | Headwaters downstream to mouth |
| Cameron | Salt Run | Sinnemahoning Portage Creek | Headwaters downstream to mouth |
| Cameron | Shanty Branch | Hunts Run | Headwaters downstream to mouth |
| Cameron | Short Bend Run | First Fork Sinnemahoning Creek | Headwaters downstream to mouth |
| Cameron | Sinnemahoning Portage Creek | Driftwood Branch Sinnemahoning Creek | Headwaters downstream to mouth |
| Cameron | Sizer Run | Sinnemahoning Portage Creek | Headwaters downstream to mouth |
| Cameron | Square Timber Run | Driftwood Branch Sinnemahoning Creek | Headwaters downstream to mouth |
| Cameron | State Road Branch | Hunts Run | Headwaters downstream to mouth |
| Cameron | Steam Mill Branch | McKinnon Branch | Headwaters downstream to mouth |
| Cameron | Stillhouse Run | Driftwood Branch Sinnemahoning Creek | Headwaters downstream to mouth |
| Cameron | Trout Hole Run | Wykoff Run | Headwaters downstream to mouth |
| Cameron | Twenty Seven Branch | North Creek | Headwaters downstream to mouth |
| Cameron | Upper Jerry Run | Sinnemahoning Creek | Headwaters downstream to mouth |
| Cameron | Upper Logue Run | First Fork Sinnemahoning Creek | Headwaters downstream to mouth |
| Cameron | Waldy Run | North Creek | Headwaters downstream to mouth |
| Cameron | West Branch Cowley Run | Cowley Run | Headwaters downstream to mouth |

SECTION LIMITS

Headwaters to Rathbun

TRIBUTARY TO

Driftwood Branch

COUNTY

Cameron

Carbon

Carbon

Carbon

Swamp Run

Wetzel Creek

White Oak Run

STREAM NAME

West Creek

Sinnemahoning Creek Cameron Whitehead Run Headwaters downstream to mouth Hunts Run Cameron Wvkoff Run Sinnemahoning Creek Headwaters downstream to mouth Carbon Aquashicola Creek Lehigh River NJ Zinc Entrance upstream to Headwaters Carbon Bauer Creek **Pohopoco Creek** Headwaters downstream to mouth Carbon Bear Creek Headwaters downstream to mouth Lehigh River Carbon Berry Run Sawmill Run Headwaters downstream to mouth Carbon Black Creek Lehigh River Headwaters downstream to mouth Carbon Borger Creek **Buckwha Creek** Headwaters downstream to mouth Carbon Headwaters downstream to mouth Broad Run Nesquehoning Creek Carbon Headwaters downstream to mouth **Buckwha Creek** Aquashicola Creek Carbon Bull Run Headwaters downstream to mouth Pohopoco Creek Carbon Carpsrocus Creek Mud Run Headwaters downstream to mouth Carbon Deep Run Nesquehoning Creek Headwaters downstream to mouth Carbon Dennison Run Headwaters downstream to mouth **Nesquehoning Creek** Carbon **Dilldown Creek** Mud Run Headwaters downstream to mouth Carbon Drakes Creek Lehigh River Headwaters downstream to mouth Carbon **Engler Run** Wild Creek Headwaters downstream to mouth Carbon Fourth Run Black Creek Headwaters downstream to mouth Carbon Hawk Run Mud Run Headwaters downstream to mouth Carbon **Hickory Run** Lehigh River Headwaters downstream to mouth Carbon Hunter Creek **Buckwha Creek** Headwaters downstream to mouth Carbon Indian Run **Buck Mountain Creek** Headwaters downstream to mouth Carbon Irishtown Run **Black Creek** Headwaters downstream to mouth Carbon Jeans Run **Nesquehoning Creek** Headwaters downstream to mouth Carbon Keipers Run Mud Run Headwaters downstream to mouth Carbon Laurel Run Mud Run Headwaters downstream to mouth Carbon Leslie Run Lehigh River Headwaters downstream to mouth Carbon Little Bear Creek Bear Creek Headwaters downstream to mouth Carbon Lizard Creek Lehigh River 1.0 km downstream SR 0309 bridge upstream to Headwaters Carbon Mill Creek Aquashicola Creek Headwaters downstream to mouth Carbon Mud Run Headwaters downstream to mouth Lehigh River Carbon Oberson Run Quakake Creek Headwaters downstream to mouth Carbon Panther Creek Mud Run Headwaters downstream to mouth Carbon Pine Run Headwaters downstream to mouth Pohopoco Creek Carbon Lehigh River Headwaters downstream to mouth Pohopoco Creek Carbon **Black Creek** Headwaters downstream to mouth Quakake Creek Carbon Sand Spring Run **Hickory Run** Headwaters downstream to mouth Carbon Sawmill Run Pohopoco Creek Headwaters downstream to mouth Carbon Schaffers Run **Buck Mountain Creek** Headwaters downstream to mouth Carbon Schoch Creek Mud Run Headwaters downstream to mouth Carbon Shanty Run **Black Creek** Headwaters downstream to mouth Carbon Stony Creek Lehigh River Headwaters downstream to mouth

Headwaters downstream to mouth

Headwaters downstream to mouth

Headwaters downstream to mouth

Mud Run

Pine Run

Quakake Creek

TRIBUTARY TO

6302

COUNTY Carbon

Carbon

Carbon

Centre

STREAM NAME Wild Creek Wolf Run Yellow Run

Akely Hollow **Big Hollow Bloom Draft Blue Springs Hollow Brushy Hollow** Buckshot Hollow Crows Nest Hollow Run Hawk Run **Diehls Hollow** Dry Hollow Dry Hollow Fetzer Hollow **Fisher Hollow** Frenchman Hollow Holt Hollow Horse Hollow Lick Hollow Log Hollow McDonald Hollow Negro Hollow Owl Hollow

Panther Hollow Pool Hollow **Rupp Hollow** Seven Springs Hollow Steel Hollow Stillhouse Hollow Sunnyside Hollow **Tanglefoot Hollow** Wildcat Hollow Wills Hollow Wrigley Hollow **Beauty Run** Benner Run **Big Poe Creek** Birch Lick Run Black Bear Run Black Gap Run Black Moshannon Creek Moshannon Creek Boal Gap Run **Bog Ore Run** Bougher Run Britton Run

Buffalo Run

Pohopoco Creek Mud Run Stony Creek Sterling Run Spring Creek Yost Run **Bald Eagle Creek Bougher Run** Lick Run Wallace Run Eddy Lick Run Spruce Run Yost Run **Bougher Run** Cabbage Hollow Run Penns Creek Yost Run Steel Hollow Stony Run West Branch **Big Run** Yost Run Cold Stream Lick Hollow Cabbage Hollow Run **Bald Eagle Creek** Penns Creek **Bald Eagle Creek** Spruce Run Spruce Run Sunnyside Hollow **Bougher Run** Sandy Run Penns Creek Wallace Run Moshannon Creek White Deer Creek Sinking Creek **Fields Run** West Branch Susquehanna River Potter Run

SECTION LIMITS

Headwaters downstream to mouth South Fork Beech Creek Headwaters downstream to mouth Headwaters downstream to mouth Headwaters downstream to mouth Headwaters downstream to mouth Black Moshannon Creek Headwaters downstream to mouth Headwaters downstream to mouth

Headwaters downstream to mouth Headwaters downstream to mouth Headwaters downstream to mouth Headwaters downstream to mouth Headwaters downstream to mouth Headwaters downstream to mouth Headwaters downstream to mouth Headwaters downstream to mouth Headwaters downstream to mouth Headwaters downstream to mouth Headwaters downstream to mouth Headwaters downstream to mouth Black Moshannon Creek Headwaters downstream to mouth Headwaters to T325 Bridge Headwaters downstream to mouth Headwaters downstream to mouth Headwaters downstream to mouth

> Headwaters downstream to mouth Headwaters downstream to mouth

Spring Creek

| COUNTY | STREAM NAME | TRIBUTARY TO | SECTION LIMITS |
|--------|---------------------------|----------------------------------|---|
| Centre | Burns Run | West Branch Susquehanna River | Headwaters downstream to mouth |
| Centre | Burnt Shanty Run | Fields Run | Headwaters downstream to mouth |
| Centre | Cabbage Hollow Run | Cold Stream | Headwaters downstream to mouth |
| Centre | Cedar Run | Spring Creek | Headwaters downstream to mouth |
| Centre | Cold Stream | Moshannon Creek | Headwaters to 1 km downstream of Tomtit Run. |
| Centre | Council Run | Beech Creek | Headwaters downstream to mouth |
| Centre | East Branch Rock Run | Rock Run | Headwaters downstream to mouth |
| Centre | Eddy Lick Run | Beech Creek | Headwaters downstream to mouth |
| Centre | Elk Creek | Pine Creek | Headwaters downstream to mouth |
| Centre | Fields Run | West Branch Susquehanna River | Headwaters downstream to mouth |
| Centre | First Fork | Yost Run | Headwaters downstream to mouth |
| Centre | Frederick Gap Run | White Deer Creek | Headwaters downstream to mouth |
| Centre | Gaines Run | Fields Run | Headwaters downstream to mouth |
| Centre | Galbraith Gap Run | Spring Creek | Headwaters downstream to mouth |
| Centre | Gap Run | Logan Branch | Headwaters downstream to mouth |
| Centre | Hall Run | Black Moshannon Creek | Headwaters downstream to mouth |
| Centre | Hawk Run | Cold Stream | Headwaters downstream to mouth |
| Centre | Hayes Run | Beech Creek | Headwaters downstream to mouth |
| Centre | Hicklen Run | Black Moshannon Creek | Headwaters downstream to mouth |
| Centre | Horse Fork | Yost Run | Headwaters downstream to mouth |
| Centre | Horseback Ridge Run | Hawk Run | Headwaters downstream to mouth |
| Centre | Horsehead Run | South Fork Beech Creek | Headwaters downstream to mouth |
| Centre | Hutton Run | Sixmile Run | Headwaters downstream to mouth |
| Centre | Illinois Valley Run | Laurel Run | Headwaters downstream to mouth |
| Centre | Kettle Run | Penns Creek | Headwaters downstream to mouth |
| Centre | Kohler Valley Run | Potter Run | Headwaters downstream to mouth |
| Centre | Kyler Fork | Yost Run | Headwaters downstream to mouth |
| Centre | Laurel Run | Muddy Creek | Headwaters downstream to mouth |
| Centre | Laurel Run | Bald Eagle Creek | Headwaters downstream to mouth |
| Centre | Laurel Run | Bald Eagle Creek | Tributary downstream of SGL 33 downstream to mouth. |
| Centre | Laurel Run | Marsh Creek | Headwaters downstream to mouth |
| Centre | Laurel Run | Roaring Run | Headwaters downstream to mouth |
| Centre | Lick Run | Bald Eagle Creek | Headwaters downstream to mouth |
| Centre | Little Bear Run | West Branch Big Run | Headwaters downstream to mouth |
| Centre | Little Poe Creek | Big Poe Creek | Headwaters downstream to mouth |
| Centre | Little Sandy Run | North Fork Beech Creek | Headwaters downstream to mouth |
| Centre | Logan Branch | Spring Creek | Headwaters downstream to mouth |
| Centre | Marsh Creek | Bald Eagle Creek | Headwaters to Little Marsh Ck. |
| Centre | Meyers Run | | Headwaters downstream to mouth |
| Centre | Middle Branch Rock Run | Rock Run | Headwaters downstream to mouth |
| Centre | Miles Run | Sterling Run | Headwaters downstream to mouth |

| COUNTY | STREAM NAME | TRIBUTARY TO | SECTION LIMITS |
|--------|-----------------------------|----------------------------------|--|
| Centre | Moores Run | West Branch Susquehanna River | Headwaters downstream to mouth |
| Centre | Moshannon Creek | West Branch Susquehanna River | Headwaters to Roup Run |
| Centre | Mountain Branch | Moshannon Creek | Headwaters to 300m upstream of unnamed trib near mouth |
| Centre | Muddy Creek | Penns Creek | Headwaters downstream to mouth |
| Centre | Nittany Creek | Bald Eagle Creek | Headwaters downstream to mouth |
| Centre | North Branch Wallace Run | Wallace Run | Headwaters downstream to mouth |
| Centre | North Run | Black Moshannon Creek | Headwaters downstream to mouth |
| Centre | Old Mingle Valley Run | Penns Creek | Headwaters downstream to mouth |
| Centre | Oliver Run | Laurel Run | Headwaters downstream to mouth |
| Centre | Panther Branch | West Branch Big Run | Headwaters downstream to mouth |
| Centre | Panther Run | Beech Creek | Headwaters to first trib upstream of mouth. |
| Centre | Phillips Creek | Elk Creek | Headwaters downstream to mouth |
| Centre | Pine Creek | Penns Creek | Headwaters downstream to mouth |
| Centre | Pine Run | Black Moshannon Creek | Headwaters downstream to mouth |
| Centre | Pine Swamp Run | Big Poe Creek | Headwaters downstream to mouth |
| Centre | Potter Run | Sinking Creek | Headwaters to SR0144. |
| Centre | Rag Valley Run | Little Fishing Creek | Headwaters downstream to mouth |
| Centre | Railroad Creek | Elk Creek | Headwaters downstream to mouth |
| Centre | Roaring Run | Slab Cabin Run | Headwaters downstream to mouth |
| Centre | Roaring Run | Little Fishing Creek | Headwaters downstream to mouth |
| Centre | Rock Cabin Run | Wallace Run | Headwaters downstream to mouth |
| Centre | Rock Run | Black Moshannon Creek | Headwaters downstream to mouth |
| Centre | Rock Run | Beech Creek | Headwaters downstream to mouth |
| Centre | Salt Lick Run | Beech Creek | Headwaters downstream to mouth |
| Centre | Sand Spring Run | Mountain Branch | Headwaters downstream to mouth |
| Centre | Sandy Run | Beech Creek | Headwaters to Contrary Run. |
| Centre | Second Fork | Yost Run | Headwaters downstream to mouth |
| Centre | Shirks Run | | Headwaters downstream to mouth |
| Centre | Sinking Creek | Penns Creek | Headwaters downstream to mouth |
| Centre | Sixmile Run | Moshannon Creek | Headwaters downstream to mouth |
| Centre | Slab Cabin Run | Spring Creek | Headwaters downstream to mouth |
| Centre | Smays Run | Black Moshannon Creek | Headwaters downstream to mouth |
| Centre | South Fork Beech Creek | Beech Creek | Headwaters to I-80 Bridge |
| Centre | South Fork Bougher Run | Bougher Run | Headwaters downstream to mouth |
| Centre | Spring Creek | Bald Eagle Creek | Headwaters downstream to mouth |
| Centre | Spruce Run | West Branch Susquehanna River | Headwaters downstream to mouth |
| Centre | Sterling Run | West Branch Susquehanna River | Headwaters to Boake Run |
| Centre | Stinktown Run | South Fork Beech Creek | Headwaters downstream to mouth |
| Centre | Stony Run | Pine Creek | Headwaters downstream to mouth |
| Centre | Three Rock Run | Beech Creek | Headwaters downstream to mouth |
| Centre | Tomtit Run | Cold Stream | Headwaters downstream to mouth |

6304

| COUNTY | STREAM NAME | TRIBUTARY TO | SECTION LIMITS |
|---------|------------------------------------|----------------------------------|--|
| Centre | Trim Root Run | Mountain Branch | Headwaters downstream to mouth |
| Centre | Trout Run | Moshannon Creek | Headwaters to 3.9 km upstream of Mouth. |
| Centre | Tunis Run | White Deer Creek | Headwaters downstream to mouth |
| Centre | Two Rock Run | Beech Creek | Headwaters downstream to mouth |
| Centre | UNT aka Mackey Run | Cedar Run | Headwaters downstream to mouth |
| Centre | UNT aka Thompson Run | Slab Cabin Run | Headwaters downstream to mouth |
| Centre | Voneida Run | Pine Creek | Headwaters downstream to mouth |
| Centre | Wallace Run | Bald Eagle Creek | Headwaters downstream to mouth |
| Centre | West Branch Spruce Run | Spruce Run | Headwaters downstream to mouth |
| Centre | Whetstone Run | Laurel Run | Headwaters downstream to mouth |
| Centre | Wilson Run | Moshannon Creek | Headwaters downstream to mouth |
| Centre | Wohlford Run | Elk Creek | Headwaters downstream to mouth |
| Centre | Wolf Run | Beech Creek | Headwaters downstream to mouth |
| Centre | Wolf Run | Big Fill Run | Headwaters downstream to mouth |
| Centre | Yankee Run | Rapid Run | Headwaters downstream to mouth |
| Centre | Yost Run | West Branch Susquehanna River | Headwaters downstream to mouth |
| Chester | Beaver Creek | East Branch Brandywine Creek | Bondsville Dam downstream to SR 30 |
| Chester | Birch Run | West Branch Brandywine Creek | Headwaters downstream to Chambers Lake |
| Chester | Broad Run | Valley Creek | Headwaters downstream to mouth |
| Chester | Buck Run | West Branch Brandywine Creek | Headwaters downstream to Rt. 372 |
| Chester | Indian Run | East Branch Brandywine Creek | Headwaters downstream to mouth |
| Chester | Little Valley Creek | Valley Creek | Headwaters downstream to mouth |
| Chester | North Branch Indian Run | Indian Run | Headwaters downstream to mouth |
| Chester | Unt Brandywine Ck W Br (Modena) | West Branch Brandywine Creek | Headwaters downstream to mouth |
| Chester | Unt Valley Ck Ltl (Crabby Ck) | Valley Creek, Ltl. | Headwaters downstream to mouth |
| Chester | Valley Creek | Schuylkill River | Headwaters downstream to mouth |
| Chester | West Branch Crum Creek | Crum Creek | Headwaters downstream to mouth |
| Clarion | Beaver Creek | Clarion River | Mehrten Rd Bridge downstream to Rt 338 Bridge at Blair's Corners |
| Clarion | Blyson Run | Clarion River | Headwaters downstream to mouth |
| Clarion | Browns Run | Toms Run | Headwaters downstream to mouth |
| Clarion | Cathers Run | Clarion River | Headwaters downstream to mouth |
| Clarion | Chapel Run | Toms Run | Headwaters downstream to mouth |
| Clarion | Hefren Run | Toms Run | Headwaters downstream to mouth |
| Clarion | Maxwell Run | Clarion River | Headwaters downstream to mouth |
| Clarion | McCanna Run | Pendleton Run | Headwaters downstream to mouth |
| Clarion | Mill Creek | Clarion River | Headwaters downstream to Conf Ltl Mill Ck |
| Clarion | Pendleton Run | Mill Creek | Headwaters downstream to mouth |
| Clarion | Spangler Run | Pendleton Run | Headwaters downstream to mouth |
| Clarion | Stroup Run | Mill Creek | Headwaters downstream to mouth |

| 6306 | 5 |
|------|---|
|------|---|

| COUNTY | STREAM NAME | TRIBUTARY TO | SECTION LIMITS |
|------------|---------------------------|---------------------------------------|--|
| Clarion | Toby Creek | Clarion River | Headwaters downstream to conf Henry Rn |
| Clarion | Toomey Run | Toms Run | Headwaters downstream to mouth |
| Clarion | Woods Run | Mill Creek | Headwaters downstream to mouth |
| Clearfield | Bear Pen Hollow | Upper Three Runs | Headwaters downstream to mouth |
| Clearfield | Bee Hollow | Trout Run | Headwaters downstream to mouth |
| Clearfield | Cozy Hollow | Stone Run | Headwaters downstream to mouth |
| Clearfield | Dotts Hollow | Clearfield Creek | Headwaters downstream to mouth |
| Clearfield | Dry Draft | Marks Run | Headwaters downstream to mouth |
| Clearfield | Rider Draft | Marks Run | Headwaters downstream to mouth |
| Clearfield | Schnarr Draft | Upper Three Runs | Headwaters downstream to mouth |
| Clearfield | Alex Branch | Trout Run | Headwaters downstream to mouth |
| Clearfield | Anderson Creek | West Branch Susquehanna River | Headwaters to Gordon Rd Bridge |
| Clearfield | Bark Camp Run | Bennett Branch Sinnemahoning Creek | Headwaters to Mine Discharge |
| Clearfield | Barrett Run | Wilson Run | Headwaters downstream to mouth |
| Clearfield | Bear Run | West Branch Susquehanna River | Headwaters to conf of Bear Rn S Br |
| Clearfield | Bear Run | West Branch Susquehanna River | Headwaters to S Br Bear Rn |
| Clearfield | Beaver Run | West Branch Susquehanna River | Headwaters downstream to mouth |
| Clearfield | Beech Run | East Branch Mahoning Creek | Headwaters downstream to mouth |
| Clearfield | Big Run | West Branch Susquehanna River | Headwaters downstream to mouth |
| Clearfield | Buck Run | Deer Creek | Headwaters downstream to mouth |
| Clearfield | Campbell Run | Little Clearfield Creek | Headwaters downstream to mouth |
| Clearfield | Chest Creek | West Branch Susquehanna River | Headwaters to unnamed trib at Bradley Junction |
| Clearfield | Cofinan Run | Clearfield Creek | Headwaters downstream to mouth |
| Clearfield | Coldstream Run | Trout Run | Headwaters downstream to mouth |
| Clearfield | Cole Run | Mosquito Creek | Headwaters downstream to mouth |
| Clearfield | Crooked Run | Trout Run | Headwaters downstream to mouth |
| Clearfield | Curry Run | West Branch Susquehanna River | Headwaters downstream to mouth |
| Clearfield | Cush Creek | West Branch Susquehanna River | Headwaters downstream to mouth |
| Clearfield | Daily Run | Curry Run | Headwaters downstream to mouth |
| Clearfield | Deserter Run | Gifford Run | Headwaters downstream to mouth |
| Clearfield | Dixon Run | Trout Run | Headwaters downstream to mouth |
| Clearfield | Dunlap Run | Clearfield Creek | Headwaters downstream to mouth |
| Clearfield | East Branch Wilson Run | Wilson Run | Headwaters downstream to mouth |
| Clearfield | Fork Run | Lick Run | Headwaters downstream to mouth |
| Clearfield | Fryor Run | Curry Run | Headwaters downstream to mouth |
| Clearfield | Gazzam Run | Little Clearfield Creek | Headwaters downstream to mouth |
| Clearfield | Gifford Run | Mosquito Creek | Headwaters downstream to mouth |
| Clearfield | Goss Run | Beaver Run | Headwaters to Brisbin Dam |
| Clearfield | Grapevine Run | Heath Run | Headwaters downstream to mouth |

| COUNTY | STREAM NAME | TRIBUTARY TO | SECTION LIMITS |
|------------|-------------------------|---------------------------------------|--|
| Clearfield | Haslett Run | West Branch Susquehanna River | Headwaters downstream to mouth |
| Clearfield | Heath Run | Bennett Branch Sinnemahoning Creek | Headwaters downstream to mouth |
| Clearfield | Hockenberry Run | North Witmer Run | Headwaters downstream to mouth |
| Clearfield | Irish Run | Curry Run | Headwaters downstream to mouth |
| Clearfield | Jack Dent Branch | Medix Run | Headwaters downstream to mouth |
| Clearfield | Laborde Branch | Sandy Lick Creek | Headwaters downstream to mouth |
| Clearfield | Laurel Branch Run | Beech Run | Headwaters downstream to mouth |
| Clearfield | Laurel Swamp Run | Upper Three Runs | Headwaters downstream to mouth |
| Clearfield | Lick Run | West Branch Susquehanna River | Headwaters to Fork Run. |
| Clearfield | Little Clearfield Creek | Clearfield Creek | Headwaters to 0.7 km downstream T584 bridge |
| Clearfield | Little Medix Run | Medix Run | Headwaters downstream to mouth |
| Clearfield | Little Moyer Run | Upper Three Runs | Headwaters downstream to mouth |
| Clearfield | Little Muddy Run | Muddy Run | Headwaters to unnamed trib 1.7 km upstream of Mouth. |
| Clearfield | Little Trout Run | Trout Run | Headwaters downstream to mouth |
| Clearfield | Lost Run | Gifford Run | Headwaters downstream to mouth |
| Clearfield | Lower Three Runs | West Branch Susquehanna River | Headwaters downstream to mouth |
| Clearfield | Marks Run | Upper Three Runs | Headwaters downstream to mouth |
| Clearfield | McCloskey Run | Upper Three Runs | Headwaters downstream to mouth |
| Clearfield | McCracken Run | West Branch Susquehanna River | Headwaters downstream to mouth |
| Clearfield | McNerney Run | Mosquito Creek | Headwaters downstream to mouth |
| Clearfield | Meeker Run | Mosquito Creek | Headwaters downstream to mouth |
| Clearfield | Moose Creek | West Branch Susquehanna River | Headwaters to 0.7 km downstream of Moose Ck Res. |
| Clearfield | Mosquito Creek | West Branch Susquehanna River | Headwaters to Grimes Run. |
| Clearfield | Mountain Run | Bennett Branch Sinnemahoning Creek | Headwaters downstream to mouth |
| Clearfield | Narrows Creek | Sandy Lick Creek | Headwaters downstream to mouth |
| Clearfield | North Witmer Run | Clearfield Creek | Headwaters downstream to mouth |
| Clearfield | Panther Run | Mosquito Creek | Headwaters downstream to mouth |
| Clearfield | Passmore Run | West Branch Susquehanna River | Headwaters downstream to mouth |
| Clearfield | Pine Run | Chest Creek | Headwaters downstream to mouth |
| Clearfield | Pine Run | Trout Run | Headwaters downstream to mouth |
| Clearfield | Poplar Run | Bell Run | Headwaters downstream to mouth |
| Clearfield | Roberts Run | Trout Run | Headwaters downstream to mouth |
| Clearfield | Rogues Harbor Run | Chest Creek | Headwaters downstream to mouth |
| Clearfield | Sandy Creek | West Branch Susquehanna River | Headwaters to SR0879 Frenchville |
| Clearfield | Sawmill Run | West Branch Susquehanna River | Headwaters downstream to mouth |
| Clearfield | Shaggers Inn Run | Medix Run | Headwaters downstream to mouth |
| Clearfield | Simeling Run | Laurel Run | Headwaters downstream to mouth |
| Clearfield | Snyder Run | Chest Creek | Headwaters downstream to mouth |
| Clearfield | Snyder Run | Chest Creek | Headwaters downstream to mouth |

| COUNTY | STREAM NAME | TRIBUTARY TO | SECTION LIMITS |
|------------|---|---------------------------------------|--------------------------------|
| Clearfield | South Branch Bennett Branch | Bennett Branch Sinnemahoning Creek | Headwaters downstream to mouth |
| Clearfield | South Witmer Run | North Witmer Run | Headwaters downstream to mouth |
| Clearfield | Stone Run | Lick Run | Headwaters downstream to mouth |
| Clearfield | Stump Lick Run | Little Trout Run | Headwaters downstream to mouth |
| Clearfield | Trout Run | West Branch Susquehanna River | Headwaters downstream to mouth |
| Clearfield | Twelvemile Run | Mosquito Creek | Headwaters downstream to mouth |
| Clearfield | Unnamed Trib | Wolf Run | Headwaters downstream to mouth |
| Clearfield | UNT to West Branch Susquehanna River | West Branch Susquehanna River | Headwaters downstream to mouth |
| Clearfield | UNT to Campbell Run | Campbell Run | Headwaters downstream to mouth |
| Clearfield | UNT to Curry Run | Curry Run | Headwaters downstream to mouth |
| Clearfield | UNT to Daily Run | Daily Run | Headwaters downstream to mouth |
| Clearfield | UNT to Irish Run | Irish Run | Headwaters downstream to mouth |
| Clearfield | Upper Three Runs | West Branch Susquehanna River | Headwaters downstream to mouth |
| Clearfield | Whisky Run | West Branch Susquehanna River | Headwaters downstream to mouth |
| Clearfield | Wilson Run | Bennett Branch Sinnemahoning Creek | Headwaters downstream to mouth |
| Clearfield | Wilson Run | Chest Creek | Headwaters downstream to mouth |
| Clearfield | Woods Run | Moose Creek | Headwaters downstream to mouth |
| Clinton | Austin Hollow | Paddy Run | Headwaters downstream to mouth |
| Clinton | Axe Factory Hollow | Fishing Creek | Headwaters downstream to mouth |
| Clinton | Baldy Hollow | Hoover Hollow | Headwaters downstream to mouth |
| Clinton | Bear Pen Hollow | Hyner Run | Headwaters downstream to mouth |
| Clinton | Bear Wallow Hollow | Bird Run | Headwaters downstream to mouth |
| Clinton | Bearfield Hollow | Cooks Run | Headwaters downstream to mouth |
| Clinton | Bee Tree Draft | Cooks Run | Headwaters downstream to mouth |
| Clinton | Bee Tree Hollow | Shintown Run | Headwaters downstream to mouth |
| Clinton | Beech Bottom Hollow | Hammersley Fork | Headwaters downstream to mouth |
| Clinton | Big Rock Spring | Rockey Run | Headwaters downstream to mouth |
| Clinton | Big Slide Hollow | Left Branch Hyner Run | Headwaters downstream to mouth |
| Clinton | Bletz Hollow | Fishing Creek | Headwaters downstream to mouth |
| Clinton | Boggs Hollow | West Branch Susquehanna River | Headwaters downstream to mouth |
| Clinton | Buckhorn Hollow | North Fork Tangascootack Creek | Headwaters downstream to mouth |
| Clinton | Butler Hollow | Left Branch Young Womans Creek | Headwaters downstream to mouth |
| Clinton | Cleveland Hollow | East Branch Hyner Run | Headwaters downstream to mouth |
| Clinton | Conklin Hollow | Mill Run | Headwaters downstream to mouth |
| Clinton | Crawford Hollow | Crawford Branch | Headwaters downstream to mouth |
| Clinton | Dark Hollow | Cooks Run | Headwaters downstream to mouth |
| Clinton | Dark Hollow | Left Fork Hevner Run | Headwaters downstream to mouth |
| Clinton | Dark Hollow | Paddy Run | Headwaters downstream to mouth |
| Clinton | Davis Cabin Hollow | Wildcat Hollow | Headwaters downstream to mouth |
| Clinton | Deep Hollow | Wildcat Hollow | Headwaters downstream to mouth |

| COUNTY | STREAM NAME | TRIBUTARY TO | SECTION LIMITS |
|---------|------------------------|-----------------------------------|--------------------------------|
| Clinton | Diamond Rock Hollow | Hall Run | Headwaters downstream to mouth |
| Clinton | Dishpan Hollow | Tarkiln Branch | Headwaters downstream to mouth |
| Clinton | Drake Hollow | Shintown Run | Headwaters downstream to mouth |
| Clinton | Drake Hollow | Hall Run | Headwaters downstream to mouth |
| Clinton | Dugan Hollow | Paddy Run | Headwaters downstream to mouth |
| Clinton | Eli Hollow | Dark Hollow | Headwaters downstream to mouth |
| Clinton | Georges Hollow | Left Fork Hevner Run | Headwaters downstream to mouth |
| Clinton | Geyser Hollow | Greenlick Run | Headwaters downstream to mouth |
| Clinton | Ginseng Hollow | Shingle Branch | Headwaters downstream to mouth |
| Clinton | Hunter Hollow | Rattlesnake Run | Headwaters downstream to mouth |
| Clinton | Ingram Hollow | Greenlick Run | Headwaters downstream to mouth |
| Clinton | Jacob Hollow | Round Island Run | Headwaters downstream to mouth |
| Clinton | Kirk Hollow | Paddy Run | Headwaters downstream to mouth |
| Clinton | Leeds Hollow | Road Hollow | Headwaters downstream to mouth |
| Clinton | Little Buckhorn Hollow | North Fork Tangascootack Creek | Headwaters downstream to mouth |
| Clinton | Log Hollow | Burns Run | Headwaters downstream to mouth |
| Clinton | Log Road Hollow | Hyner Run | Headwaters downstream to mouth |
| Clinton | Long Hollow | Right Fork Hevner Run | Headwaters downstream to mouth |
| Clinton | Long Hollow | Left Branch Young Womans Creek | Headwaters downstream to mouth |
| Clinton | Macks Hollow | Gravel Lick | Headwaters downstream to mouth |
| Clinton | Manning Hollow | Paddy Run | Headwaters downstream to mouth |
| Clinton | Manning Hollow | Shingle Branch | Headwaters downstream to mouth |
| Clinton | Merriman Hollow | Paddy Run | Headwaters downstream to mouth |
| Clinton | Owl Hollow | Kettle Creek | Headwaters downstream to mouth |
| Clinton | Oxbow Hollow | Left Branch Young Womans Creek | Headwaters downstream to mouth |
| Clinton | Post Draft | Cleveland Hollow | Headwaters downstream to mouth |
| Clinton | Post Hollow | Left Branch Young Womans Creek | Headwaters downstream to mouth |
| Clinton | Proctor Hollow | Fish Dam Run | Headwaters downstream to mouth |
| Clinton | Quiggle Hollow | Young Womans Creek | Headwaters downstream to mouth |
| Clinton | Renz Hollow | Paddy Run | Headwaters downstream to mouth |
| Clinton | Road Hollow | Kettle Creek | Headwaters downstream to mouth |
| Clinton | Sawmill Hollow | Shintown Run | Headwaters downstream to mouth |
| Clinton | Skunk Hollow | Young Womans Creek | Headwaters downstream to mouth |
| Clinton | Sled Road Hollow | Benjamin Run | Headwaters downstream to mouth |
| Clinton | Slide Hollow | Left Branch Hyner Run | Headwaters downstream to mouth |
| Clinton | Smokestack Hollow | Rattlesnake Run | Headwaters downstream to mouth |
| Clinton | Splash Dam Hollow | Fish Dam Run | Headwaters downstream to mouth |
| Clinton | Stink Hollow | Hall Run | Headwaters downstream to mouth |
| Clinton | Stone Hollow | Dry Run | Headwaters downstream to mouth |
| Clinton | Stout Hollow | Left Branch Young Womans Creek | Headwaters downstream to mouth |
| Clinton | Swamp Draft | Shintown Run | Headwaters downstream to mouth |
| Clinton | Tegerman Hollow | Shingle Branch | Headwaters downstream to mouth |
| Clinton | Tinsmith Hollow | Bird Run | Headwaters downstream to mouth |

| COUNTY | STREAM NAME | TRIBUTARY TO | SECTION LIMITS |
|---------|----------------------------|-----------------------------------|--------------------------------|
| Clinton | Turtle Point Hollow | Kettle Creek | Headwaters downstream to mouth |
| Clinton | Twin Dam Hollow | Wildcat Hollow | Headwaters downstream to mouth |
| Clinton | Van Sickle Hollow | Paddy Run | Headwaters downstream to mouth |
| Clinton | Water Trough Hollow | Laurely Fork | Headwaters downstream to mouth |
| Clinton | Weaver Hollow | Paddy Run | Headwaters downstream to mouth |
| Clinton | Wertz Hollow | Benjamin Run | Headwaters downstream to mouth |
| Clinton | White And Burney Hollow | McNerny Branch | Headwaters downstream to mouth |
| Clinton | Wildcat Hollow | Rock Run | Headwaters downstream to mouth |
| Clinton | Wildcat Hollow | Rattlesnake Run | Headwaters downstream to mouth |
| Clinton | Woodley Draft | Drury Run | Headwaters downstream to mouth |
| Clinton | Abes Run | Left Branch Hyner Run | Headwaters downstream to mouth |
| Clinton | Amos Branch | Birch Island Run | Headwaters downstream to mouth |
| Clinton | Axe Factory Run | Fishing Creek | Headwaters downstream to mouth |
| Clinton | Baker Run | West Branch Susquehanna River | Headwaters downstream to mouth |
| Clinton | Baldwin Branch | Young Womans Creek | Headwaters downstream to mouth |
| Clinton | Barney Run | West Branch Susquehanna River | Headwaters downstream to mouth |
| Clinton | Bear Run | West Branch Big Run | Headwaters downstream to mouth |
| Clinton | Bear Run | Fishing Creek | Headwaters downstream to mouth |
| Clinton | Bearfield Run | Kettle Creek | Headwaters downstream to mouth |
| Clinton | Beaverdam Run | Kettle Creek | Headwaters downstream to mouth |
| Clinton | Benjamin Run | Clendenin Branch Baker Run | Headwaters downstream to mouth |
| Clinton | Benson Run | Baldwin Branch | Headwaters downstream to mouth |
| Clinton | Big McCloskey Run | West Branch Susquehanna River | Headwaters downstream to mouth |
| Clinton | Big Plum Run | Chatham Run | Headwaters downstream to mouth |
| Clinton | Birch Island Run | West Branch Susquehanna River | Headwaters downstream to mouth |
| Clinton | Bird Run | Tangascootack Creek | Headwaters downstream to mouth |
| Clinton | Bloody Run | Burns Run | Headwaters downstream to mouth |
| Clinton | Boiler Run | North Fork Tangascootack Creek | Headwaters downstream to mouth |
| Clinton | Brewery Run | West Branch Susquehanna River | Headwaters downstream to mouth |
| Clinton | Bull Run | Young Womans Creek | Headwaters downstream to mouth |
| Clinton | Bull Run | Fishing Creek | Headwaters downstream to mouth |
| Clinton | Caldwell Run | West Branch Susquehanna River | Headwaters downstream to mouth |
| Clinton | Calhoun Branch | Trout Run | Headwaters downstream to mouth |
| Clinton | Camp Run | Cooks Run | Headwaters downstream to mouth |
| Clinton | Campbell Run | Lick Run | Headwaters downstream to mouth |
| Clinton | Carey Run | Kettle Creek | Headwaters downstream to mouth |
| Clinton | Cedar Run | Fishing Creek | Headwaters downstream to mouth |
| Clinton | Chatham Run | West Branch Susquehanna River | Headwaters downstream to mouth |
| Clinton | Cherry Run | Fishing Creek | Headwaters downstream to mouth |

| COUNTY | STREAM NAME | TRIBUTARY TO | SECTION LIMITS |
|---------|-------------------------------|-----------------------------------|--------------------------------|
| Clinton | Clendenin Branch Baker Run | Baker Run | Headwaters downstream to mouth |
| Clinton | Cold Fork | Baker Run | Headwaters downstream to mouth |
| Clinton | Cole Run | Cooks Run | Headwaters downstream to mouth |
| Clinton | Commissioners Run | Sinnemahoning Creek | Headwaters downstream to mouth |
| Clinton | Cooks Run | West Branch Susquehanna River | Headwaters to Rock Run. |
| Clinton | Coon Run | Swamp Branch | Headwaters downstream to mouth |
| Clinton | Cooper Run | Long Run | Headwaters downstream to mouth |
| Clinton | Cougar Run | Left Branch Hyner Run | Headwaters downstream to mouth |
| Clinton | County Line Branch | Young Womans Creek | Headwaters downstream to mouth |
| Clinton | County Line Run | Hammersley Fork | Headwaters downstream to mouth |
| Clinton | Cowlick Run | North Fork Tangascootack Creek | Headwaters downstream to mouth |
| Clinton | Crabapple Run | Mill Run | Headwaters downstream to mouth |
| Clinton | Craig Fork | Lick Run | Headwaters downstream to mouth |
| Clinton | Cranberry Run | Clendenin Branch Baker Run | Headwaters downstream to mouth |
| Clinton | Crawford Branch | Cooks Run | Headwaters downstream to mouth |
| Clinton | Daugherty Run | Kettle Creek | Headwaters downstream to mouth |
| Clinton | Dennison Fork | Fish Dam Run | Headwaters downstream to mouth |
| Clinton | Drury Run | West Branch Susquehanna River | Headwaters to Stony Run. |
| Clinton | Dry Run | West Branch Susquehanna River | Headwaters downstream to mouth |
| Clinton | Eagleton Run | Baker Run | Headwaters downstream to mouth |
| Clinton | East Branch Big Run | Big Run | Headwaters downstream to mouth |
| Clinton | East Branch Hyner Run | Hyner Run | Headwaters downstream to mouth |
| Clinton | East Branch Queens Run | Queens Run | Headwaters downstream to mouth |
| Clinton | East Kammerdiner Run | McElhattan Creek | Headwaters downstream to mouth |
| Clinton | Eastville Run | Fishing Creek | Headwaters downstream to mouth |
| Clinton | Elm Camp Run | Kettle Creek | Headwaters downstream to mouth |
| Clinton | Ferney Run | West Branch Susquehanna River | Headwaters downstream to mouth |
| Clinton | First Fork Barney Run | Barney Run | Headwaters downstream to mouth |
| Clinton | Fish Dam Run | West Branch Susquehanna River | Headwaters downstream to mouth |
| Clinton | Fishing Creek | Bald Eagle Creek | Headwaters downstream to mouth |
| Clinton | Gann Run | Rockey Run | Headwaters downstream to mouth |
| Clinton | Gottshall Run | Rauchtown Creek | Headwaters downstream to mouth |
| Clinton | Gravel Lick | Hall Run | Headwaters downstream to mouth |
| Clinton | Greene Branch | Trout Run | Headwaters downstream to mouth |
| Clinton | Greenlick Run | Left Branch Young Womans Creek | Headwaters downstream to mouth |
| Clinton | Hall Run | West Branch Susquehanna River | Headwaters downstream to mouth |
| Clinton | Hammersley Fork | Kettle Creek | Headwaters downstream to mouth |
| Clinton | Harveys Run | Bald Eagle Creek | Headwaters downstream to mouth |

| COUNTYSTREAM NAMETRIBUTARY TOSECTION LIMITSClintonHastings Branch Rock RunRock RunHeadwaters downstream to mouth Rock RunClintonHenry RunWest Branch Susquehanna RiverHeadwaters downstream to mouth Susquehanna RiverClintonHenry RunWest Branch Susquehanna RiverHeadwaters downstream to mouth Susquehanna RiverClintonHenry RunKettle CreekHeadwaters downstream to mouth Susquehanna RiverClintonHolland RunWest Branch Susquehanna RiverHeadwaters downstream to mouth Susquehanna RiverClintonHuff RunWest Branch Susquehanna RiverHeadwaters downstream to mouth Susquehanna RiverClintonHyner RunWest Branch Susquehanna RiverHeadwaters downstream to mouth Susquehanna RiverClintonIndian Camp RunKettle CreekHeadwaters downstream to mouth Susquehanna RiverClintonJ U BranchBurns RunHeadwaters downstream to mouth Susquehanna RiverClintonJohn Summerson BranchTrout RunHeadwaters downstream to mouth Susquehanna RiverClintonJohn Summerson BranchTrout RunHeadwaters downstream to mouth Susquehanna RiverClintonJohnson RunWest Branch Susquehanna RiverHeadwaters downstream to mouth Susquehanna RiverClintonJohnson RunWest Branch Susquehanna RiverHeadwaters downstream to mouth Susquehanna RiverClintonJohnson RunWest Branch Susquehanna RiverHeadwaters downstream to mouth Susquehanna Rive | |
|--|---|
| ClintonHenry RunWest Branch Susquehanna RiverHeadwaters downstream to mouthClintonHensel ForkPaddy RunHeadwaters downstream to mouthClintonHevner RunKettle CreekHeadwaters downstream to mouthClintonHogstock RunKettle CreekHeadwaters downstream to mouthClintonHolland RunWest Branch Susquehanna RiverHeadwaters downstream to mouthClintonHuff RunWest Branch Susquehanna RiverHeadwaters downstream to mouthClintonHuff RunWest Branch Susquehanna RiverHeadwaters downstream to mouthClintonHyner RunWest Branch Susquehanna RiverHeadwaters downstream to mouthClintonJ U BranchBurns RunHeadwaters downstream to mouthClintonJ U BranchBurns RunHeadwaters downstream to mouthClintonJews RunWest Branch Susquehanna RiverHeadwaters downstream to mouthClintonJohn Summerson BranchTrout RunHeadwaters downstream to mouthClintonJohnson RunWest Branch Susquehanna RiverHeadwaters downstream to mouthClintonJohnson Run | h |
| Susquehanna RiverClintonHensel ForkPaddy RunHeadwaters downstream to mouthClintonHevner RunKettle CreekHeadwaters downstream to mouthClintonHogstock RunKettle CreekHeadwaters downstream to mouthClintonHolland RunWest Branch Susquehanna RiverHeadwaters downstream to mouthClintonHuff RunWest Branch Susquehanna RiverHeadwaters downstream to mouthClintonHuff RunWest Branch Susquehanna RiverHeadwaters downstream to mouthClintonIndian Camp RunKettle CreekHeadwaters downstream to mouthClintonIndian Camp RunKettle CreekHeadwaters downstream to mouthClintonJ U BranchBurns RunHeadwaters downstream to mouthClintonJamison RunMcElhattan CreekHeadwaters downstream to mouthClintonJohn Summerson BranchTrout RunHeadwaters downstream to mouthClintonJohnson RunWest Branch Susquehanna RiverHeadwaters downstream to mouthClintonKettle CreekHeadwaters downstream to mouthClintonJohnson RunWest Branch Susquehanna RiverHeadwaters downstream to mouthClintonKettle CreekWest Branch Susquehanna RiverHeadwaters downstream to mouthClintonJohnson RunWest Branch Susquehanna RiverHeadwaters downstream to mouthClintonJohnson RunWest Branch Susquehanna RiverHeadwaters downstream to mouthClintonKettle CreekWest Branch <br< td=""><td>_</td></br<> | _ |
| ClintonHevner RunKettle CreekHeadwaters downstream to mouthClintonHogstock RunKettle CreekHeadwaters downstream to mouthClintonHolland RunWest Branch Susquehanna RiverHeadwaters downstream to mouthClintonHuff RunWest Branch Susquehanna RiverHeadwaters downstream to mouthClintonHuff RunWest Branch Susquehanna RiverHeadwaters downstream to mouthClintonHyner RunWest Branch Susquehanna RiverHeadwaters downstream to mouthClintonIndian Camp RunKettle CreekHeadwaters downstream to mouthClintonJ U BranchBurns RunHeadwaters downstream to mouthClintonJ U BranchBurns RunHeadwaters downstream to mouthClintonJamison RunMcElhattan CreekHeadwaters downstream to mouthClintonJohn Summerson BranchTrout RunHeadwaters downstream to mouthClintonJohnson RunWest Branch Susquehanna RiverHeadwaters downstream to mouthClintonKettle CreekWest Branch Susquehanna RiverHeadwaters downstream to mouthClintonJohnson RunWest Branch Susquehanna RiverHeadwaters downstream to mouthClintonKettle CreekWest Branch Susquehanna RiverHeadwaters downstream to mouthClintonJohnson RunWest Branch Susquehanna RiverHeadwaters downstream to mouthClintonKettle CreekWest Branch Susquehanna RiverHeadwaters downstream to mouthClintonKettle Creek< | h |
| ClintonHogstock RunKettle CreekHeadwaters downstream to mouth Susquehanna RiverClintonHolland RunWest Branch Susquehanna RiverHeadwaters downstream to mouth Susquehanna RiverClintonHuff RunWest Branch Susquehanna RiverHeadwaters downstream to mouth Susquehanna RiverClintonHyner RunWest Branch Susquehanna RiverHeadwaters downstream to mouth Susquehanna RiverClintonIndian Camp RunKettle CreekHeadwaters downstream to mouth Susquehanna RiverClintonJ U BranchBurns RunHeadwaters downstream to mouth Susquehanna RiverClintonJamison RunMcElhattan CreekHeadwaters downstream to mouth Susquehanna RiverClintonJohn Summerson BranchTrout RunHeadwaters downstream to mouth Susquehanna RiverClintonJohnson RunWest Branch Susquehanna RiverHeadwaters downstream to mouth Susquehanna RiverClintonKettle CreekWest Branch Susquehanna RiverHeadwaters downstream to mouth Susquehanna RiverClintonJohn Summerson BranchTrout RunHeadwaters downstream to mouth Susquehanna RiverClintonKettle CreekWest Branch Susquehanna RiverHeadwaters downstream to mouth Susquehanna RiverClintonJohnson RunWest Branch Susquehanna RiverHeadwaters downstream to mouth Susquehanna RiverClintonKettle CreekWest Branch Susquehanna RiverHeadwaters downstream to mouth Susquehanna RiverClintonJohnson RunWest Branch Susqueh | h |
| ClintonHolland RunWest Branch Susquehanna RiverHeadwaters downstream to mouth Susquehanna RiverClintonHuff RunWest Branch Susquehanna RiverHeadwaters downstream to mouth Susquehanna RiverClintonHyner RunWest Branch Susquehanna RiverHeadwaters downstream to mouth Susquehanna RiverClintonIndian Camp RunKettle CreekHeadwaters downstream to mouth Susquehanna RiverClintonJ U BranchBurns RunHeadwaters downstream to mouth ClintonClintonJamison RunMcElhattan CreekHeadwaters downstream to mouth Susquehanna RiverClintonJohn Summerson BranchTrout RunHeadwaters downstream to mouth Susquehanna RiverClintonJohnson RunWest Branch Susquehanna RiverHeadwaters downstream to mouth Susquehanna RiverClintonKettle CreekWest Branch Susquehanna RiverHeadwaters downstream to mouth Susquehanna RiverClintonJohnson RunWest Branch Susquehanna RiverHeadwaters downstream to mouth Susquehanna RiverClintonKettle CreekWest Branch Susquehanna RiverHeadwaters downstream to mouth Susquehanna RiverClintonKettle CreekWest Branch Susquehanna RiverHeadwaters to Cross Fork. | h |
| ClintonHuff RunWest Branch Susquehanna RiverHeadwaters downstream to mouth Susquehanna RiverClintonHyner RunWest Branch Susquehanna RiverHeadwaters downstream to mouth Susquehanna RiverClintonIndian Camp RunKettle CreekHeadwaters downstream to mouth Susquehanna RiverClintonJ U BranchBurns RunHeadwaters downstream to mouth ClintonClintonJ U BranchBurns RunHeadwaters downstream to mouth ClintonClintonJamison RunMcElhattan CreekHeadwaters downstream to mouth Susquehanna RiverClintonJohn Summerson BranchTrout RunHeadwaters downstream to mouth Susquehanna RiverClintonJohnson RunWest Branch Susquehanna RiverHeadwaters downstream to mouth Susquehanna RiverClintonKettle CreekWest Branch Susquehanna RiverHeadwaters downstream to mouth Susquehanna RiverClintonKettle CreekWest Branch Susquehanna RiverHeadwaters downstream to mouth Susquehanna River | h |
| ClintonHyner RunWest Branch Susquehanna RiverHeadwaters downstream to mouth Susquehanna RiverClintonIndian Camp RunKettle CreekHeadwaters downstream to mouth Headwaters downstream to mouth ClintonClintonJ U BranchBurns RunHeadwaters downstream to mouth Headwaters downstream to mouth ClintonClintonJamison RunMcElhattan CreekHeadwaters downstream to mouth Susquehanna RiverClintonJews RunWest Branch Susquehanna RiverHeadwaters downstream to mouth Susquehanna RiverClintonJohn Summerson BranchTrout RunHeadwaters downstream to mouth Susquehanna RiverClintonJohnson RunWest Branch Susquehanna RiverHeadwaters downstream to mouth Susquehanna RiverClintonKettle CreekWest Branch Susquehanna RiverHeadwaters downstream to mouth Susquehanna River | h |
| ClintonIndian Camp RunKettle CreekHeadwaters downstream to mouthClintonJ U BranchBurns RunHeadwaters downstream to mouthClintonJamison RunMcElhattan CreekHeadwaters downstream to mouthClintonJews RunWest Branch Susquehanna RiverHeadwaters downstream to mouthClintonJohn Summerson BranchTrout RunHeadwaters downstream to mouthClintonJohnson RunWest Branch Susquehanna RiverHeadwaters downstream to mouthClintonKettle CreekWest Branch Susquehanna RiverHeadwaters downstream to mouthClintonKettle CreekWest Branch Susquehanna RiverHeadwaters downstream to mouth | h |
| ClintonJ U BranchBurns RunHeadwaters downstream to mouthClintonJamison RunMcElhattan CreekHeadwaters downstream to mouthClintonJews RunWest Branch Susquehanna RiverHeadwaters downstream to mouthClintonJohn Summerson BranchTrout RunHeadwaters downstream to mouthClintonJohnson RunWest Branch Susquehanna RiverHeadwaters downstream to mouthClintonKettle CreekWest Branch Susquehanna RiverHeadwaters downstream to mouth | h |
| ClintonJamison RunMcElhattan CreekHeadwaters downstream to mouthClintonJews RunWest Branch Susquehanna RiverHeadwaters downstream to mouthClintonJohn Summerson BranchTrout RunHeadwaters downstream to mouthClintonJohnson RunWest Branch Susquehanna RiverHeadwaters downstream to mouthClintonKettle CreekWest Branch Susquehanna RiverHeadwaters downstream to mouth | h |
| ClintonJews RunWest Branch Susquehanna RiverHeadwaters downstream to mouth Headwaters downstream to mouth Headwaters downstream to mouth BranchClintonJohnson RunWest Branch Susquehanna RiverHeadwaters downstream to mouth Headwaters downstream to mouth Susquehanna RiverClintonKettle CreekWest Branch Susquehanna RiverHeadwaters to Cross Fork. | h |
| Susquehanna RiverClintonJohn Summerson BranchTrout RunHeadwaters downstream to mouth Susquehanna RiverClintonJohnson RunWest Branch Susquehanna RiverHeadwaters downstream to mouth Susquehanna RiverClintonKettle CreekWest Branch Susquehanna RiverHeadwaters to Cross Fork. | h |
| BranchClintonJohnson RunWest Branch Susquehanna RiverHeadwaters downstream to mouth Susquehanna RiverClintonKettle CreekWest Branch Susquehanna RiverHeadwaters to Cross Fork. | h |
| Clinton Kettle Creek West Branch Headwaters to Cross Fork. Susquehanna River | h |
| Susquehanna River | h |
| Clinton Krape Run Rockey Run Headwaters downstream to mouth | |
| The formation of the fo | h |
| Clinton Laurelly Fork Young Womans Creek Headwaters downstream to mouth | h |
| Clinton Laurely Fork Hall Run Headwaters downstream to mouth | h |
| Clinton Lebo Branch Crawford Branch Headwaters downstream to mouth | h |
| Clinton Lebo Run Young Womans Creek Headwaters downstream to mouth | h |
| Clinton Left Branch Boiler Run Boiler Run Headwaters downstream to mouth | h |
| Clinton Left Branch Hyner Run Headwaters downstream to mouth Hyner Run | h |
| Clinton Left Branch Lieb Run Headwaters downstream to mouth Lieb Run | h |
| Clinton Left Branch Montour Run Headwaters downstream to mouth Montour Run | h |
| Clinton Left Branch Puncheon Run Headwaters downstream to mouth Puncheon Run | h |
| Clinton Left Branch Young Womans Creek Headwaters downstream to mouth Young Womans Creek | h |
| Clinton Left Fork Bearfield Run Bearfield Run Headwaters downstream to mouth | h |
| Clinton Left Fork Beaverdam Beaverdam Run Headwaters downstream to mouth Run | h |
| Clinton Left Fork Greene Branch Headwaters downstream to mouth Greene Branch | h |
| Clinton Left Fork Hevner Run Hevner Run Headwaters downstream to mouth | h |
| Clinton Left Fork Smith Run Smith Run Headwaters downstream to mouth | h |
| Clinton Lick Run Cooks Run Headwaters downstream to mouth | h |
| Clinton Lick Run West Branch Headwaters downstream to mouth Susquehanna River | h |
| Clinton Little Birch Island Run Birch Island Run Headwaters downstream to mouth | h |
| Clinton Little Bougher Run West Branch Headwaters downstream to mouth Susquehanna River | h |

| COUNTY | STREAM NAME | TRIBUTARY TO | SECTION LIMITS |
|---------|-----------------------------------|-----------------------------------|---|
| Clinton | Little Eagleton Run | Eagleton Run | Headwaters downstream to mouth |
| Clinton | Little Fishing Creek | Fishing Creek | Headwaters to Roaring Run. |
| Clinton | Little Greenlick Run | Greenlick Run | Headwaters downstream to mouth |
| Clinton | Little McCloskey Run | West Branch Susquehanna River | Headwaters downstream to mouth |
| Clinton | Little Plum Run | Big Plum Run | Headwaters downstream to mouth |
| Clinton | Lock Branch | John Summerson Branch | Headwaters downstream to mouth |
| Clinton | Long Fork | Hyner Run | Headwaters downstream to mouth |
| Clinton | Long Run | Fishing Creek | Headwaters downstream to mouth |
| Clinton | Love Run | Henry Run | Headwaters downstream to mouth |
| Clinton | Lucus Run | McElhattan Creek | Headwaters downstream to mouth |
| Clinton | Matter Run | McElhattan Creek | Headwaters downstream to mouth |
| Clinton | McCloskey Run | West Branch Susquehanna River | Headwaters downstream to mouth |
| Clinton | McCoy Run | Kettle Creek | Headwaters downstream to mouth |
| Clinton | McCraney Run | Young Womans Creek | Headwaters downstream to mouth |
| Clinton | McElhattan Creek | West Branch Susquehanna River | Headwaters downstream to mouth |
| Clinton | McNerny Branch | Paddy Run | Headwaters downstream to mouth |
| Clinton | Middle Branch Big Run | Big Run | Headwaters to UNT upstream of Sinking Spring Branch. |
| Clinton | Middle Branch Queens Run | Queens Run | Headwaters downstream to mouth |
| Clinton | Mill Branch | North Fork Tangascootack Creek | Headwaters downstream to mouth |
| Clinton | Mill Creek | Fishing Creek | Headwaters downstream to mouth |
| Clinton | Mill Run | Sinnemahoning Creek | Headwaters downstream to mouth |
| Clinton | Mill Run | West Branch Susquehanna River | Headwaters downstream to mouth |
| Clinton | Moccasin Run | Sinnemahoning Creek | Headwaters downstream to mouth |
| Clinton | Montour Run | Sinnemahoning Creek | Headwaters downstream to mouth |
| Clinton | Monument Run | Beech Creek | Headwaters downstream to mouth |
| Clinton | Mudlick Run | Left Branch Young Womans Creek | Headwaters downstream to mouth |
| Clinton | North Fork Tangascootack Creek | Tangascootack Creek | Headwaters downstream to mouth |
| Clinton | Onion Run | Cooks Run | Headwaters downstream to mouth |
| Clinton | Osborne Branch | Shingle Branch | Headwaters downstream to mouth |
| Clinton | Owl Run | Burns Run | Headwaters downstream to mouth |
| Clinton | Packer Fork | Burns Run | Headwaters downstream to mouth |
| Clinton | Paddy Run | West Branch Susquehanna River | Headwaters downstream to mouth |
| Clinton | Page Run | Kettle Creek | Headwaters downstream to mouth |
| Clinton | Pepper Run | Long Run | Headwaters downstream to mouth |
| Clinton | Porter Branch | Shingle Branch | Headwaters downstream to mouth |
| Clinton | Puncheon Run | North Fork Tangascootack Creek | Headwaters downstream to mouth |
| Clinton | Queens Run | West Branch Susquehanna River | Headwaters downstream to mouth |
| Clinton | Rattlesnake Run | West Branch Susquehanna River | Headwaters downstream to mouth |

| COUNTY | STREAM NAME | TRIBUTARY TO | SECTION LIMITS |
|---------|-------------------------------|-----------------------------------|--------------------------------|
| Clinton | Right Branch | Hyner Run | Headwaters downstream to mouth |
| | Hyner Run | · | |
| Clinton | Right Branch Lieb Run | Lieb Run | Headwaters downstream to mouth |
| Clinton | Right Fork Bearfield Run | Bearfield Run | Headwaters downstream to mouth |
| Clinton | Right Fork Beaverdam Run | Beaverdam Run | Headwaters downstream to mouth |
| Clinton | Right Fork Greene Branch | Greene Branch | Headwaters downstream to mouth |
| Clinton | Right Fork Hevner Run | Hevner Run | Headwaters downstream to mouth |
| Clinton | Ritchie Run | West Branch Susquehanna River | Headwaters downstream to mouth |
| Clinton | Robbins Run | Lick Run | Headwaters downstream to mouth |
| Clinton | Rock Run | Cooks Run | Headwaters downstream to mouth |
| Clinton | Rock Run | Shoemaker Branch Baker Run | Headwaters downstream to mouth |
| Clinton | Rockey Run | Rauchtown Creek | Headwaters downstream to mouth |
| Clinton | Roger Run | Clendenin Branch Baker Run | Headwaters downstream to mouth |
| Clinton | Round Island Run | Sinnemahoning Creek | Headwaters downstream to mouth |
| Clinton | Sandy Run | Drury Run | Headwaters downstream to mouth |
| Clinton | Schreckengast Gap Run | Fishing Creek | Headwaters downstream to mouth |
| Clinton | Scoval Branch | Osborne Branch | Headwaters downstream to mouth |
| Clinton | Second Fork Barney Run | Barney Run | Headwaters downstream to mouth |
| Clinton | Shaney Brook | Young Womans Creek | Headwaters downstream to mouth |
| Clinton | Shingle Branch | Left Branch Young Womans Creek | Headwaters downstream to mouth |
| Clinton | Shintown Run | West Branch Susquehanna River | Headwaters downstream to mouth |
| Clinton | Shoemaker Branch Baker Run | Baker Run | Headwaters downstream to mouth |
| Clinton | Sinking Spring Branch | Middle Branch Big Run | Headwaters downstream to mouth |
| Clinton | Smith Run | West Branch Susquehanna River | Headwaters downstream to mouth |
| Clinton | Smokehouse Run | Shoemaker Branch Baker Run | Headwaters downstream to mouth |
| Clinton | Spicewood Run | Kettle Creek | Headwaters downstream to mouth |
| Clinton | Spring Run | Right Branch Hyner Run | Headwaters downstream to mouth |
| Clinton | Spring Run | McElhattan Creek | Headwaters downstream to mouth |
| Clinton | Spring Run | Fishing Creek | Headwaters downstream to mouth |
| Clinton | Spruce Run | Long Run | Headwaters downstream to mouth |
| Clinton | Staver Run | Lick Run | Headwaters downstream to mouth |
| Clinton | Stewart Run | Kettle Creek | Headwaters downstream to mouth |
| Clinton | Sugar Camp Run | Kettle Creek | Headwaters downstream to mouth |
| Clinton | Sugarcamp Run | West Branch Susquehanna River | Headwaters downstream to mouth |
| Clinton | Sulphur Spring | Mill Creek | Headwaters downstream to mouth |
| Clinton | Summerson Run | Young Womans Creek | Headwaters downstream to mouth |

PENNSYLVANIA BULLETIN, VOL. 33, NO. 51, DECEMBER 20, 2003

SECTION LIMITS

TRIBUTARY TO

COUNTY

Clinton

Clinton

Clinton

Clinton Clinton

Clinton Clinton Clinton Clinton Clinton

Clinton

Clinton

Clinton Clinton Clinton Clinton Clinton

Columbia Columbia Columbia Columbia Columbia Columbia Columbia Columbia Columbia

Columbia

Columbia

Columbia Columbia Columbia Columbia

Columbia Columbia Columbia

Huntington Creek

STREAM NAME

| SIKEAM NAME | IRIBUTART TU | SECTION LIMITS |
|------------------------------|----------------------------------|---|
| Swamp Branch | East Branch Big Run | Headwaters downstream to mouth |
| Tangascootack Creek | West Branch Susquehanna River | Headwaters to Muddy Run and Conf N Fk to Conf S Fk. |
| Tarkiln Branch | Shoemaker Branch Baker Run | Headwaters downstream to mouth |
| Taylor Fork | Benjamin Run | Headwaters downstream to mouth |
| Teats Run | West Branch Susquehanna River | Headwaters downstream to mouth |
| Trout Run | Kettle Creek | Headwaters downstream to mouth |
| Twin Run | Beech Creek | Headwaters downstream to mouth |
| Twomile Run | Kettle Creek | Headwaters to 100m ups of conf Middle Branch. |
| UNT to Baldwin Branch | Baldwin Branch | Headwaters downstream to mouth |
| Washburn Run | Long Run | Headwaters downstream to mouth |
| West Branch Big Run | Big Run | Headwaters downstream to mouth |
| West Branch Lick Run | Lick Run | Headwaters downstream to mouth |
| West Branch Queens Run | Queens Run | Headwaters downstream to mouth |
| West Kammerdiner Run | Harveys Run | Headwaters downstream to mouth |
| Wilcox Branch | County Line Branch | Headwaters downstream to mouth |
| Wistar Run | Grass Flats Run | Headwaters downstream to mouth |
| Wolf Gap Run | Fishing Creek | Headwaters downstream to mouth |
| Wykoff Branch | Trout Run | Headwaters downstream to mouth |
| Young Womans Creek | West Branch Susquehanna River | Headwaters downstream to mouth |
| Fallow Hollow | Coles Creek | Headwaters downstream to mouth |
| Hess Hollow | Coles Creek | Headwaters downstream to mouth |
| Long Hollow | Catawissa Creek | Headwaters downstream to mouth |
| York Hollow | West Creek | Headwaters downstream to mouth |
| Ashelman Run | Coles Creek | Headwaters downstream to mouth |
| Beaver Run | Catawissa Creek | Moyers farm downstream to mouth |
| Briar Creek | Susquehanna River | Headwaters downstream to W. Br. Briar Creek |
| Chimneystack Run | Coles Creek | Headwaters downstream to mouth |
| Coles Creek | Fishing Creek | Headwaters downstream to mouth |
| Devil Hole Run | Kline HollowRun | Headwaters downstream to mouth |
| East Branch Briar Creek | Briar Creek | Headwaters downstream to Briar Ck Rs. |
| East Branch Fishing Creek | Fishing Creek | Headwaters downstream to mouth |
| Elk Run | West Branch Fishing Creek | Headwaters downstream to mouth |
| Fisher Run | Catawissa Creek | Headwaters downstream to mouth |
| Fishing Creek | Susquehanna River | Headwaters downstream to Raven Ck |
| Furnace Run | Catawissa Creek | Headwaters downstream to mouth |
| Glen Brook | East Branch Briar Creek | Headwaters downstream to Berwick Rs. |
| Green Creek | Fishing Creek | Headwaters downstream to mouth |
| Hemlock Creek | Fishing Creek | Headwaters downstream to mouth |
| House the street Coursels | Etable a Caral | II Journal Journal and the second |

Headwaters downstream to mouth

Fishing Creek

| COUNTY | STREAM NAME | TRIBUTARY TO | SECTION LIMITS |
|----------|-------------------------------|-------------------------------|---|
| Columbia | Kline Hollow Run | Little Fishing Creek | Headwaters downstream to mouth |
| Columbia | Klingermans Run | Catawissa Creek | Headwaters downstream to mouth |
| Columbia | Lick Run | Little Fishing Creek | Headwaters downstream to mouth |
| Columbia | Lick Run | Roaring Creek | Headwaters downstream to mouth |
| Columbia | Little Brier Run | Little Fishing Creek | Headwaters downstream to mouth |
| Columbia | Little Fishing Creek | Fishing Creek | Headwaters downstream to Eyers Grove |
| Columbia | Little Pine Creek | Pine Creek | Headwaters downstream to mouth |
| Columbia | Marsh Run | Coles Creek | Headwaters downstream to mouth |
| Columbia | Mill Creek | Roaring Creek | Headwaters downstream to mouth |
| Columbia | Mugser Run | South Branch Roaring Creek | Fisherdale downstream to mouth |
| Columbia | Nescopeck Creek | Susquehanna River | SGL #187 upstream boundary downstream to old bridge south of Lake Francis |
| Columbia | Pine Creek | Huntington Creek | T-541 downstream to mouth |
| Columbia | Raven Creek | Fishing Creek | Headwaters downstream to mouth |
| Columbia | Roaring Creek | Susquehanna River | Headwaters downstream to 3400 meters upstream of mouth |
| Columbia | Scotch Run | Catawissa Creek | Headwaters downstream to mouth |
| Columbia | Shingle Run | West Branch Run | Headwaters downstream to mouth |
| Columbia | South Branch Roaring Creek | Roaring Creek | Headwaters downstream to mouth |
| Columbia | Spencer Run | West Creek | Headwaters downstream to mouth |
| Columbia | Spruce Run | Little Fishing Creek | Headwaters downstream to mouth |
| Columbia | Stony Brook | Fishing Creek | Headwaters downstream to mouth |
| Columbia | Tenmile Run | Susquehanna River | Headwaters downstream to T-409 |
| Columbia | West Branch Briar Creek | Briar Creek | Headwaters downstream to UNT |
| Columbia | West Branch Fishing Creek | Fishing Creek | Headwaters downstream to mouth |
| Columbia | West Branch Run | Little Fishing Creek | Headwaters downstream to mouth |
| Columbia | West Creek | Fishing Creek | Headwaters downstream to mouth |
| Columbia | Wolfhouse Run | Little Fishing Creek | Headwaters downstream to mouth |
| Crawford | Caldwell Creek | Pine Creek | Headwaters downstream to mouth |
| Crawford | Church Run | Oil Creek | Headwaters downstream to mouth |
| Crawford | Deckard Run | Little Sugar Creek | Headwaters downstream to mouth |
| Crawford | Dolly Run | Shirley Run | Headwaters downstream to mouth |
| Crawford | Dry Run | Sugar Creek | Headwaters downstream to mouth |
| Crawford | East Branch Sugar Creek | Sugar Creek | Headwaters downstream to mouth |
| Crawford | Henderson Run | Pine Creek | Headwaters downstream to mouth |
| Crawford | Hummer Creek | Thompson Creek | Headwaters downstream to mouth |
| Crawford | Little Conneauttee Creek | Conneauttee Creek | Headwaters downstream to mouth |
| Crawford | McLaughlin Creek | Thompson Creek | Headwaters downstream to mouth |
| Crawford | Pine Creek | Oil Creek | Headwaters downstream to mouth |
| Crawford | Porky Run | Caldwell Creek | Headwaters downstream to mouth |
| Crawford | Red Run | East Branch Sugar Creek | Headwaters downstream to mouth |
| Crawford | Shirley Run | Thompson Creek | Headwaters downstream to mouth |
| | | | |

| COUNTY | STREAM NAME | TRIBUTARY TO | SECTION LIMITS |
|--------------------|--|--|--|
| Crawford | Thompson Creek | Oil Creek | Headwaters downstream to mouth |
| Cumberland | Bettem Hollow | Yellow Breeches Creek | Headwaters downstream to mouth |
| Cumberland | Dead Woman Hollow | Mountain Creek | Headwaters downstream to mouth |
| Cumberland | Hairy Springs Hollow | Yellow Breeches Creek | Headwaters downstream to mouth |
| Cumberland | Irishtown Gap Hollow | Yellow Breeches Creek | Headwaters downstream to mouth |
| Cumberland | Kellars Gap Hollow | Bettem Hollow | Headwaters downstream to mouth |
| Cumberland | Kings Gap Hollow | Yellow Breeches Creek | Headwaters downstream to mouth |
| Cumberland | Peach Orchard Hollow | Yellow Breeches Creek | Headwaters downstream to mouth |
| Cumberland | State Road Hollow | Yellow Breeches Creek | Headwaters downstream to mouth |
| Cumberland | Sthromes Hollow | Yellow Breeches Creek | Headwaters downstream to mouth |
| Cumberland | Watery Hollow | Yellow Breeches Creek | Headwaters downstream to mouth |
| Cumberland | Big Spring Creek | Conodoguinet Creek | Headwaters downstream to Nealy Road |
| Cumberland | Cedar Run | Yellow Breeches Creek | Headwaters downstream to mouth |
| Cumberland | Cold Spring Run | Spruce Run | Headwaters downstream to mouth |
| Cumberland | Conodoguinet Creek | Susquehanna River | Headwaters downstream to Letterkenny Reservoir |
| Cumberland | Doubling Gap Creek | Conodoguinet Creek | Headwaters downstream to Doubling Gap Lake |
| Cumberland | Letort Spring Run | Conodoguinet Creek | Headwaters downstream to mouth |
| Cumberland | Mountain Creek | Yellow Breeches Creek | Headwaters downstream to Laurel Lake |
| Cumberland | Old Town Run | Yellow Breeches Creek | Headwaters downstream to mouth |
| Cumberland | Spruce Run | Yellow Breeches Creek | Headwaters downstream to mouth |
| Cumberland | Toms Run | Mountain Creek | Headwaters downstream to mouth |
| Cumberland | Trindle Spring Run | Conodoguinet Creek | Farm Lane bridge off T-605 downstream to Mouth |
| Cumberland | Trout Run | Yellow Breeches Creek | Headwaters downstream to mouth |
| Cumberland | Wertz Run | Conodoguinet Creek | Headwaters downstream to mouth |
| Cumberland | Yellow Breeches Creek | Susquehanna River | Headwaters downstream to 1.6 km downstream Boiling Spring Lake |
| Dauphin | Clark Creek | Susquehanna River | Headwaters downstream to PGC Parking Area |
| Dauphin | Doc Smith Run | West Branch Rattling Creek | Headwaters downstream to mouth |
| Dauphin | East Branch Rattling Creek | Rattling Creek | Headwaters downstream to mouth |
| Dauphin | Manada Creek | Swatara Creek | Headwaters downstream to Furnice Road (T-166) |
| Dauphin | Nine O'clock Run | East Branch Rattling Creek | Headwaters downstream to mouth |
| Dauphin | North Fork Powell Creek | Powell Creek | Headwaters downstream to mouth |
| Dauphin | Rattling Creek | Wiconisco Creek | Headwaters downstream to mouth |
| Dauphin | Shale Run | West Branch Rattling Creek | Headwaters downstream to mouth |
| Dauphin | Smoke Hole Run | | |
| | Shoke Hole Kull | South Fork Powell Creek | Headwaters downstream to mouth |
| Dauphin | South Fork Powell Creek | | Headwaters downstream to mouth Headwaters downstream to mouth |
| Dauphin Dauphin | South Fork Powell | Powell Creek | |
| - | South Fork Powell Creek | Powell Creek Powell Creek Susquehanna River East Branch Rattling Creek | Headwaters downstream to mouth |
| Dauphin | South Fork Powell Creek Spring Creek | Powell Creek Powell Creek Susquehanna River East Branch | Headwaters downstream to mouth Headwaters downstream to mouth |
| Dauphin Dauphin | South Fork Powell Creek Spring Creek Stone Cabin Run West Branch | Powell Creek Powell Creek Susquehanna River East Branch Rattling Creek | Headwaters downstream to mouth Headwaters downstream to mouth Headwaters downstream to mouth |

| COUNTY | STREAM NAME | TRIBUTARY TO | SECTION LIMITS |
|----------|-----------------------|---------------------------------------|---|
| Delaware | Ithan Creek | Darby Creek | Headwaters downstream to mouth |
| Elk | Auman Hollow | Byrnes Run | Headwaters downstream to mouth |
| Elk | Bearwallow Hollow | Johnson Run | Headwaters downstream to mouth |
| Elk | Bell Draft | McDonald Run | Headwaters downstream to mouth |
| Elk | Bell Hollow | North Fork West Creek | Headwaters downstream to mouth |
| Elk | Birch Hollow | Middle Fork East Branch Clarion R. | Headwaters downstream to mouth |
| Elk | Boy Scout Hollow | Clear Creek | Headwaters downstream to mouth |
| Elk | Briggs Hollow | South Fork Straight Creek | Headwaters downstream to mouth |
| Elk | Carlson Hollow | South Fork Straight Creek | Headwaters downstream to mouth |
| Elk | Company Hollow | North Fork West Creek | Headwaters downstream to mouth |
| Elk | Dark Hollow | Dents Run | Headwaters downstream to mouth |
| Elk | Dry Hollow | Johnson Run | Headwaters downstream to mouth |
| Elk | English Draft | Mix Run | Headwaters downstream to mouth |
| Elk | H C Hollow | North Fork West Creek | Headwaters downstream to mouth |
| Elk | Horseshoe Bend Hollow | Byrnes Run | Headwaters downstream to mouth |
| Elk | Howes Hollow | South Fork Straight Creek | Headwaters downstream to mouth |
| Elk | Jenkins Hollow | Middle Fork East Branch Clarion R. | Headwaters downstream to mouth |
| Elk | Larson Hollow | Middle Fork East Branch Clarion R. | Headwaters downstream to mouth |
| Elk | Mealey Hollow | Maple Run | Headwaters downstream to mouth |
| Elk | Mud Lick Hollow | Mix Run | Headwaters downstream to mouth |
| Elk | Myers Hollow | Maple Run | Headwaters downstream to mouth |
| Elk | Naval Hollow | Straight Creek | Headwaters downstream to mouth |
| Elk | Ospeck Hollow | Straight Creek | Headwaters downstream to mouth |
| Elk | Porcupine Draft | Red Run | Headwaters downstream to mouth |
| Elk | Sanders Draft | Red Run | Headwaters downstream to mouth |
| Elk | Spike Hollow | Mix Run | Headwaters downstream to mouth |
| Elk | Toner Hollow | North Fork West Creek | Headwaters downstream to mouth |
| Elk | Transfer Hollow | North Fork West Creek | Headwaters downstream to mouth |
| Elk | Whitman Hollow | North Fork West Creek | Headwaters downstream to mouth |
| Elk | Barr Run | East Branch Hicks Run | Headwaters downstream to mouth |
| Elk | Bear Creek | Clarion River | Headwaters downstream to mouth |
| Elk | Bear Run | Medix Run | Headwaters downstream to mouth |
| Elk | Bear Run | Little Toby Creek | Headwaters downstream to mouth |
| Elk | Bear Wallow Run | Byrnes Run | Headwaters downstream to mouth |
| Elk | Beaver Run | Mosquito Creek | Headwaters downstream to mouth |
| Elk | Belmouth Run | Laurel Run | Headwaters downstream to mouth |
| Elk | Big Mill Creek | Clarion River | Headwaters downstream to Ridgway Rs slackwater |
| Elk | Big Run | Spring Creek | Headwaters downstream to mouth |
| Elk | Bigger Run | East Branch Hicks Run | Headwaters downstream to mouth |
| Elk | Billy Buck Run | Dead Mans Lick | Headwaters downstream to mouth |
| Elk | Bloody Run | Bear Creek | Headwaters downstream to mouth |

| COUNTY | STREAM NAME | TRIBUTARY TO | SECTION LIMITS |
|--------|------------------------------|---|--------------------------------|
| Elk | Boggy Run | Little Toby Creek | Headwaters downstream to mouth |
| Elk | Brandy Camp Creek | Little Toby Creek | Headwaters downstream to mouth |
| Elk | Burch Run | Kersey Run | Headwaters downstream to mouth |
| Elk | Byrnes Run | Kersey Run | Headwaters downstream to mouth |
| Elk | Chaffee Run | South Branch Tionesta Creek | Headwaters downstream to mouth |
| Elk | Cherry Run | Driftwood Branch Sinnemahoning Creek | Headwaters downstream to mouth |
| Elk | Church Run | Clarion River | Headwaters downstream to mouth |
| Elk | Cline Run | Clarion River | Headwaters downstream to mouth |
| Elk | Coon Run | South Branch Tionesta Creek | Headwaters downstream to mouth |
| Elk | Crane Run | South Branch Tionesta Creek | Headwaters downstream to mouth |
| Elk | Crooked Creek | East Branch Clarion River | Headwaters downstream to mouth |
| Elk | Crooked Run | Bear Creek | Headwaters downstream to mouth |
| Elk | Davidson Run | Bear Creek | Headwaters downstream to mouth |
| Elk | Dead Mans Lick | Driftwood Branch Sinnemahoning Creek | Headwaters downstream to mouth |
| Elk | Deible Run | Mix Run | Headwaters downstream to mouth |
| Elk | Dents Run | Bennett Branch Sinnemahoning Creek | Headwaters to Dark Hollow |
| Elk | Devils Hole | Driftwood Branch Sinnemahoning Creek | Headwaters downstream to mouth |
| Elk | Dutch Creek | Crooked Creek | Headwaters downstream to mouth |
| Elk | East Branch Clarion River | Clarion River | Headwaters downstream to mouth |
| Elk | East Branch Hicks Run | Hicks Run | Headwaters downstream to mouth |
| Elk | Hellfire Run | Sawdust Run | Headwaters downstream to mouth |
| Elk | Hoffman Run | Wilson Run | Headwaters downstream to mouth |
| Elk | Hywick Run | Kersey Run | Headwaters downstream to mouth |
| Elk | Irwin Run | Clarion River | Headwaters downstream to mouth |
| Elk | Italian Shanty Run | Bear Creek | Headwaters downstream to mouth |
| Elk | Johnson Run | Bennett Branch Sinnemahoning Creek | Headwaters downstream to mouth |
| Elk | Kay Fork | West Creek | Headwaters downstream to mouth |
| Elk | Kersey Run | Bennett Branch Sinnemahoning Creek | Headwaters downstream to mouth |
| Elk | Laurel Run | Bennett Branch Sinnemahoning Creek | Headwaters to Bell Hollow |
| Elk | Laurel Run | Little Toby Creek | Headwaters downstream to mouth |
| Elk | Little Bear Creek | Bear Creek | Headwaters downstream to mouth |
| Elk | Little Dents Run | Dents Run | Headwaters downstream to mouth |
| Elk | Little Otter Creek | Bear Creek | Headwaters downstream to mouth |
| Elk | Little Wolf Lick Run | Wolf Lick Run | Headwaters downstream to mouth |
| Elk | Little Wolf Run | Wolf Run | Headwaters downstream to mouth |
| Elk | Long Branch Crooked Creek | Crooked Creek | Headwaters downstream to mouth |
| Elk | Long Run | Wilson Run | Headwaters downstream to mouth |

•

.

| COUNTY | STREAM NAME | TRIBUTARY TO | SECTION LIMITS |
|--------|--|---------------------------------------|------------------------------------|
| Elk | Maple Run | Middle Fork | Headwaters downstream to mouth |
| | inapie iran | East Branch Clarion R. | |
| Elk | Maple Run | Bear Creek | Headwaters downstream to mouth |
| Elk | Martin Run | South Branch Tionesta Creek | Headwaters downstream to mouth |
| Elk | Maxwell Run | Clarion River | Headwaters downstream to mouth |
| Elk | McDonald Run | Dents Run | Headwaters downstream to mouth |
| Elk | Mead Run | Little Toby Creek | Headwaters downstream to mouth |
| Elk | Medix Run | Bennett Branch Sinnemahoning Creek | Headwaters downstream to mouth |
| Elk | Meffert Creek | West Branch Clarion River | Headwaters downstream to mouth |
| Elk | Middle Fork East Branch Clarion R. | East Branch Clarion River | Headwaters downstream to mouth |
| Elk | Nearing Run | West Branch Clarion River | Headwaters downstream to mouth |
| Elk | North Fork Straight Creek | Straight Creek | Headwaters downstream to mouth |
| Elk | North Fork West Creek | West Creek | Headwaters downstream to mouth |
| Elk | Oil Creek | West Branch Clarion River | Headwaters downstream to mouth |
| Elk | Oyster Run | Little Toby Creek | Headwaters downstream to mouth |
| Elk | Painter Run | Clarion River | Headwaters downstream to mouth |
| Elk | Pebble Run | Mosquito Creek | Headwaters downstream to mouth |
| Elk | Phalen Run | Brandy Camp Creek | Headwaters downstream to mouth |
| Elk | Pigeon Run | Bear Creek | Headwaters downstream to mouth |
| Elk | Pine Run | Bear Creek | Headwaters downstream to mouth |
| Elk | Pine Run | East Branch Spring Creek | Headwaters downstream to mouth |
| Elk | Pole Road Run | Bear Creek | Headwaters downstream to mouth |
| Elk | Powers Run | Kersey Run | Headwaters downstream to mouth |
| Elk | Powers Run | Clarion River | Headwaters downstream to mouth |
| Elk | Red Lick Run | Bear Creek | Headwaters downstream to mouth |
| Elk | Red Run | Mix Run | Paige Run to Mouth. |
| Elk | Right Hand Fork | Clear Creek | Headwaters downstream to mouth |
| Elk | Rocky Run | West Branch Clarion River | Headwaters downstream to mouth |
| Elk | Sand Spring Run | Kersey Run | Headwaters downstream to mouth |
| Elk | Sand Spring Run | East Branch Hicks Run | Headwaters downstream to mouth |
| Elk | Shanty Run | Bear Creek | Headwaters downstream to mouth |
| Elk | Slide Run | Little Wolf Run | Headwaters downstream to mouth |
| Elk | Slide Run | Big Mill Creek | Headwaters downstream to mouth |
| Elk | South Fork Straight Creek | Straight Creek | Headwaters downstream to mouth |
| Elk | Spencer Run | Big Mill Creek | Headwaters downstream to mouth |
| Elk | Spring Run | Trout Run | Headwaters downstream to mouth |
| Elk | Standing Stone Run | Bear Creek | Headwaters downstream to mouth |
| Elk | Stoney Brook | Spring Run | Headwaters to 0.5 miles downstream |
| Elk | Straight Creek | East Branch Clarion River | Headwaters downstream to mouth |

| COLUMN | | | |
|--|---|--|--|
| COUNTY | STREAM NAME | TRIBUTARY TO | SECTION LIMITS |
| Elk | Sullivan Run | Medix Run | Headwaters downstream to mouth |
| Elk | Threemile Run | East Branch Spring Creek | Headwaters downstream to mouth |
| Elk | Trout Run | Bennett Branch Sinnemahoning Creek | Headwaters downstream to mouth |
| Elk | Twin Lick Run | Bear Creek | Headwaters downstream to mouth |
| Elk | UNT Bear Creek | Bear Creek | Headwaters downstream to mouth |
| Elk | Wellendorf Branch | North Fork Straight Creek | Headwaters downstream to mouth |
| Elk | West Branch Clarion River | Clarion River | Headwaters downstream to mouth |
| Elk | West Branch Hicks Run | Hicks Run | Headwaters downstream to mouth |
| Elk | Wilson Run | West Branch Clarion River | Headwaters downstream to mouth |
| Elk | Windfall Run | Driftwood Branch Sinnemahoning Creek | Headwaters downstream to mouth |
| Elk | Wolf Lick Run | Spring Run | Headwaters downstream to mouth |
| Elk | Wolf Run | South Branch Tionesta Creek | Headwaters downstream to mouth |
| Elk | Wolf Run | West Branch Clarion River | Headwaters downstream to mouth |
| Elk | Wyncoop Run | Clarion River | Headwaters downstream to mouth |
| Erie | Bear Run | Walnut Creek | Headwaters downstream to mouth |
| Erie | Beaver Run | South Branch French Creek | Headwaters downstream to mouth |
| | | | |
| Erie | Brandy Run | Elk Creek | Headwaters downstream to Tannery on LR3018 (Tannery Rd.) |
| Erie Erie | Brandy Run Godfrey Rn | Elk Creek Lake Erie | Headwaters downstream to Tannery on LR3018 (Tannery Rd.) Rt. 5 downstream to mouth |
| | · | | (Tannery Rd.) |
| Erie | Godfrey Rn | Lake Erie | (Tannery Rd.) Rt. 5 downstream to mouth |
| Erie Erie | Godfrey Rn Trout Run | Lake Erie LeBoeuf Creek | (Tannery Rd.) Rt. 5 downstream to mouth Headwaters downstream to mouth |
| Erie Erie Fayette | Godfrey Rn Trout Run Bartons Hollow | Lake Erie LeBoeuf Creek Mountain Creek | (Tannery Rd.) Rt. 5 downstream to mouth Headwaters downstream to mouth Headwaters downstream to mouth |
| Erie Erie Fayette Fayette | Godfrey Rn Trout Run Bartons Hollow Brownfield Hollow | Lake Erie LeBoeuf Creek Mountain Creek Mountain Creek | (Tannery Rd.) Rt. 5 downstream to mouth Headwaters downstream to mouth Headwaters downstream to mouth Headwaters downstream to mouth |
| Erie Erie Fayette Fayette Fayette | Godfrey Rn Trout Run Bartons Hollow Brownfield Hollow Dragoo Hollow | Lake Erie LeBoeuf Creek Mountain Creek Mountain Creek Rubles Run | (Tannery Rd.) Rt. 5 downstream to mouth Headwaters downstream to mouth Headwaters downstream to mouth Headwaters downstream to mouth Headwaters downstream to mouth |
| Erie Erie Fayette Fayette Fayette Fayette | Godfrey Rn Trout Run Bartons Hollow Brownfield Hollow Dragoo Hollow Ryan Hollow | Lake Erie LeBoeuf Creek Mountain Creek Mountain Creek Rubles Run Rubles Run | (Tannery Rd.) Rt. 5 downstream to mouth Headwaters downstream to mouth Headwaters downstream to mouth Headwaters downstream to mouth Headwaters downstream to mouth |
| Erie Erie Fayette Fayette Fayette Fayette Fayette | Godfrey Rn Trout Run Bartons Hollow Brownfield Hollow Dragoo Hollow Ryan Hollow Victor Hollow | Lake Erie LeBoeuf Creek Mountain Creek Mountain Creek Rubles Run Rubles Run Bartons Hollow | (Tannery Rd.) Rt. 5 downstream to mouth Headwaters downstream to mouth |
| Erie Erie Fayette Fayette Fayette Fayette Fayette Fayette | Godfrey Rn Trout Run Bartons Hollow Brownfield Hollow Dragoo Hollow Ryan Hollow Victor Hollow Back Creek | Lake Erie LeBoeuf Creek Mountain Creek Mountain Creek Rubles Run Rubles Run Bartons Hollow Indian Creek | (Tannery Rd.) Rt. 5 downstream to mouth Headwaters downstream to mouth |
| Erie Erie Fayette Fayette Fayette Fayette Fayette Fayette Fayette | Godfrey Rn Trout Run Bartons Hollow Brownfield Hollow Dragoo Hollow Ryan Hollow Victor Hollow Back Creek Bear Run | Lake Erie LeBoeuf Creek Mountain Creek Mountain Creek Rubles Run Rubles Run Bartons Hollow Indian Creek Youghiogheny River | (Tannery Rd.) Rt. 5 downstream to mouth Headwaters downstream to mouth |
| Erie Erie Fayette Fayette Fayette Fayette Fayette Fayette Fayette Fayette | Godfrey Rn Trout Run Bartons Hollow Brownfield Hollow Dragoo Hollow Ryan Hollow Victor Hollow Back Creek Bear Run Buck Run | Lake Erie LeBoeuf Creek Mountain Creek Mountain Creek Rubles Run Rubles Run Bartons Hollow Indian Creek Youghiogheny River Laurel Run | (Tannery Rd.) Rt. 5 downstream to mouth Headwaters downstream to mouth |
| Erie Erie Fayette Fayette Fayette Fayette Fayette Fayette Fayette Fayette Fayette | Godfrey Rn Trout Run Bartons Hollow Brownfield Hollow Dragoo Hollow Ryan Hollow Victor Hollow Back Creek Bear Run Buck Run Chaney Run | Lake Erie LeBoeuf Creek Mountain Creek Mountain Creek Rubles Run Rubles Run Bartons Hollow Indian Creek Youghiogheny River Laurel Run Big Sandy Creek | (Tannery Rd.) Rt. 5 downstream to mouth Headwaters downstream to mouth |
| Erie Erie Fayette Fayette Fayette Fayette Fayette Fayette Fayette Fayette Fayette Fayette Fayette | Godfrey Rn Trout Run Bartons Hollow Brownfield Hollow Dragoo Hollow Ryan Hollow Victor Hollow Back Creek Bear Run Buck Run Chaney Run Clay Run | Lake Erie LeBoeuf Creek Mountain Creek Mountain Creek Rubles Run Rubles Run Bartons Hollow Indian Creek Youghiogheny River Laurel Run Big Sandy Creek Mill Run | (Tannery Rd.) Rt. 5 downstream to mouth Headwaters downstream to mouth |
| Erie Erie Fayette Fayette Fayette Fayette Fayette Fayette Fayette Fayette Fayette Fayette Fayette Fayette | Godfrey Rn Trout Run Bartons Hollow Brownfield Hollow Dragoo Hollow Ryan Hollow Victor Hollow Back Creek Bear Run Buck Run Chaney Run Clay Run Dunbar Creek | Lake Erie LeBoeuf Creek Mountain Creek Mountain Creek Rubles Run Rubles Run Bartons Hollow Indian Creek Youghiogheny River Laurel Run Big Sandy Creek Mill Run Youghiogheny River | (Tannery Rd.) Rt. 5 downstream to mouth Headwaters downstream to mouth |
| Erie Erie Fayette Fayette Fayette Fayette Fayette Fayette Fayette Fayette Fayette Fayette Fayette Fayette Fayette | Godfrey Rn Trout Run Bartons Hollow Brownfield Hollow Dragoo Hollow Ryan Hollow Victor Hollow Back Creek Bear Run Buck Run Chaney Run Clay Run Dunbar Creek Elk Rock Run | Lake Erie LeBoeuf Creek Mountain Creek Mountain Creek Rubles Run Rubles Run Bartons Hollow Indian Creek Youghiogheny River Laurel Run Big Sandy Creek Mill Run Youghiogheny River Dunbar Creek | (Tannery Rd.) Rt. 5 downstream to mouth Headwaters downstream to mouth |
| Erie Erie Fayette Fayette Fayette Fayette Fayette Fayette Fayette Fayette Fayette Fayette Fayette Fayette Fayette Fayette | Godfrey Rn Trout Run Bartons Hollow Brownfield Hollow Dragoo Hollow Ryan Hollow Victor Hollow Back Creek Bear Run Buck Run Chaney Run Clay Run Dunbar Creek Elk Rock Run Ferguson Run | Lake Erie LeBoeuf Creek Mountain Creek Mountain Creek Rubles Run Rubles Run Bartons Hollow Indian Creek Youghiogheny River Laurel Run Big Sandy Creek Mill Run Youghiogheny River Dunbar Creek Gist Run | (Tannery Rd.) Rt. 5 downstream to mouth Headwaters downstream to mouth |
| Erie Erie Fayette Fayette Fayette Fayette Fayette Fayette Fayette Fayette Fayette Fayette Fayette Fayette Fayette Fayette Fayette Fayette | Godfrey Rn Trout Run Bartons Hollow Brownfield Hollow Dragoo Hollow Ryan Hollow Victor Hollow Back Creek Bear Run Buck Run Chaney Run Clay Run Dunbar Creek Elk Rock Run Ferguson Run Flat Rock Run | Lake Erie LeBoeuf Creek Mountain Creek Mountain Creek Rubles Run Rubles Run Bartons Hollow Indian Creek Youghiogheny River Laurel Run Big Sandy Creek Mill Run Youghiogheny River Dunbar Creek Gist Run Glade Run | (Tannery Rd.) Rt. 5 downstream to mouth Headwaters downstream to mouth |
| Erie Erie Fayette Fayette Fayette Fayette Fayette Fayette Fayette Fayette Fayette Fayette Fayette Fayette Fayette Fayette Fayette Fayette | Godfrey Rn Trout Run Bartons Hollow Brownfield Hollow Dragoo Hollow Ryan Hollow Victor Hollow Back Creek Bear Run Buck Run Chaney Run Clay Run Dunbar Creek Elk Rock Run Ferguson Run Flat Rock Run Fulton Run | Lake Erie LeBoeuf Creek Mountain Creek Mountain Creek Rubles Run Rubles Run Bartons Hollow Indian Creek Youghiogheny River Laurel Run Big Sandy Creek Mill Run Youghiogheny River Dunbar Creek Gist Run Glade Run | (Tannery Rd.) Rt. 5 downstream to mouth Headwaters downstream to mouth |
| Erie Erie Fayette Fayette Fayette Fayette Fayette Fayette Fayette Fayette Fayette Fayette Fayette Fayette Fayette Fayette Fayette Fayette Fayette | Godfrey Rn Trout Run Bartons Hollow Brownfield Hollow Dragoo Hollow Ryan Hollow Victor Hollow Back Creek Bear Run Buck Run Chaney Run Chaney Run Clay Run Dunbar Creek Elk Rock Run Ferguson Run Flat Rock Run Fulton Run Gist Run | Lake Erie LeBoeuf Creek Mountain Creek Mountain Creek Rubles Run Rubles Run Bartons Hollow Indian Creek Youghiogheny River Laurel Run Big Sandy Creek Mill Run Youghiogheny River Dunbar Creek Gist Run Glade Run Mill Run | (Tannery Rd.) Rt. 5 downstream to mouth Headwaters downstream to mouth |
| Erie Erie Fayette Fayette Fayette Fayette Fayette Fayette Fayette Fayette Fayette Fayette Fayette Fayette Fayette Fayette Fayette Fayette Fayette Fayette | Godfrey Rn Trout Run Bartons Hollow Brownfield Hollow Dragoo Hollow Ryan Hollow Victor Hollow Back Creek Bear Run Buck Run Chaney Run Chaney Run Chaney Run Clay Run Dunbar Creek Elk Rock Run Ferguson Run Flat Rock Run Fulton Run Gist Run Glade Run | Lake Erie LeBoeuf Creek Mountain Creek Mountain Creek Rubles Run Rubles Run Bartons Hollow Indian Creek Youghiogheny River Laurel Run Big Sandy Creek Mill Run Youghiogheny River Dunbar Creek Gist Run Mill Run | (Tannery Rd.) Rt. 5 downstream to mouth Headwaters downstream to mouth |

COUNTY Fayette Forest Forest

Forest

Forest

Forest

Forest

Forest

Forest

Forest

STREAM NAME Latta Run Laurel Run Laurel Run Limestone Run Middle Fork Laurel Run Laurel Run Mill Run Mill Run Neals Run Pike Run Poplar Run Quebec Run Rasler Run **Roaring Run** Rock Run **Rubles Run** Stony Run **Trout Run Tucker Run** Bald Hill Run Ball Run Bear Creek Bearpen Run Beaver Run **Berlin Fork** Blood Run Bluejay Creek **Bobbs Creek Bogus Run** Branch, The **Buckhorn Run Burdick Run Bush Creek** Camp Run Chauncey Run Cherry Run Dice Run Doe Run East Branch East Branch Spring Creek East Fork Fork Run East Fork Run East Hickory Creek Eldridge Run Fagundus Run Fleming Run Fork Run

TRIBUTARY TO Green Lick Run Gist Run Indian Creek **Dunbar** Creek Indian Creek Quebec Run **Back Creek Roaring Run** Indian Creek **Big Sandy Creek** Indian Creek Indian Creek Glade Run **Cheat River** Indian Creek **Back Creek Dunbar Creek Bluejay Creek** Fagundus Run **Tionesta Creek** Maple Creek East Hickory Creek Fork Run **Tionesta Creek Tionesta** Creek **Tionesta Creek** South Branch **Tionesta Creek** Salmon Creek West Hickory Cr. West Hickory Creek **Tionesta Creek** Beaver Run Hemlock Creek **Clarion River Reck Branch Guiton Run** Ross Run Spring Creek Fork Run Fork Run **Allegheny River Bogus Run** West Hickory Creek

SECTION LIMITS

Headwaters downstream to mouth Headwaters downstream to mouth

Headwater downstream to Coal Bed Hw Headwaters downstream to mouth Headwaters downstream to mouth

Headwaters downstream to mouth Headwaters downstream to mouth Headwaters downstream to mouth Headwaters downstream to mouth Headwaters downstream to mouth Headwaters downstream to mouth Headwaters downstream to mouth

West Hickory Creek

South Branch

Tionesta Creek

COUNTY Forest

Forest Forest

Forest

Forest

Forest

Forest

Forest

Forest

Forest

Forest

Forest

Forest

Forest

Forest

Forest

Funk Run Furnace Run German Run **Gilfoyle Run Guiton Run** Hastings Run Hunter Creek Hunter Run Iron Run Jakes Run Jamison Run Jones Run Jug Handle Run Lamentation Run Lick Run Little Coon Creek Little Hickory Run Little Hunter Creek Little Minister Run Little Otter Run Little Salmon Creek Little Tionesta Creek Logan Run Lower Sheriff Run Maple Creek McArthur Run McCaferdy Run Middle Fork **Minister Creek** North Branch Hemlock Creek Otter Creek Pigeon Run **Porcupine Run** Prather Run Queen Creek Rappe Run **Reck Branch** Red Spring Reno Run Rock Run Rock Run

Rock Spring Run

STREAM NAME

Fork Run

Fox Run

Fourmile Run

TRIBUTARY TO **Tionesta Creek** Salmon Creek Little Coon Creek West Hickory Creek Little Hickory Run West Hickory Creek Spring Creek Little Salmon Creek **Tionesta Creek** Spring Creek **Allegheny River** South Branch **Tionesta Creek Tionesta Creek Allegheny River** West Branch **Tionesta Creek Tionesta Creek Tionesta Creek** Beaver Run **Tionesta Creek Allegheny River** Hunter Creek **Tionesta Creek Otter Creek** Salmon Creek Allegheny River **Tionesta Creek Tionesta Creek Clarion River** West Hickory Creek Jamison Run Fork Run **Tionesta Creek** Hemlock Creek East Hickory Creek **Tubbs Run Tionesta Creek** East Hickory Creek East Hickory Creek Spring Creek Ross Run Little Tionesta Creek **Otter Creek** South Branch Tionesta Creek Spring Creek

SECTION LIMITS

Headwaters downstream to mouth Headwaters downstream to mouth

Headwaters downstream to mouth Headwaters downstream to mouth Headwaters downstream to mouth

Headwaters downstream to mouth Headwaters downstream to mouth Headwaters downstream to mouth Headwaters downstream to mouth Headwaters downstream to mouth Headwaters downstream to mouth Headwaters downstream to mouth Headwaters downstream to mouth Headwaters downstream to mouth Headwaters downstream to mouth Headwaters downstream to mouth Headwaters downstream to mouth Headwaters downstream to mouth Headwaters downstream to mouth Headwaters downstream to mouth Headwaters downstream to mouth Headwaters downstream to mouth Headwaters downstream to mouth

Headwaters downstream to mouth Headwaters downstream to mouth Headwaters downstream to mouth Headwaters downstream to mouth Headwaters downstream to mouth Headwaters downstream to mouth Headwaters downstream to mouth Headwaters downstream to mouth Headwaters downstream to mouth

Headwaters downstream to mouth Headwaters downstream to mouth

Bluejay Creek

| 6324 |
|------|
|------|

| COUNTY | STREAM NAME Ross Run | TRIBUTARY TO | SECTION LIMITS Headwaters downstream to mouth |
|------------------|-------------------------------|------------------------------------|--|
| Forest | Sandrock Run | Tionesta Creek Hemlock Creek | Headwaters downstream to mouth Headwaters downstream to mouth |
| Forest | Sibbald Run | | Headwaters downstream to mouth |
| Forest | Slobald Run | Allegheny River | Headwaters downstream to mouth Headwaters downstream to mouth |
| Forest Forest | | Bluejay Creek Tionesta Creek | Headwaters downstream to mouth |
| | Thad Shanty Run Toms Run | Beaver Run | Headwaters downstream to mouth |
| Forest | Toms Run | Clarion River | |
| Forest | Tubbs Run | | Headwaters downstream to mouth Headwaters downstream to mouth |
| Forest | | Allegheny River | |
| Forest | Tuttle Run | South Branch Tionesta Creek | Headwaters downstream to mouth |
| Forest | Upper Sheriff Run | Tionesta Creek | Headwaters downstream to mouth |
| Forest | Wagner Run | East Branch Spring Creek | Headwaters downstream to mouth |
| Forest | Walley Run | Coon Creek | Headwaters downstream to mouth |
| Forest | Warner Run | East Branch Spring Creek | Headwaters downstream to mouth |
| Forest | Watson Branch Spring Creek | Spring Creek | Headwaters downstream to mouth |
| Forest | Watsontown Run | Bluejay Creek | Headwaters downstream to mouth |
| Forest | West Branch Bluejay Creek | Bluejay Creek | Headwaters downstream to mouth |
| Forest | West Fork | Fork Run | Headwaters downstream to mouth |
| Forest | West Fork Run | Fork Run | Headwaters downstream to mouth |
| Forest | West Hickory Creek | Allegheny River | Headwaters downstream to mouth |
| Forest | White Run | Lamentation Run | Headwaters downstream to mouth |
| Forest | Wolf Run | Lick Run | Headwaters downstream to mouth |
| Franklin | Bear Valley Run | Conodoguinet Creek | Headwaters downstream to mouth |
| Franklin | Broad Run | West Branch Conococheague Creek | Headwaters downstream to Water Company Filtration Plant |
| Franklin | Buck Run | West Branch Conococheague Creek | Headwaters downstream to mouth |
| Franklin | Carbaugh Run | Rocky Mountain Creek | Headwaters downstream to mouth |
| Franklin | Conococheague Cr. | Potomac River | Headwaters downstream to SR0997 bridge at Greenwood |
| Franklin | East Branch Antietam Creek | Antietam Creek | Headwaters downstream to mouth |
| Franklin | Falling Spring Branch | Conococheague Creek | Headwaters downstream to mouth |
| Franklin | Muddy Run | Conococheague Creek | Headwaters downstream to mouth |
| Franklin | Red Run | East Branch Antietam Creek | Headwaters downstream to mouth |
| Franklin | Trout Run | Conodoguinet Creek | Headwaters downstream to Shippensburg Reservoir |
| Franklin | West Branch Antietam Creek | Antietam Creek | Headwaters downstream to SR0997 Bridge |
| Fulton | East Fork Roaring Run | Roaring Run | Headwaters downstream to mouth |
| Fulton | Laurel Fork | Sideling Hill Creek | Headwaters downstream to mouth |
| Fulton | Little Brush Creek | Brush Creek | Headwaters downstream to Roaring Run |
| Fulton | Oregon Creek | Sideling Hill Creek | Headwaters downstream to mouth |
| Fulton | Roaring Run | Little Brush Creek | Headwaters downstream to mouth |
| Fulton | West Fork Roaring Run | Roaring Run | Headwaters downstream to mouth |
| Huntingdon | Blacklog Creek | Aughwick Creek | Headwaters downstream to mouth |
| 5 | - | - | |

| | CTDEAM NAME | | |
|--------------------------|-------------------------------------|--|--|
| COUNTY Huntingdon | <i>STREAM NAME</i> Detweiler Run | TRIBUTARY TO | SECTION LIMITS Headwaters downstream to mouth |
| Huntingdon Huntingdon | East Branch | Standing Stone Creek Standing Stone Creek | Headwaters downstream to mouth |
| Tununguon | Standing Stone Creek | Standing Stone Creek | fieadwaters downstream to mouth |
| Huntingdon | Frankstown Branch Juniata River | Juniata River | Headwaters downstream to mouth |
| Huntingdon | Garner Run | Shaver Creek | Headwaters downstream to mouth |
| Huntingdon | Globe Run | Shaver Creek | Headwaters downstream to mouth |
| Huntingdon | Great Trough Creek | Raystown Branch Juniata River | Headwaters downstream to Trough Creek Reservoir # 1 |
| Huntingdon | Kennedy Run | Miller Run | Headwaters downstream to mouth |
| Huntingdon | Laurel Run | Standing Stone Creek | Headwaters downstream to Whipple Lake |
| Huntingdon | Little Juniata River | Juniata River | Conrail RR Yard downstream to Bellwood STP |
| Huntingdon | Miller Run | Shoup Run | Headwaters downstream to mouth |
| Huntingdon | Raystown Branch Juniata River | Juniata River | Headwaters downstream to Bedford County Line |
| Huntingdon | Shaver Creek | Juniata River | Headwaters downstream to SR1008 bridge |
| Huntingdon | Sideling Hill Creek | Aughwick Creek | Headwaters downstream to T-445 bridge |
| Huntingdon | Spruce Creek | Little Juniata River | Headwaters downstream to mouth |
| Huntingdon | Standing Stone Creek | Juniata River | Headwaters downstream to SR1023 bridge |
| Huntingdon | Tatman Run | Raystown Branch Juniata River | Headwaters downstream to mouth |
| Huntingdon | Warriors Mark Run | Spruce Creek | Headwaters downstream to mouth |
| Huntingdon | Warriors Mark Run (Left Branch) | Warriors Mark Run | Headwaters downstream to mouth |
| Huntingdon | Warriors Mark Run (Right Branch) | Warriors Mark Run | Headwaters downstream to mouth |
| Huntingdon | West Licking Creek | Juniata River | Headwaters downstream to mouth |
| Indiana | Brush Creek | Blacklick Creek | Headwaters downstream to mouth |
| Indiana | Findley Run | Conemaugh River | Headwaters downstream to mouth |
| Indiana | Gillhouser Run | Little Yellow Creek | Headwaters downstream to mouth |
| Indiana | Laurel Run | Yellow Creek | Headwaters downstream to mouth |
| Indiana | Little Brush Creek | Brush Creek | Headwaters downstream to mouth |
| Indiana | Pompey Run | North Branch Two Lick Creek | Headwaters downstream to mouth |
| Indiana | Rairigh Run | Little Mahoning Creek | Headwaters downstream to mouth |
| Indiana | Repine Run | Sides Run | Headwaters downstream to mouth |
| Indiana | Rock Run | South Branch Two Lick Creek | Headwaters downstream to mouth |
| Indiana | Salsgiver Run | North Branch Little Mahoning Creek | Headwaters downstream to mouth |
| Indiana | Sides Run | South Branch Two Lick Creek | Headwaters downstream to mouth |
| Indiana | South Branch Brush Creek | Brush Creek | Headwaters downstream to mouth |
| Indiana | South Branch Two Lick Creek | Two Lick Creek | Headwaters downstream to mouth |
| Indiana | Spruce Hollow Run | Brush Creek | Headwaters downstream to mouth |
| Indiana | Toms Run | Conemaugh River | Headwaters downstream to mouth |
| Indiana | Whitaker Run | South Branch Two Lick Creek | Headwaters downstream to mouth |
| Jefferson | Beer Run | Updike Run | Headwaters downstream to mouth |
| Jefferson | Big Run | Mahoning Creek | Headwaters downstream to mouth |

TRIBUTARY TO

6326

COUNTY STREAM NAME Jefferson Black Run Jefferson Burns Run Jefferson Callen Run Jefferson Camp Run Jefferson Clear Creek Jefferson Clear Run Jefferson Clemens Run Jefferson Clover Run Jefferson Craft Run Jefferson Davis Run Jefferson Dice Run Jefferson Dry Run Jefferson East Branch Jefferson East Branch Mahoning Creek Jefferson English Run Jefferson Fowler Run Jefferson Hetrick Run Jefferson Horm Run Jefferson Kahle Run Jefferson Laurel Run Jefferson Little Clear Creek Jefferson Little Mill Creek Jefferson Lost Run Jefferson Lucas Run Jefferson Mammy Hi Run Jefferson Martin Run Jefferson McEwen Run Jefferson Miller Run Jefferson North Fork Redbank Creek Pekin Run Jefferson Jefferson Phyllis Run Jefferson Rankin Run Jefferson Rattlesnake Creek Jefferson Rattlesnake Run Jefferson Raught Run Jefferson Seaton Run Jefferson Shippen Run Jefferson South Branch Jefferson Stony Run

Cathers Run Pekin Run **Clarion River** Sandy Lick Creek **Clarion River** North Fork **Redbank Creek** Clear Run East Branch Mahoning Creek North Fork **Redbank Creek** Mammy Hi Run Clear Run **Clear Creek** Walburn Run Mahoning Creek Trap Run Seaton Run Mammy Hi Run Mill Creek Cathers Run East Branch Mahoning Creek **Clear Creek** Mill Creek **Clover Run** North Fork **Redbank** Creek North Fork **Redbank Creek** Mill Creek Rattlesnake Run Tarkiln Run **Redbank Creek** North Fork **Redbank Creek Clear Creek** Mill Creek Little Toby Creek **Rattlesnake Creek** Clarion River Cathers Run North Fork **Redbank Creek** North Fork North Fork Redbank Cr. Redbank Creek Maxwell Run

SECTION LIMITS

Headwaters downstream to mouth Headwaters downstream to mouth

Headwaters downstream to mouth Headwaters downstream to mouth

Headwaters downstream to mouth

Headwaters downstream to mouth Headwaters downstream to mouth Headwaters downstream to mouth Headwaters to Conf Beech Run

Headwaters downstream to mouth Headwaters downstream to mouth Headwaters downstream to mouth Headwaters downstream to mouth Headwaters downstream to mouth

Headwaters downstream to mouth Headwaters downstream to mouth Headwaters downstream to mouth Headwaters downstream to mouth

Headwaters downstream to mouth

Headwaters downstream to mouth Headwaters downstream to mouth Headwaters downstream to mouth Headwaters downstream to Conf Hetrick Rn

Headwaters downstream to mouth

Headwaters downstream to mouth Headwaters downstream to mouth Headwaters downstream to mouth Headwaters downstream to mouth Headwaters downstream to mouth Headwaters downstream to mouth

Headwaters downstream to mouth

Headwaters downstream to mouth

COUNTY STREAM NAME TRIBUTARY TO SECTION LIMITS Jefferson Tarkiln Run North Fork Headwaters downstream to mouth **Redbank Creek Clear Creek** Jefferson Headwaters downstream to mouth Trap Run Jefferson **Truby Run Clear Creek** Headwaters downstream to mouth Jefferson Unnamed Trib Wolf Run Headwaters downstream to mouth Jefferson Unnamed trib to Irish Unnamed Trib (Irish Headwaters downstream to mouth Rn Rn) Jefferson Mill Creek Headwaters downstream to mouth Updike Run Jefferson Vineyard Run Little Toby Creek Headwaters downstream to mouth Jefferson Walburn Run Little Toby Creek Headwaters downstream to mouth West Branch Jefferson Walburn Run Headwaters downstream to mouth Walburn Run Work Run Jefferson Clear Run Headwaters downstream to mouth Juniata **Big Run** Lost Creek Headwaters downstream to mouth Headwaters downstream to mouth Juniata Delaware Creek Juniata River Juniata Dougherty Run Willow Run Headwaters downstream to mouth Juniata **Tuscarora** Creek Headwaters downstream to Tuscarora State Forest East Licking Creek Boundary Juniata Horning Run Juniata River Headwaters downstream to mouth Juniata Horse Valley Run **Tuscarora** Creek Headwaters downstream to mouth Juniata Laurel Run Lost Creek Headwaters downstream to mouth Juniata Laurel Run **Tuscarora** Creek Headwaters downstream to mouth Juniata Lost Creek Juniata River Headwaters downstream to SR0035 bridge Juniata Spigelmyer Run Horning Run Headwaters downstream to mouth Juniata Willow Run **Tuscarora** Creek Headwaters downstream to mouth Willow Run UNT Juniata Willow Run Headwaters downstream to mouth Juniata Woodward Run Headwaters downstream to mouth **Dougherty Run** Lackawanna Ash Creek Lehigh River Headwaters downstream to mouth Lackawanna Headwaters downstream to mouth Bear Brook **Roaring Brook** Lackawanna Buckey Run Lehigh River Headwaters downstream to mouth Lackawanna Butler Run **Choke Creek** Headwaters downstream to mouth Lackawanna Choke Creek Lehigh River Headwaters downstream to mouth Lackawanna East Branch **Roaring Brook** Headwaters downstream to mouth **Roaring Brook** Lackawanna **Emerson Run** Lake Run Headwaters downstream to mouth Lackawanna Fall Brook Lackawanna River Headwaters downstream to Fall Bk Rs. Lackawanna Fenner Mill Run Ash Creek Headwaters downstream to mouth Lackawanna Gardner Creek Susquehanna River Headwaters downstream to mouth Lackawanna Grassy Island Creek Lackawanna River Headwaters downstream to mouth Lackawanna Green Run Spring Brook Headwaters downstream to mouth Lackawanna Kellum Creek **Roaring Brook** Headwaters downstream to mouth Headwaters downstream to mouth Lackawanna South Branch Kennedy Creek **Tunkhannock Creek** Lackawanna Lake Run **Roaring Brook** Headwaters downstream to mouth Lackawanna Langan Creek **Roaring Brook** Headwaters downstream to mouth Lackawanna Laurel Run Lackawanna River Headwaters downstream to mouth Summit Lk Ck downstream to mouth Lackawanna Lackawanna River Leggetts Creek Lackawanna Lucky Run **Keyser Creek** Headwaters downstream to mouth Lackawanna Mash Creek Ash Creek Headwaters downstream to mouth

PENNSYLVANIA BULLETIN, VOL. 33, NO. 51, DECEMBER 20, 2003

Headwaters downstream to mouth

Tamarack Creek

Lackawanna

Meadow Brook

6328

COUNTY

Lackawanna Lackawanna Lackawanna Lackawanna Lackawanna Lackawanna

Lackawanna Lackawanna Lackawanna Lackawanna Lackawanna Lackawanna Lackawanna Lackawanna Lackawanna Lackawanna Lackawanna Lancaster Lancaster Lancaster Lancaster Lancaster Lancaster

Lancaster Lancaster Lancaster Lancaster

Lancaster Lancaster Lancaster

Lancaster Lancaster Lancaster Lancaster Lancaster

Lancaster Lancaster

Lancaster Lancaster Lancaster Lawrence Lawrence Lawrence

STREAM NAME Panther Creek **Plank Bridge Creek** Pond Creek Racket Brook **Rattlesnake** Creek **Roaring Brook**

Rock Bottom Creek Rucks Run **Rush Brook** Sand Spring Creek Silver Creek Six Springs Creek Spring Brook Spruce Run Stafford Meadow Brook Tamarack Creek Wilson Creek Rock Run Chickies Creek Climbers Run Conowingo Creek **Donegal Creek** East Branch Octoraro Creek Eshleman Run **Fishing Creek** Furnace Run Hammer Creek

Indian Spring Run Kettle Run Knott Run

Segloch Run Shearers Creek **Trout Run Tucquan Creek** Unt Conowingo Ck (HW - NW Br.) Unt Indian Spring Rn Unt Pequea Ck (Martic Forge) Unt Shearers Ck Unt Trout Rn Walnut Run Connoquenessing Creek Beaver River Hell Run Skunk Run

TRIBUTARY TO

Spring Brook Spring Brook Lehigh River Lackawanna River Spring Brook Lackawanna River

Roaring Brook Lehigh River Lackawanna River Lehigh River Lehigh River Rattlesnake Creek Lackawanna River Lehigh River Lackawanna River Lehigh River Lackawanna River Muddy Creek Susquehanna River Pequea Creek Susquehanna River **Chickies Creek Octoraro** Creek

Pequea Creek Susquehanna River Middle Creek **Cocalico Creek**

Pequea Creek Hammer Creek East Branch **Octoraro** Creek Furnace Run **Chickies Creek Climbers Run** Susquehanna River **Conowingo Creek**

Indian Spring Rn Pequea Creek

Shearers Creek Trout Run Hammer Creek **Slippery Rock Creek** Slippery Rock Creek

SECTION LIMITS

Headwaters downstream to mouth Headwaters downstream to mouth Kasulaitis Lk to Lehigh River Brownell Rs downstream to mouth Headwaters downstream to mouth Headwaters downstream to Myrtel Street, Scranton Headwaters downstream to mouth Headwaters downstream to mouth Rush Bk Rs downstream to mouth Headwaters downstream to mouth Lake Champagne to Lehigh R Headwaters downstream to mouth Headwaters downstream to mouth Headwaters downstream to mouth Headwaters downstream to #5 dam Headwaters downstream to mouth Headwaters downstream to mouth Headwaters to Pa. Turnpike Headwaters to SR 4032 Trout Rn downstream to mouth Headwaters downstream to T468 Swift Rd. Headwaters downstream to mouth Knott Rn downstream to Steelville bridge SR3054

Headwaters to SR 741 Headwaters downstream to mouth T476 Fox Rd downstream to Segloch Rn. UNT @ Buffalo Springs downstream to Speedwell Forge Lk. Headwaters to SR 10 Headwaters downstream to mouth Headwaters downstream to mouth

Headwaters downstream to mouth Headwaters downstream to mouth Headwaters downstream to mouth Headwaters downstream to mouth Headwaters downstream to mouth

Headwaters downstream to mouth Headwaters downstream to mouth

Headwaters downstream to mouth HW to Trout Rn. Headwaters downstream to mouth Lk Oneida downstream to Rt. 356 Bridge T395 Bridge downstream to mouth Headwaters downstream to mouth

COUNTY STREAM NAME TRIBUTARY TO SECTION LIMITS Lebanon East Branch **Rausch Creek** Headwaters downstream to mouth Rausch Creek Lebanon Indiantown Run Swatara Creek Headwaters downstream to Marquette Lake Lebanon Mill Creek. E. Br. Mill Creek Headwaters downstream to mouth Lebanon **Trout Run** Swatara Creek Headwaters downstream to mouth Lebanon **Trout Run Unt Trout Run** Headwaters downstream to mouth Lebanon Unt Hammer Ck Hammer Creek Headwaters downstream to mouth (T327 Mill Rd, Leb) Lehigh Breinig Run Schaefer Run Headwaters downstream to mouth Headwaters downstream to mouth Lehigh Cedar Creek Little Lehigh Creek Lehigh Haasen Creek Jordan Creek Headwaters downstream to Fogelsville Pd Lehigh Indian Creek Hosensack Creek Headwaters downstream to mouth Lehigh Iron Run Spring Creek Headwaters downstream to mouth Lehigh Leibert Creek Little Lehigh Creek Headwaters downstream to mouth Little Cedar Creek Headwaters downstream to mouth Lehigh Cedar Creek Little Lehigh Creek Lehigh River Headwaters downstream to mouth Lehigh Mill Creek Headwaters downstream to mouth Lehigh Jordan Creek Schaefer Run Spring Creek Headwaters downstream to mouth Lehigh Lehigh South Branch Saucon Creek Headwaters downstream to mouth Saucon Creek Lehigh Spring Creek Little Lehigh Creek Headwaters downstream to mouth Headwaters downstream to mouth Lehigh Swabia Creek Little Lehigh Creek Headwaters downstream to mouth Lehigh Trout Creek Lehigh River Lehigh Trout Creek Little Lehigh Creek Headwaters downstream to mouth Lehigh Unnamed Tributary Saucon Creek Headwaters downstream to mouth Saucon Ck (RM 14.63) Unt (NW of Hosensack) Headwaters downstream to mouth Lehigh Hosensack Creek Unt Ontelaunee Ck **Ontelaunee Creek** Headwaters downstream to mouth Lehigh (Slate Rn) Laurel Run Headwaters downstream to mouth **Deep Hollow** Luzerne Luzerne Long Hollow **Oley Creek** Headwaters downstream to mouth Headwaters downstream to mouth Luzerne Marshall Hollow Huntington Creek Arnold Creek Headwaters downstream to mouth Luzerne Huntington Creek Headwaters downstream to mouth Luzerne Ashs West Branch **Pine Creek** Luzerne Bean Run **Bowman Creek** Headwaters downstream to mouth Luzerne **Bear Hollow Creek** Harveys Creek Headwaters downstream to mouth Bell Creek Ashs West Branch Headwaters downstream to mouth Luzerne Luzerne Beth Run **Bowman Creek** Headwaters downstream to mouth Luzerne Big Wapwallopen Creek Wapwallopen Creek Headwaters downstream to mouth Luzerne Boston Run **Kitchen Creek** Headwaters downstream to mouth Bow Creek Luzerne Big Wapwallopen Creek Headwaters downstream to mouth Luzerne Butternut Run **Bowman Creek** Headwaters downstream to mouth Luzerne Cherry Run South Branch Headwaters downstream to mouth **Bowman Creek** Luzerne Little Nescopeck Creek Headwaters downstream to mouth Conety Run Luzerne Creasy Creek **Nescopeck Creek** Headwaters downstream to mouth Luzerne Crooked Creek Headwaters downstream to mouth Kitchen Creek Luzerne **Dreck Creek** Hazle Creek Headwaters downstream to mouth Luzerne East Fork Harveys Creek Headwaters downstream to mouth Harveys Creek

| COUNTY | STREAM NAME | TRIBUTARY TO | SECTION LIMITS |
|---------|------------------------------|-----------------------------|--|
| Luzerne | Fades Creek | Pikes Creek | Headwaters downstream to mouth |
| Luzerne | Harveys Creek | Susquehanna River | T-497 downstream to mouth |
| Luzerne | Hunlock Creek | Susquehanna River | T-534 downstream to mouth |
| Luzerne | Kendall Creek | Lehigh River | Headwaters downstream to mouth |
| Luzerne | Kingsbury Brook | Huntington Creek | Headwaters downstream to mouth |
| Luzerne | Kitchen Creek | Huntington Creek | Headwaters downstream to mouth |
| Luzerne | Lackawanna River | Susquehanna River | Headwaters downstream to Luze-Lack County line |
| Luzerne | Laurel Run | Mill Creek | Headwaters downstream to Colebrook Dam |
| Luzerne | Laurel Run | Huntington Creek | Headwaters downstream to mouth |
| Luzerne | Lick Branch | Huntington Creek | Headwaters downstream to mouth |
| Luzerne | Lidy Creek | Mill Creek | Headwaters downstream to mouth |
| Luzerne | Little Nescopeck Creek | Nescopeck Creek | Headwaters downstream to mouth |
| Luzerne | Little Shades Creek | Shades Creek | Headwaters downstream to mouth |
| Luzerne | Little Shickshinny Creek | Shickshinny Creek | T-429 downstream to mouth |
| Luzerne | Little Wapwallopen Creek | Susquehanna River | T-392 downstream to mouth |
| Luzerne | Long Run | Nescopeck Creek | Headwaters downstream to mouth |
| Luzerne | Maple Run | Kitchen Creek | Headwaters downstream to mouth |
| Luzerne | Marsh Creek | Rogers Creek | Headwaters downstream to mouth |
| Luzerne | Mill Creek | Susquehanna River | Mill Ck Reservoir downstream to Gardner Creek |
| Luzerne | Mitchler Run | Huntington Creek | Headwaters downstream to mouth |
| Luzerne | North Branch Bowman Creek | Bowman Creek | Headwaters downstream to mouth |
| Luzerne | Oley Creek | Nescopeck Creek | Headwaters downstream to I-80 mile marker 265 |
| Luzerne | Paint Spring Run | Harveys Creek | Headwaters downstream to mouth |
| Luzerne | Phillips Creek | Huntington Creek | Headwaters downstream to mouth |
| Luzerne | Pikes Creek | Harveys Creek | Headwaters downstream to Pikes Creek Reservoir |
| Luzerne | Pine Creek | Solomon Creek | Headwaters downstream to mouth |
| Luzerne | Pond Creek | Little Wapwallopen Creek | Headwaters downstream to mouth |
| Luzerne | Roaring Brook | Hunlock Creek | Headwaters downstream to mouth |
| Luzerne | Rogers Creek | Huntington Creek | Headwaters downstream to mouth |
| Luzerne | Salem Creek | Susquehanna River | Headwaters downstream to mouth |
| Luzerne | Shades Creek | Bear Creek | Headwaters downstream to mouth |
| Luzerne | Shickshinny Creek | Susquehanna River | Headwaters downstream to mouth |
| Luzerne | Shingle Run | Huntington Creek | Headwaters downstream to mouth |
| Luzerne | Solomon Creek | Susquehanna River | Headwaters downstream to Division Street |
| Luzerne | South Branch Bowman Creek | Bowman Creek | Headwaters downstream to mouth |
| Luzerne | Stony Creek | Cranberry Creek | Headwaters downstream to mouth |
| Luzerne | Three Spring Brook | Gardner Creek | Headwaters downstream to mouth |
| Luzerne | Toby Creek | Susquehanna River | Headwaters downstream to mouth |
| Luzerne | Trout Creek | Spring Brook | Headwaters downstream to mouth |
| Luzerne | UNT (Lewis Rn) (RM 1.50) | Roaring Brook | Headwaters downstream to mouth |
| Luzerne | UNT (RM 4.62) | Oley Creek | Headwaters downstream to mouth |
| Luzerne | UNT 11 (RM 26.61) | Nescopeck Creek | Headwaters downstream to mouth |
| Luzerne | UNT 12 (RM 27.18) | Nescopeck Creek | Headwaters downstream to mouth |
| Luzerne | UNT 13 (RM 28.51) | Nescopeck Creek | Headwaters downstream to mouth |

| COUNTY | STREAM NAME | TRIBUTARY TO | SECTION LIMITS |
|----------|------------------------------|-----------------------------|---------------------------------|
| Luzerne | UNT 15 (RM 0.37) | UNT 18 (RM 30.22) | Headwaters downstream to mouth |
| Luzerne | UNT 17 (RM 0.37) | UNT 18 (RM 30.22) | Headwaters downstream to mouth |
| Luzerne | UNT 18 (RM 30.22) | Nescopeck Creek | Headwaters downstream to mouth |
| Luzerne | UNT 19 RM 33.72) | Nescopeck Creek | Headwaters downstream to mouth |
| Luzerne | UNT 3 (RM 7.27) | Nescopeck Creek | Headwaters downstream to mouth |
| Luzerne | UNT 4 (RM 13.98) | Nescopeck Creek | Headwaters downstream to mouth |
| Luzerne | UNT 5 (RM 14.93) | Nescopeck Creek | Headwaters downstream to mouth |
| Luzerne | UNT 7 (RM 18.86) | Nescopeck Creek | Headwaters downstream to mouth |
| Luzerne | Wapwallopen Creek | Susquehanna River | Headwaters downstream to SR3013 |
| Luzerne | Warden Creek | Mill Creek | Headwaters downstream to mouth |
| Luzerne | Wasp Branch | Pine Creek | Headwaters downstream to mouth |
| Luzerne | Watering Run | Big Wapwallopen Creek | Headwaters downstream to mouth |
| Luzerne | West Branch Hunlock Creek | Hunlock Creek | Headwaters downstream to mouth |
| Luzerne | Wolf Run | Bowman Creek | Headwaters downstream to mouth |
| Luzerne | Wright Creek | Lehigh River | Penn Lk to Lehigh R |
| Lycoming | Appletree Hollow | Elk Run | Headwaters downstream to mouth |
| Lycoming | Bar Bottom Hollow | Loyalsock Creek | Headwaters downstream to mouth |
| Lycoming | Bartoff Hollow | Grays Run | Headwaters downstream to mouth |
| Lycoming | Basswood Hollow | Mill Run | Headwaters downstream to mouth |
| Lycoming | Bear Hollow | Blockhouse Creek | Headwaters downstream to mouth |
| Lycoming | Bear Hollow | Lawshe Run | Headwaters downstream to mouth |
| Lycoming | Bear Pen Hollow | Mosquito Creek | Headwaters downstream to mouth |
| Lycoming | Beartrap Hollow | Pleasant Stream | Headwaters downstream to mouth |
| Lycoming | Big Dam Hollow | Slate Run | Headwaters downstream to mouth |
| Lycoming | Breeing Hollow | Trout Run | Headwaters downstream to mouth |
| Lycoming | Broughton Hollow | English Run | Headwaters downstream to mouth |
| Lycoming | Brown Hollow | Dry Run | Headwaters downstream to mouth |
| Lycoming | Campbell Hollow | Big Run | Headwaters downstream to mouth |
| Lycoming | Cannon Hole Hollow | Trout Run | Headwaters downstream to mouth |
| Lycoming | Cold Spring Hollow | Second Fork Larrys Creek | Headwaters downstream to mouth |
| Lycoming | Cramer Hollow | Larrys Creek | Headwaters downstream to mouth |
| Lycoming | De France Hollow | Second Fork Larrys Creek | Headwaters downstream to mouth |
| Lycoming | Deep Hollow | Trout Run | Headwaters downstream to mouth |
| Lycoming | Eighth Bottom Hollow | Pleasant Stream | Headwaters downstream to mouth |
| Lycoming | Fifth Bottom Hollow | Pleasant Stream | Headwaters downstream to mouth |
| Lycoming | Fourmile Hollow | Trout Run | Headwaters downstream to mouth |
| Lycoming | Gibson Hollow | Mill Run | Headwaters downstream to mouth |
| Lycoming | Gorman Draft | Lower Pine Bottom Run | Headwaters downstream to mouth |
| Lycoming | Holly Hollow | Grays Run | Headwaters downstream to mouth |
| Lycoming | Hoyt Hollow | Trout Run | Headwaters downstream to mouth |
| Lycoming | Jacks Hollow | Mosquito Creek | Headwaters downstream to mouth |
| Lycoming | Jacobs Hollow | First Fork Larrys Creek | Headwaters downstream to mouth |
| Lycoming | Jacoby Hollow | Wallis Run | Headwaters downstream to mouth |
| Lycoming | Jug Hollow | Big Dam Hollow | Headwaters downstream to mouth |
| Lycoming | Kline Hollow | Second Fork Larrys Creek | Headwaters downstream to mouth |
| | | | |

| COLINITY | CTDEAM NAME | | |
|----------|--------------------------------|----------------------------------|--|
| COUNTY | STREAM NAME La Porte Hollow | TRIBUTARY TO | SECTION LIMITS Headwaters downstream to mouth |
| Lycoming | | English Run Otter Run | Headwaters downstream to mouth |
| Lycoming | Layton Draft | Second Fork | Headwaters downstream to mouth |
| Lycoming | Little Sandy Hollow | Larrys Creek | Headwaters downstream to mouth |
| Lycoming | Match Pine Hollow | Larrys Creek | Headwaters downstream to mouth |
| Lycoming | Mill Hollow | Pleasant Stream | Headwaters downstream to mouth |
| Lycoming | Monks Hollow | Elk Run | Headwaters downstream to mouth |
| Lycoming | No 2 Hollow | Big Run | Headwaters downstream to mouth |
| Lycoming | Number Three Hollow | Trout Run | Headwaters downstream to mouth |
| Lycoming | O'Brian Hollow | Mill Run | Headwaters downstream to mouth |
| Lycoming | Parker Hollow | Little Pine Creek | Headwaters downstream to mouth |
| Lycoming | Peachtree Hollow | Sebring Branch | Headwaters downstream to mouth |
| Lycoming | Pheasant Hollow | Grays Run | Headwaters downstream to mouth |
| Lycoming | Pigeon Hollow | Trout Run | Headwaters downstream to mouth |
| Lycoming | Pine Hollow | Lower Pine Bottom Run | Headwaters downstream to mouth |
| Lycoming | Pond Hollow | Larrys Creek | Headwaters downstream to mouth |
| Lycoming | Pot Lick Hollow | Larrys Creek | Headwaters downstream to mouth |
| Lycoming | Putt Hollow | Slate Run | Headwaters downstream to mouth |
| Lycoming | Schoolhouse Hollow | Little Pine Creek | Headwaters downstream to mouth |
| Lycoming | Seventh Bottom Hollow | Pleasant Stream | Headwaters downstream to mouth |
| Lycoming | Shadrach Draft | Lick Run | Headwaters downstream to mouth |
| Lycoming | Sixth Bottom Hollow | Pleasant Stream | Headwaters downstream to mouth |
| Lycoming | Skunk Hollow | Trout Run | Headwaters downstream to mouth |
| Lycoming | Slaughter Hollow | Slacks Run | Headwaters downstream to mouth |
| Lycoming | Spook Hollow | Larrys Creek | Headwaters downstream to mouth |
| Lycoming | Stradley Hollow | Left Fork Mill Run | Headwaters downstream to mouth |
| Lycoming | Sugarcamp Hollow | Grays Run | Headwaters downstream to mouth |
| Lycoming | Sunny Hollow | Dam Run | Headwaters downstream to mouth |
| Lycoming | Thompson Hollow | Second Fork Larrys Creek | Headwaters downstream to mouth |
| Lycoming | Thurston Draft | Bear Run | Headwaters downstream to mouth |
| Lycoming | Watt Hollow | Mill Run | Headwaters downstream to mouth |
| Lycoming | Watt Hollow | Larrys Creek | Headwaters downstream to mouth |
| Lycoming | Wheatfield Hollow | Trout Run | Headwaters downstream to mouth |
| Lycoming | Yoder Hollow | Grays Run | Headwaters downstream to mouth |
| Lycoming | Abbott Run | Lycoming Creek | Headwaters downstream to mouth |
| Lycoming | Antes Creek | West Branch Susquehanna River | Headwaters downstream to mouth |
| Lycoming | Aughanbaugh Run | West Branch Susquehanna River | Headwaters downstream to mouth |
| Lycoming | Bark Cabin Run | Otter Run | Headwaters downstream to mouth |
| Lycoming | Bear Creek | Loyalsock Creek | Headwaters downstream to mouth |
| Lycoming | Bear Run | Little Pine Creek | Headwaters downstream to mouth |
| Lycoming | Bear Run | Pleasant Stream | Headwaters downstream to mouth |
| Lycoming | Bender Run | West Branch Susquehanna River | Headwaters downstream to mouth |
| Lycoming | Bennys Run | Bark Cabin Run | Headwaters downstream to mouth |
| Lycoming | Big Run | West Branch Susquehanna River | Headwaters downstream to mouth |
| Lycoming | Big Run | Muncy Creek | Headwaters downstream to mouth |

COUNTY STREAM NAME TRIBUTARY TO SECTION LIMITS Lycoming Black Hole Creek West Branch Headwaters to US15 Bridge. Susquehanna River Blacks Creek **Blockhouse Creek** Lycoming Headwaters downstream to mouth Blockhouse Creek Headwaters downstream to mouth Lycoming Little Pine Creek Lycoming Bluestone Run **Pine Creek** Headwaters downstream to mouth Lycoming Bonnell Run Pine Creek Headwaters downstream to mouth Bonnell Run Little Pine Creek Headwaters downstream to mouth Lycoming Lycoming Bonnell Run Pine Creek Headwaters downstream to mouth Lycoming Boone Run Little Pine Creek Headwaters downstream to mouth Headwaters downstream to mouth Lycoming Bovier Run Pleasant Stream Brian Branch Noon Branch Headwaters downstream to mouth Lycoming Headwaters downstream to mouth Lycoming Brown Fork **Trout Run** Pine Creek Headwaters downstream to mouth Lycoming Browns Run Lycoming Buck Run Rock Run Headwaters downstream to mouth Lycoming Buckhorn Run **First Fork Larrys Creek** Headwaters downstream to mouth Bull Run Headwaters downstream to mouth Lycoming Mill Run Lycoming Bull Run **Pine Creek** Headwaters downstream to mouth Lycoming Burnt Shanty Run **Trout Run** Headwaters downstream to mouth Lycoming Bush Run Little Pine Creek Headwaters downstream to mouth Butternut Run Pleasant Stream Headwaters downstream to mouth Lycoming Calebs Run Mill Creek Headwaters downstream to mouth Lycoming Callahan Run **Pine Creek** Headwaters downstream to mouth Lycoming Carson Run **English Run** Headwaters downstream to mouth Lycoming Lycoming Carsons Run Little Pine Creek Headwaters downstream to mouth Cedar Run Lycoming **Pine Creek** Headwaters downstream to mouth Lycoming Dam Run Little Pine Creek Headwaters downstream to mouth Manor Fork Lycoming Daugherty Branch Headwaters downstream to mouth Daugherty Run Lycoming Creek Headwaters downstream to mouth Lycoming Doe Run Lycoming **Rock Run** Headwaters downstream to mouth First Fork Larrys Creek Lycoming Dog Run Headwaters downstream to mouth Dry Run Grays Run Headwaters downstream to mouth Lycoming Headwaters downstream to mouth Lycoming East Branch Murray Run Murray Run East Branch Wallis Run Headwaters downstream to mouth Lycoming Wallis Run Lycoming Elk Run **Pine Creek** Headwaters downstream to mouth Lycoming Engle Run King Run Headwaters downstream to mouth **Browns Run** Headwaters downstream to mouth Lycoming English Run Lycoming English Run Little Pine Creek Headwaters downstream to mouth **Trout Run** Headwaters downstream to mouth Lycoming First Big Fork Lycoming First Branch Ott Fork Ott Fork Headwaters downstream to mouth Headwaters downstream to mouth Lycoming First Fork Larrys Creek Larrys Creek Lycoming Flicks Run **Blockhouse Creek** Headwaters downstream to mouth Fourmile Run Texas Creek Headwaters downstream to mouth Lycoming Second Fork Lycoming Funston Run Headwaters downstream to mouth Larrys Creek Lycoming Furnace Run **Pine Creek** Headwaters downstream to mouth Lycoming Gamble Fork Gamble Run Headwaters downstream to mouth

| 000- |
|------|
|------|

TRIBUTARY TO COUNTY STREAM NAME SECTION LIMITS Lycoming Gamble Run **Pine Creek** Headwaters downstream to mouth Lycoming Grays Run Lycoming Creek Headwaters downstream to mouth Lycoming Hackett Fork Otter Run Headwaters downstream to mouth Lycoming Hagerman Run Lycoming Creek Headwaters downstream to mouth Lycoming Hagermans Run West Branch Headwaters downstream to mouth Susquehanna River Lycoming Harbor Run Second Fork Headwaters downstream to mouth Larrys Creek Lycoming Hawk Run Rock Run Headwaters downstream to mouth Bear Creek Lycoming Hessler Branch Headwaters downstream to mouth Lycoming **Hickory Swale** First Fork Headwaters downstream to mouth Larrys Creek Hilborn Run **Pine Creek** Headwaters downstream to mouth Lycoming Lycoming Hoagland Run Lycoming Creek Headwaters downstream to mouth North Pleasant Stream Headwaters downstream to mouth Lycoming Hoghouse Run Lycoming Hound Run Rock Run Headwaters downstream to mouth Lycoming Hughes Run **Texas Creek** Headwaters downstream to mouth Jack Cammals Headwaters downstream to mouth Lycoming **Buckeye Run** Camp Run **Pine Creek** Headwaters downstream to mouth Lycoming Jacobs Run Lycoming Joe Gray Run Wallis Run Headwaters downstream to mouth Lycoming Joes Run Second Fork Headwaters downstream to mouth Larrys Creek Lake Run Lick Run Headwaters downstream to mouth Lycoming Larrys Creek West Branch Wendell Run to the Mouth. Lycoming Susquehanna River Headwaters downstream to mouth Lycoming Laurel Run Muncy Creek Second Fork Lycoming Lawshe Run Headwaters downstream to mouth Larrys Creek Lycoming Left Fork Funston Run **Funston Run** Headwaters downstream to mouth Left Fork Mill Run Mill Run Headwaters downstream to mouth Lycoming Lycoming Left Fork Miller Run Miller Run Headwaters downstream to mouth Left Fork Otter Run Otter Run Headwaters downstream to mouth Lycoming Lick Run Little Pine Creek Headwaters downstream to mouth Lycoming Lycoming Little Bear Creek Loyalsock Creek Headwaters downstream to mouth Lycoming Little Daugherty Run **Daugherty Branch** Headwaters downstream to mouth Lycoming Little Dog Run Headwaters downstream to mouth Dog Run Lycoming Little Gap Run Stony Gap Run Headwaters downstream to mouth Little Harbor Run Little Sandy Hollow Headwaters downstream to mouth Lycoming Lycoming Little Indian Run Little Muncy Creek Headwaters downstream to mouth Lycoming Little Morris Run Morris Run Headwaters downstream to mouth Headwaters to Big Run at Lairdsville. Lycoming Little Muncy Creek Muncy Creek Little Pine Creek Lycoming **Pine Creek** Headwaters downstream to mouth Headwaters downstream to mouth Lycoming Little Sandy Run **Big Sandy Run** Lycoming Little Slate Run **Pine Creek** Headwaters downstream to mouth **Pine Creek** Lycoming Lloyd Run Headwaters downstream to mouth Lycoming Long Run Larrys Creek Headwaters downstream to mouth Long Run Pleasant Stream Headwaters downstream to mouth Lycoming Gravs Run Lycoming Long Run Headwaters downstream to mouth Lycoming Love Run Little Pine Creek Headwaters downstream to mouth

| COUNTY | STREAM NAME | TRIBUTARY TO | SECTION LIMITS |
|----------|--------------------------|----------------------------------|--|
| Lycoming | Lower Pine Bottom Run | Pine Creek | Headwaters downstream to mouth |
| Lycoming | Lycoming Creek | West Branch Susquehanna River | Headwaters to Bridge on Old SR0015 near Haleeka |
| Lycoming | Manor Fork | Slate Run | Headwaters downstream to mouth |
| Lycoming | Marsh Run | First Fork Larrys Creek | Headwaters downstream to mouth |
| Lycoming | Mash Run | Larrys Creek | Headwaters downstream to mouth |
| Lycoming | McClure Run | Pine Creek | Headwaters downstream to mouth |
| Lycoming | McMurrin Run | Antes Creek | Headwaters downstream to mouth |
| Lycoming | Mill Creek | Loyalsock Creek | Headwaters downstream to Sugarcamp Run. |
| Lycoming | Mill Run | Pine Creek | Headwaters downstream to mouth |
| Lycoming | Miller Run | Pine Creek | Headwaters downstream to mouth |
| Lycoming | Miners Run | Rock Run | Headwaters downstream to mouth |
| Lycoming | Morgan Valley Run | Antes Creek | Headwaters downstream to mouth |
| Lycoming | Morris Run | Slate Run | Headwaters downstream to mouth |
| Lycoming | Mosquito Creek | West Branch Susquehanna River | Headwaters downstream to mouth |
| Lycoming | Mullen Run | Callahan Run | Headwaters downstream to mouth |
| Lycoming | Muncy Creek | West Branch Susquehanna River | Headwaters to Trout Run. |
| Lycoming | Naval Run | Pine Creek | Headwaters downstream to mouth |
| Lycoming | Naval Run | Little Pine Creek | Headwaters downstream to mouth |
| Lycoming | Nepley Fork | Gamble Run | Headwaters downstream to mouth |
| Lycoming | Noon Branch | Wolf Run | Headwaters downstream to mouth |
| Lycoming | North Branch Rock Run | Rock Run | Headwaters downstream to mouth |
| Lycoming | North Fork Tombs Run | Tombs Run | Headwaters downstream to mouth |
| Lycoming | North Pleasant Stream | Pleasant Stream | Headwaters downstream to mouth |
| Lycoming | Opossum Run | Zimmerman Creek | Headwaters downstream to mouth |
| Lycoming | Ott Fork | Upper Pine Bottom Run | Headwaters downstream to mouth |
| Lycoming | Ott Fork | Bark Cabin Run | Headwaters downstream to mouth |
| Lycoming | Otter Run | Little Pine Creek | Headwaters downstream to mouth |
| Lycoming | Packhorse Creek | Steam Valley Run | Headwaters downstream to mouth |
| Lycoming | Painter Run | Little Bear Creek | Headwaters downstream to mouth |
| Lycoming | Panther Run | Little Pine Creek | Headwaters downstream to mouth |
| Lycoming | Pigeon Run | Pleasant Stream | Headwaters downstream to mouth |
| Lycoming | Pine Creek | West Branch Susquehanna River | Headwaters to Elk Run. |
| Lycoming | Pine Run | English Run | Headwaters downstream to mouth |
| Lycoming | Pleasant Stream | Lycoming Creek | Headwaters downstream to mouth |
| Lycoming | Pond Lick Cove Run | First Fork Larrys Creek | Headwaters downstream to mouth |
| Lycoming | Potash Hollow Run | Pleasant Stream | Headwaters downstream to mouth |
| Lycoming | Ramsey Run | Pine Creek | Headwaters downstream to mouth |
| Lycoming | Rauchtown Creek | Antes Creek | Headwaters downstream to mouth |
| Lycoming | Red Run | Slate Run | Headwaters downstream to mouth |
| Lycoming | Red Run | Little Bear Creek | Headwaters downstream to mouth |
| Lycoming | Remington Run | Mosquito Creek | Headwaters downstream to mouth |

6336

COUNTY Lycoming

Lycoming Lycoming

Lycoming Lycoming Lycoming Lycoming Lycoming Lycoming Lycoming Lycoming Lycoming Lycoming Lycoming Lycoming Lycoming

Lycoming Lycoming Lycoming Lycoming Lycoming Lycoming Lycoming

Lycoming

Wallis Run

STREAM NAME **Right Fork** Funston Run **Right Fork Mill Run Right Fork Otter Run** Ritter Run Roaring Run **Roaring Run Roaring Run** Rock Run **Rock Run Rock Spring Run Rogers Run** Salt Run Salt Spring Run Sand Spring Run Schoolhouse Run Schoolhouse Run Schultz Fork Sebring Branch Second Big Fork Second Branch Ott Fork Ott Fork Second Fork Larrys Creek Shanty Run Sherman Fork Shires Run Short Run Short Run Silver Branch Slacks Run Slate Run Smith Run Solomon Run Splash Dam Run Steam Valley Run Steam Valley Run Sugarcamp Run Tarkiln Run **Texas Creek Tombs Run Trout Run Trout Run** Truman Run Upper Pine Bottom Run Veley Fork

TRIBUTARY TO Funston Run

Mill Run Otter Run Tarkiln Run Larrys Creek Wallis Run Muncy Creek Lycoming Creek Muncy Creek Pleasant Stream Little Pine Creek Wallis Run **Roaring Branch** Little Bear Creek **Pine Creek Blockhouse Creek** Gamble Run Mill Run **Trout Run** Larrys Creek **Pine Creek Trout Run Mosquito Creek Pleasant Stream** Grays Run Otter Run Lycoming Creek **Pine Creek Texas Creek Pine Creek** Grays Run **Blockhouse Creek Trout Run** Mill Creek **First Fork** Larrys Creek Little Pine Creek **Pine Creek Pine Creek**

SECTION LIMITS

Headwaters downstream to mouth

Headwaters downstream to mouth Headwaters downstream to mouth Headwaters downstream to mouth Headwaters downstream to mouth Headwaters downstream to mouth Headwaters downstream to mouth Headwaters downstream to mouth Headwaters downstream to mouth Headwaters downstream to mouth Headwaters downstream to mouth Headwaters downstream to mouth Headwaters downstream to mouth Headwaters downstream to mouth Headwaters downstream to mouth Headwaters downstream to mouth Headwaters downstream to mouth Headwaters downstream to mouth Headwaters downstream to mouth Headwaters downstream to mouth Headwaters downstream to mouth

Headwaters downstream to mouth Headwaters downstream to mouth Headwaters downstream to mouth Headwaters downstream to mouth Headwaters downstream to mouth Headwaters downstream to mouth Headwaters downstream to mouth Headwaters downstream to mouth Headwaters downstream to mouth Headwaters downstream to mouth Headwaters downstream to mouth Headwaters downstream to mouth Headwaters downstream to mouth Headwaters downstream to mouth Headwaters downstream to mouth

Headwaters downstream to mouth Headwaters downstream to mouth Headwaters downstream to mouth Headwaters downstream to mouth Headwaters downstream to mouth Headwaters downstream to mouth

Headwaters downstream to mouth

Headwaters downstream to mouth

Lycoming Creek **Pine Creek**

Pine Creek

Upper Pine

Bottom Run Loyalsock Creek

COUNTY STREAM NAME TRIBUTARY TO SECTION LIMITS Lycoming Warm Run Grays Run Headwaters downstream to mouth Wallis Run Lycoming West Branch Headwaters downstream to mouth Wallis Run Lycoming Wilcox Run Trout Run Headwaters downstream to mouth Lycoming Wolf Run **Texas Creek** Headwaters downstream to mouth Lycoming Wolf Run Lycoming Creek Headwaters downstream to mouth Wolf Run **Plunketts Creek** Headwaters downstream to mouth Lycoming **Pine Creek** Lycoming Woodhouse Run Headwaters downstream to mouth Lycoming Yellow Dog Run Rock Run Headwaters downstream to mouth Headwaters downstream to mouth Lycoming Zimmerman Creek **Texas Creek** Zinck Fork Upper Pine Bottom Run Headwaters downstream to mouth Lycoming Headwaters downstream to mouth McKean **Bemis Hollow** Skinner Creek McKean Benson Hollow Headwaters downstream to mouth Allegheny River McKean **Big Fill Hollow** Sinnemahoning Portage Headwaters downstream to mouth Creek McKean Bloomster Hollow Marvin Creek Headwaters downstream to mouth McKean Browns Mill Hollow Red Mill Brook Headwaters downstream to mouth **Bucks Hollow Allegheny Portage** McKean Headwaters downstream to mouth Creek McKean **Burch Hollow** Headwaters downstream to mouth Hamilton Run McKean Cady Hollow **Allegheny Portage** Headwaters downstream to mouth Creek McKean Camp Hollow South Branch Headwaters downstream to mouth Hamilton Run Headwaters downstream to mouth McKean Coalbed Hollow **Skinner Creek** McKean Cobb Hollow Willow Creek Headwaters downstream to mouth McKean Combs Hollow **Red Mill Brook** Headwaters downstream to mouth McKean Conover Hollow Sugar Run Headwaters downstream to mouth McKean County Line Hollow Headwaters downstream to mouth Indian Run McKean Headwaters downstream to mouth **Dexter Hollow Allegheny River** McKean **Doubler Hollow** Parker Run Headwaters downstream to mouth Headwaters downstream to mouth McKean **Evans Hollow** Potato Creek McKean Minard Run Headwaters downstream to mouth Foster Hollow McKean Frog Camp Hollow Potato Creek Headwaters downstream to mouth McKean Hackett Hollow **Fishing Creek** Headwaters downstream to mouth McKean Heath Hollow **Allegheny Portage** Headwaters downstream to mouth Creek McKean **Hickory Point Hollow** West Fork Headwaters downstream to mouth West Branch Potato Creek McKean Holmes Hollow Sugar Run Headwaters downstream to mouth McKean Irons Hollow Marvin Creek Headwaters downstream to mouth McKean Keesler Hollow **Taylor Field Branch** Headwaters downstream to mouth McKean Kimball Hollow Potato Creek Headwaters downstream to mouth McKean Lost Hollow Murdock Branch Headwaters downstream to mouth McKean McAllister Hollow **Combs Creek** Headwaters downstream to mouth McKean McQuen Hollow Panther Run Headwaters downstream to mouth West Branch McKean Mosier Hollow Headwaters downstream to mouth Potato Creek McKean O'Brien Hollow Parker Run Headwaters downstream to mouth

| COUNTY | STREAM NAME | TRIBUTARY TO | SECTION LIMITS |
|--------|----------------------------|---------------------------------|--------------------------------|
| McKean | Oviatt Hollow | West Branch Potato Creek | Headwaters downstream to mouth |
| McKean | Pigeon Hollow | Havens Run | Headwaters downstream to mouth |
| McKean | Porcupine Hollow | East Branch Potato Creek | Headwaters downstream to mouth |
| McKean | Porter Hollow | Willow Creek | Headwaters downstream to mouth |
| McKean | Rock Hollow | Warner Brook | Headwaters downstream to mouth |
| McKean | Sackett Hollow | Potato Creek | Headwaters downstream to mouth |
| McKean | Saltlog Hollow | Colegrove Brook | Headwaters downstream to mouth |
| McKean | Schoolhouse Hollow | Willow Creek | Headwaters downstream to mouth |
| McKean | Schoolhouse Hollow | Sugar Run | Headwaters downstream to mouth |
| McKean | Shelander Hollow | Bloomster Hollow | Headwaters downstream to mouth |
| McKean | Sherwood Hollow | Skinner Creek | Headwaters downstream to mouth |
| McKean | Shingle Mill Hollow | North Branch Sugar Run | Headwaters downstream to mouth |
| McKean | Shingle Mill Hollow | Warner Brook | Headwaters downstream to mouth |
| McKean | Squab Hollow | Havens Run | Headwaters downstream to mouth |
| McKean | Stone Chimney Hollow | Parker Run | Headwaters downstream to mouth |
| McKean | Stone Dock Hollow | Warner Brook | Headwaters downstream to mouth |
| McKean | Strang Hollow | Combs Creek | Headwaters downstream to mouth |
| McKean | Sugar Bush Hollow | West Branch Potato Creek | Headwaters downstream to mouth |
| McKean | Tibbitts Hollow | Minard Run | Headwaters downstream to mouth |
| McKean | Tramroad Hollow | Allegheny Portage Creek | Headwaters downstream to mouth |
| McKean | Wernwag Hollow | Red Mill Brook | Headwaters downstream to mouth |
| McKean | Wildcat Hollow | Marvin Creek | Headwaters downstream to mouth |
| McKean | Allegheny Portage Creek | Allegheny River | Headwaters downstream to mouth |
| McKean | Bear Run | East Branch Tunungwant Creek | Headwaters downstream to mouth |
| McKean | Big Sandy Run | Hoagland Run | Headwaters downstream to mouth |
| McKean | Blacksnake Run | Meade Run | Headwaters downstream to mouth |
| McKean | Bloody Run | East Branch Tionesta Creek | Headwaters downstream to mouth |
| McKean | Boatroad Run | Willow Creek | Headwaters downstream to mouth |
| McKean | Brewer Run | Potato Creek | Headwaters downstream to mouth |
| McKean | Briggs Run | Chappel Fork | Headwaters downstream to mouth |
| McKean | Buck Lick Run | Sugar Run | Headwaters downstream to mouth |
| McKean | Buck Lick Run | Chappel Fork | Headwaters downstream to mouth |
| McKean | Buck Run | West Branch Clarion River | Headwaters downstream to mouth |
| McKean | Bull Run | Pine Creek | Headwaters downstream to mouth |
| McKean | Bump Run | Chappel Fork | Headwaters downstream to mouth |
| McKean | Camp Run | Kinzua Creek | Headwaters downstream to mouth |
| McKean | Castle Brook | Wilson Run | Headwaters downstream to mouth |
| McKean | Chappel Fork | Kinzua Creek | Headwaters downstream to mouth |
| McKean | Coffey Run | Willow Creek | Headwaters downstream to mouth |
| McKean | Colegrove Brook | Potato Creek | Headwaters downstream to mouth |
| McKean | Coleman Creek | Allegheny River | Headwaters downstream to mouth |

| COUNTY | STREAM NAME | TRIBUTARY TO | SECTION LIMITS |
|--------|---------------------------------|---------------------------------|---|
| McKean | Combs Creek | Allegheny Portage Creek | Headwaters downstream to mouth |
| McKean | Coon Run | Chappel Fork | Headwaters downstream to mouth |
| McKean | Crary Run | Chappel Fork | Headwaters downstream to mouth |
| McKean | Deer Lick Run | Tracy Run | Headwaters downstream to mouth |
| McKean | Droney Run | Railroad Run | Headwaters downstream to mouth |
| McKean | Dry Brook | Willow Creek | Headwaters downstream to mouth |
| McKean | Dump Run | Wilson Run | Headwaters downstream to mouth |
| McKean | Dutchman Run | Kinzua Creek | Headwaters downstream to mouth |
| McKean | East Branch Potato Creek | Potato Creek | Headwaters downstream to mouth |
| McKean | East Branch Tunungwant Creek | Tunungwant Creek | Headwaters to SR 4002 Bridge at South Bradford |
| McKean | Elijah Run | Kinzua Creek | Headwaters downstream to mouth |
| McKean | Elk Bar Run | Kinzua Creek | Headwaters downstream to mouth |
| McKean | Fair Run | Allegheny Portage Creek | Headwaters downstream to mouth |
| McKean | Fivemile Run | South Branch Kinzua Creek | Headwaters downstream to mouth |
| McKean | Glad Run | South Branch Kinzua Creek | Headwaters downstream to mouth |
| McKean | Green Brook | West Branch Potato Creek | Headwaters downstream to mouth |
| McKean | Gunning Run | South Branch Kinzua Creek | Headwaters downstream to mouth |
| McKean | Half Mile Run | Sinnemahoning Portage Creek | Headwaters downstream to mouth |
| McKean | Hamilton Run | Allegheny Portage Creek | Headwaters downstream to mouth |
| McKean | Hammond Run | Sugar Run | Headwaters downstream to mouth |
| McKean | Hand Brook | East Branch Potato Creek | Headwaters downstream to mouth |
| McKean | Havens Run | Potato Creek | Headwaters downstream to mouth |
| McKean | Hemlock Run | Chappel Fork | Headwaters downstream to mouth |
| McKean | Indian Run | North Branch Sugar Run | Headwaters downstream to mouth |
| McKean | Indian Run | North Fork Chappel Fork | Headwaters downstream to mouth |
| McKean | Indian Run | Allegheny Portage Creek | Headwaters downstream to mouth |
| McKean | Indian Run | Potato Creek | Headwaters downstream to mouth |
| McKean | Jet Brook | Warner Brook | Headwaters downstream to mouth |
| McKean | Kane Creek | Marvin Creek | Headwaters downstream to mouth |
| McKean | Kavanaugh Branch | Sugar Run | Headwaters downstream to mouth |
| McKean | Kendall Creek | Tunungwant Creek | Headwaters to SR 0246 Bridge at Corwin's Corners |
| McKean | Lanigan Brook | Buck Run | Headwaters downstream to mouth |
| McKean | Left Branch Half Mile Run | Half Mile Run | Headwaters downstream to mouth |
| McKean | Lewis Run | East Branch Tunungwant Creek | Headwaters downstream to mouth |
| McKean | Libby Run | Kinzua Creek | Headwaters downstream to mouth |

| COUNTY | STREAM NAME | TRIBUTARY TO | SECTION LIMITS |
|---------|---------------------------------|--|---|
| McKean | Lick Run | South Fork | Headwaters downstream to mouth |
| Withean | | West Branch Potato Creek | Headwaters downstream to mouth |
| McKean | Linn Brook | Sugar Run | Headwaters downstream to mouth |
| McKean | Little Meade Run | Kinzua Creek | Headwaters downstream to mouth |
| McKean | Little Parker Run | Parker Run | Headwaters downstream to mouth |
| McKean | Little Sicily Run | Sicily Run | Headwaters downstream to mouth |
| McKean | Long Run | Indian Run | Headwaters downstream to mouth |
| McKean | Lyman Run | East Branch Potato Creek | Headwaters downstream to mouth |
| McKean | Markham Run | Kinzua Creek | Headwaters downstream to mouth |
| McKean | Marvin Creek | Potato Creek | Headwaters downstream to Iron Hollow |
| McKean | Meade Run | Kinzua Creek | Headwaters downstream to mouth |
| McKean | Miam Run | Lewis Run | Headwaters downstream to mouth |
| McKean | Minard Run | East Branch Tunungwant Creek | Headwaters downstream to mouth |
| McKean | Morrison Run | Kinzua Creek | Headwaters downstream to mouth |
| McKean | Mud Lick Run | Kinzua Creek | Headwaters downstream to mouth |
| McKean | Mudlick Run | South Branch Kinzua Creek | Headwaters downstream to mouth |
| McKean | Murdock Branch | Indian Run | Headwaters downstream to mouth |
| McKean | Nelse Run | Sugar Run | Headwaters downstream to mouth |
| McKean | North Branch Colegrove Brook | Colegrove Brook | Headwaters downstream to mouth |
| McKean | North Branch Hodge Run | Hodge Run | Headwaters downstream to mouth |
| McKean | North Branch Indian Run | South Branch Indian Run | Headwaters downstream to mouth |
| McKean | North Branch Sugar Run | Sugar Run | Headwaters downstream to mouth |
| McKean | North Branch Willow Creek | Willow Creek | Headwaters downstream to mouth |
| McKean | North Fork Chappel Fork | Chappel Fork | Headwaters downstream to mouth |
| McKean | Oswayo Creek | Allegheny River | Headwaters downstream to Sharon Center Bridge |
| McKean | Panther Run | East Branch Potato Creek | Headwaters downstream to mouth |
| McKean | Panther Run | South Branch Cole Creek | Headwaters downstream to mouth |
| McKean | Parker Run | Sinnemahoning Portage Creek | Headwaters downstream to mouth |
| McKean | Paul Brook | Skinner Creek | Headwaters downstream to mouth |
| McKean | Pickett Run | Willow Creek | Headwaters downstream to mouth |
| McKean | Pigeon Run | Sugar Run | Headwaters downstream to mouth |
| McKean | Pine Run | Kinzua Creek | Headwaters downstream to mouth |
| McKean | Pine Run | West Fork West Branch Potato Creek | Headwaters downstream to mouth |
| McKean | Potato Creek | Allegheny River | Conf Havens Rn and Potato Ck E Br downstream to Conf Potato Ck W Br |
| McKean | Prue Run | Willow Creek | Headwaters downstream to mouth |
| McKean | Railroad Run | North Branch Sugar Run | Headwaters downstream to mouth |

| COUNTY | STREAM NAME | TRIBUTARY TO | SECTION LIMITS |
|--------|---|---|--------------------------------|
| McKean | Railroad Run | East Branch Tunungwant Creek | Headwaters downstream to mouth |
| McKean | Red Mill Brook | Potato Creek | Headwaters downstream to mouth |
| McKean | Right Branch Half Mile Run | Half Mile Run | Headwaters downstream to mouth |
| McKean | Rock Run | Allegheny Portage Creek | Headwaters downstream to mouth |
| McKean | Rock Run | East Branch Tionesta Creek | Headwaters downstream to mouth |
| McKean | Rocky Run | South Fork West Branch Potato Creek | Headwaters downstream to mouth |
| McKean | Root Run | Kinzua Creek | Headwaters downstream to mouth |
| McKean | Sartwell Creek | Allegheny River | Headwaters downstream to mouth |
| McKean | Sevenmile Run | Fivemile Run | Headwaters downstream to mouth |
| McKean | Sheppard Run | East Branch Tunungwant Creek | Headwaters downstream to mouth |
| McKean | Short Run | Indian Run | Headwaters downstream to mouth |
| McKean | Sicily Run | West Branch Clarion River | Headwaters downstream to mouth |
| McKean | Skinner Creek | Allegheny River | Headwaters downstream to mouth |
| McKean | South Branch Cole Creek | Cole Creek | Headwaters downstream to mouth |
| McKean | South Branch Hamilton Run | Hamilton Run | Headwaters downstream to mouth |
| McKean | South Branch Indian Run | Parker Run | Headwaters downstream to mouth |
| McKean | South Branch Kinzua Creek | Kinzua Creek | Headwaters downstream to mouth |
| McKean | South Branch Willow Creek | Willow Creek | Headwaters downstream to mouth |
| McKean | South Fork West Branch Potato Creek | West Branch Potato Creek | Headwaters downstream to mouth |
| McKean | Stanton Brook | Marvin Creek | Headwaters downstream to mouth |
| McKean | Sugar Run | Allegheny River | Headwaters downstream to mouth |
| McKean | Taylor Field Branch | Colegrove Brook | Headwaters downstream to mouth |
| McKean | Thomas Run | East Branch Tionesta Creek | Headwaters downstream to mouth |
| McKean | Thundershower Run | Kinzua Creek | Headwaters downstream to mouth |
| McKean | Tinkertown Run | Willow Creek | Headwaters downstream to mouth |
| McKean | Town Line Run | Kinzua Creek | Headwaters downstream to mouth |
| McKean | Trail Run | Willow Creek | Headwaters downstream to mouth |
| McKean | Turnup Run | Kinzua Creek | Headwaters downstream to mouth |
| McKean | Unnamed Trib | East Branch Potato Creek | Headwaters downstream to mouth |
| McKean | Warner Brook | Marvin Creek | Headwaters downstream to mouth |
| McKean | Watermill Run | South Branch Kinzua Creek | Headwaters downstream to mouth |
| McKean | Watrous Run | East Branch Tunungwant Creek | Headwaters downstream to mouth |
| McKean | West Branch Potato Creek | Potato Creek | Headwaters downstream to mouth |
| | | | |

TRIBUTARY TO

| <i>COUNTY</i> McKean |
|-------------------------|
| McKean |

McKean McKean McKean McKean

McKean McKean McKean McKean

McKean

Mercer Mifflin Mifflin

Monroe

Monroe

Monroe

Monroe

McKean McKean Mercer Mifflin Mifflin

West Branch **Tunungwant Creek** West Fork West Branch Potato Creek West Run White Gravel Creek Whiting Run Whitney Run Wildcat Run Willow Creek Windfall Run Windfall Run Windfall Run Wintergreen Run Wolf Run North Branch Wolf Creek Pine Run Frog Hollow Stillhouse Hollow Greens Valley Stream Havice Creek Honey Creek Hungry Run Jacks Creek Kishacoguillas Creek Laurel Creek Lingle Creek Lingle Stream Long HollowRun Meadow Creek Minehart Run Musser Run Panther Run Rock Run Spectacle Run Strodes Run Swift Run Tea Creek Treaster Run **Deep Hollow** Appenzell Creek Bear Swamp Run Big Meadow Run

STREAM NAME

Tunungwant Creek West Branch Potato Creek East Branch **Tionesta Creek Chappel Fork Kinzua** Creek North Branch Sugar Run **Twomile Run** Allegheny River Kinzua Creek Twomile Run West Branch **Clarion River** Kinzua Creek South Branch **Cole Creek** East Branch Wolf Creek Neshannock Creek **Kishacoquillas** Creek Laurel Creek Laurel Creek **Treaster Run Kishacoquillas Creek** Kishacoquillas Creek Juniata River Juniata River Honey Creek Laurel Creek Laurel Creek Juniata River Jacks Creek Juniata River Juniata River Penns Creek Swift Run East Licking Creek Juniata River Penns Creek **Kishacoquillas** Creek Honey Creek Stony Run McMichael Creek Marshalls Creek Pocono Creek

SECTION LIMITS Reservoir # 5 downstream to Clark's Lane (T499) Bridge Headwaters downstream to mouth Headwaters downstream to mouth

Headwaters downstream to mouth Headwaters downstream to mouth Headwaters downstream to mouth

Headwaters downstream to mouth Headwaters downstream to mouth Headwaters downstream to mouth Headwaters downstream to mouth Headwaters downstream to mouth

Headwaters downstream to mouth Headwaters downstream to mouth

SR2014 Bridge downstream to mouth

Rt. 403 Bridge downstream to mouth Headwaters downstream to mouth Headwaters downstream to mouth Headwaters downstream to mouth Headwaters downstream to Siglerville Headwaters downstream to mouth Headwaters downstream to mouth Headwaters downstream to mouth T-368 bridge downstream to Mill Road bridge Headwaters downstream to mouth Gruber Lk downstream to confluence with McMichaels Ck Headwaters downstream to mouth Headwaters downstream to mouth

| COUNTY | CTDEAM NAME | TDIDITADYTO | SECTION I IMITS |
|-------------------------|---------------------------------|----------------------------------|--|
| <i>COUNTY</i> Monroe | STREAM NAME Brodhead Creek | TRIBUTARY TO | SECTION LIMITS |
| Monroe | Buck Hill Creek | Delaware River Brodhead Creek | Headwaters downstream to mouth |
| Monroe | | | Headwaters downstream to mouth Headwaters downstream to mouth |
| | Bulgers Run Butz Run | Pocono Creek Paradise Creek | Freeland Pd downstream to Paradise Ck |
| Monroe | | Buckwha Creek | Headwaters downstream to mouth |
| Monroe | Chapple Creek | Brodhead Creek | |
| Monroe | Cherry Creek | Paradise Creek | Headwaters downstream to mouth Headwaters downstream to mouth |
| Monroe | Cranberry Creek | | |
| Monroe | Cranberry Creek | Pocono Creek | Headwaters downstream to mouth |
| Monroe | Cross Keys Run | Tobyhanna Creek | Headwaters downstream to mouth |
| Monroe | Cross Run | Wild Creek | Headwaters downstream to mouth |
| Monroe | Devils Hole Creek | Paradise Creek | Headwaters downstream to mouth |
| Monroe | Dotters Creek | Middle Creek | Headwaters downstream to mouth |
| Monroe | Dry Sawmill Run | Pocono Creek | Pine Tree Lk downstream to Pocono Ck |
| Monroe | Forest Hills Run | Paradise Creek | Unnamed Lk near East Swiftwater downstream to Paradise Ck |
| Monroe | Frame Cabin Run | Tobyhanna Creek | Headwaters downstream to mouth |
| Monroe | Frantzs Creek | Buckwha Creek | Headwaters downstream to mouth |
| Monroe | Fritz Run | Lehigh River | Headwaters downstream to mouth |
| Monroe | Goose Pond Run | Brodhead Creek | Headwaters downstream to mouth |
| Monroe | Griscom Creek | Buck Hill Creek | Headwaters downstream to mouth |
| Monroe | Hell Creek | Cross Run | Headwaters downstream to mouth |
| Monroe | Hummler Run | Tobyhanna Creek | Headwaters downstream to mouth |
| Monroe | Jonas Creek | Dotters Creek | Headwaters downstream to mouth |
| Monroe | Kettle Creek | Appenzell Creek | Headwaters downstream to mouth |
| Monroe | Kistler Run | Tobyhanna Creek | Headwaters downstream to mouth |
| Monroe | Laurel Run | Middle Branch Brodhead Creek | Headwaters downstream to mouth |
| Monroe | Leas Run | Brodhead Creek | Hallowood Lk downstream to confluence with Brodhead Ck |
| Monroe | Leavitt Branch | Brodhead Creek | Mountain Lk downstream to the confluence with Brodhead Ck |
| Monroe | Little Pocono Creek | Pocono Creek | Headwaters downstream to mouth |
| Monroe | Lucky Run | Brodhead Creek | Headwaters downstream to mouth |
| Monroe | Marshalls Creek | Brodhead Creek | Headwaters downstream to mouth |
| Monroe | McMichael Creek | Brodhead Creek | Hiawatha Lk downstream to the confluence with Brodhead Ck |
| Monroe | Michael Creek | Brodhead Creek | Headwaters downstream to mouth |
| Monroe | Middle Branch Brodhead Creek | Brodhead Creek | Headwaters downstream to mouth |
| Monroe | Middle Creek | Pohopoco Creek | Headwaters downstream to mouth |
| Monroe | Mill Creek | Brodhead Creek | Headwaters downstream to mouth |
| Monroe | Mud Run | Stony Run | Headwaters downstream to mouth |
| Monroe | Paradise Creek | Brodhead Creek | Headwaters downstream to mouth |
| Monroe | Pine Creek | Princess Run | Headwaters downstream to mouth |
| Monroe | Pine Mountain Run | Brodhead Creek | Hiawatha Lk downstream to confluence with Brodhead Ck |
| Monroe | Pocono Creek | McMichael Creek | Headwaters downstream to mouth |
| Monroe | Pollys Run | Tobyhanna Creek | Headwaters downstream to mouth |
| Monroe | Poplar Creek | Pohopoco Creek | Headwaters downstream to mouth |
| Monroe | Poplar Run | Brodhead Creek | Headwaters downstream to mouth |

| 6344 | | NOTICES | |
|-------------|--------------------------------|---------------------------------|--|
| COUNTY | STREAM NAME | TRIBUTARY TO | SECTION LIMITS |
| Monroe | Princess Run | Buckwha Creek | Headwaters downstream to mouth |
| Monroe | Rattlesnake Creek | Mill Creek | Headwaters downstream to mouth |
| Monroe | Reeders Run | Pocono Creek | Headwaters downstream to mouth |
| Monroe | Rocky Run | Pocono Creek | Outlet of Unnamed Lk downstream |
| Monroe | Ross Common Creek | Aquashicola Creek | Headwaters downstream to mouth |
| Monroe | Sand Hill Creek | Bush Kill | Headwaters downstream to mouth |
| Monroe | Sand Spring Run | Pocono Creek | Headwaters downstream to mouth |
| Monroe | Scot Run | Pocono Creek | Unnamed Lk downstream of Brooko downstream to Pocono Ck |
| Monroe | Seventeenmile Creek | Wallenpaupack Creek | Headwaters downstream to mouth |
| Monroe | Singer Run | Tobyhanna Creek | Headwaters downstream to mouth |
| Monroe | Spruce Cabin Run | Brodhead Creek | Headwaters downstream to mouth |
| Monroe | Spruce Mountain Run | Middle Branch Brodhead Creek | Headwaters downstream to mouth |
| Monroe | Sterners Run | Dotters Creek | Headwaters downstream to mouth |
| Monroe | Stony Run | Brodhead Creek | Headwaters downstream to mouth |
| Monroe | Sugar Hollow Creek | Pohopoco Creek | Headwaters downstream to mouth |
| Monroe | Suzie Creek | Bush Kill | Headwaters downstream to mouth |
| Monroe | Swiftwater Creek | Forest Hills Run | Swiftwater Lk downstream to conflu Paradise Ck |
| Monroe | Tank Creek | Paradise Creek | Headwaters downstream to mouth |
| Monroe | Tobyhanna Creek | Lehigh River | Still Swamp Rn upstream to Millpo |
| Monroe | Transue Run | Scot Run | Headwaters downstream to mouth |
| Monroe | Trout Creek | Lehigh River | Arrowhead Lk to Lehigh River |
| Monroe | Weir Creek | Pohopoco Creek | Headwaters downstream to mouth |
| Monroe | Wigwam Run | Pocono Creek | Wigwam Lk downstream to the cont Pocono Ck |
| Monroe | Wolf Run | Lehigh River | Headwaters downstream to mouth |
| Monroe | Wolf Swamp Run | Pocono Creek | Headwaters downstream to mouth |
| Monroe | Yankee Run | Paradise Creek | Headwaters downstream to mouth |
| Montgomery | Hosensack Creek | Perkiomen Creek | Headwaters downstream to mouth |
| Montgomery | Manatawny Creek | Schuylkill River | Headwaters downstream to Trout R |
| Montgomery | Perkiomen Creek | Schuylkill River | Headwaters downstream to SR 1010 |
| Montgomery | Swamp Creek | Perkiomen Creek | Headwaters downstream to dam in |
| Montgomery | Trout Creek | Schuylkill River | SR 202 downstream to SR 422 |
| Montgomery | West Branch Perkiomen Creek | Perkiomen Creek | Headwaters downstream to SR 2069 |
| Montour | Mahoning Creek | Susquehanna River | Headwaters downstream to SR3001 |
| Northampton | Bertsch Creek | Lehigh River | Headwaters downstream to mouth |
| Northampton | Black River | Saucon Creek | Headwaters downstream to mouth |
| Northampton | Bushkill Creek | Delaware River | Headwaters downstream to mouth |
| Northampton | East Branch Monocacy Creek | Monocacy Creek | Headwaters downstream to mouth |
| Northampton | East Branch Saucon Creek | Saucon Creek | Headwaters downstream to mouth |
| Northampton | East Fork Martins Creek | Martins Creek | Minsi Lk to Martins Ck |
| Northampton | Frya Run | Delaware River | Spring 1530 m upstream from Delay |

ownstream to mouth ownstream to mouth ownstream to mouth amed Lk downstream to Pocono Ck ownstream to mouth ownstream to mouth ownstream to mouth downstream of Brookdale Lk o Pocono Ck ownstream to mouth downstream to confluence with ownstream to mouth In upstream to Millpond No. 1 ownstream to mouth to Lehigh River ownstream to mouth ownstream to the confluence with

ownstream to mouth ownstream to mouth ownstream to mouth ownstream to mouth ownstream to Trout Rn. ownstream to SR 1010 at Hereford ownstream to dam in Bechtelsville tream to SR 422 ownstream to SR 2069 Barto Rd.

ownstream to SR3001 bridge ownstream to mouth ownstream to mouth ownstream to mouth

n upstream from Delaware R. downstream to mouth Headwaters downstream to mouth

6344

Northampton

Greenwalk Creek

Waltz Creek

| COUNTY | | | CECTION LIMITS |
|-------------------------|-----------------------------------|-------------------------------------|--|
| COUNTY North compton | STREAM NAME | TRIBUTARY TO | SECTION LIMITS |
| Northampton | Hokendauqua Creek Indian Creek | Lehigh River | Headwaters downstream to mouth |
| Northampton | | Hokendauqua Creek Delaware River | Headwaters downstream to mouth |
| Northampton | Jacoby Creek | Delaware River | Headwaters downstream to mouth Headwaters downstream to mouth |
| Northampton | Lehigh River | | |
| Northampton | Lehigh River | Delaware River | Headwaters downstream to Sandy Rn |
| Northampton | Little Bushkill Creek | Bushkill Creek | Headwaters downstream to mouth |
| Northampton | Little Martins Creek | Martins Creek | Headwaters downstream to mouth |
| Northampton | Martins Creek | Delaware River | Headwaters downstream to mouth |
| Northampton | Monocacy Creek | Lehigh River | Headwaters downstream to mouth |
| Northampton | Nancy Run | Lehigh River | Headwaters downstream to mouth |
| Northampton | Polk Valley Run | Saucon Creek | Headwaters downstream to mouth |
| Northampton | Saucon Creek | Lehigh River | Headwaters downstream to mouth |
| Northampton | Shoeneck Creek | Bushkill Creek | Headwaters downstream to mouth |
| Northampton | Silver Creek | Saucon Creek | Headwaters downstream to mouth |
| Northampton | Sober Run | Bushkill Creek | Headwaters downstream to mouth |
| Northampton | Waltz Creek | Martins Creek | Headwaters downstream to mouth |
| Northampton | West Fork Martins Creek | Martins Creek | Headwaters downstream to mouth |
| Northumberland | Fidlers Run | Susquehanna River | Headwaters downstream to mouth |
| Perry | Blain Hollow | Kansas Valley Run | Headwaters downstream to mouth |
| Perry | Robber Hollow | Kansas Valley Run | Headwaters downstream to mouth |
| Perry | Bailey Run | Juniata River | Headwaters downstream to mouth |
| Perry | Big Spring Run | Sherman Creek | Headwaters downstream to mouth |
| Perry | Fowler Hollow Run | Shultz Creek | Headwaters downstream to mouth |
| Perry | Green Valley Run | Sherman Creek | Headwaters downstream to mouth |
| Perry | Harts Run | Hemlock Run | Headwaters downstream to mouth |
| Perry | Hemlock Run | Sherman Creek | Headwaters downstream to mouth |
| Perry | Kansas Valley Run | Horse Valley Run | Headwaters downstream to mouth |
| Perry | Laurel Run | Sherman Creek | Headwaters downstream to 3.35 km upstream SR3011 |
| Perry | Little Juniata Creek | Susquehanna River | Headwaters downstream to T-347 bridge at Kings Mill |
| Perry | Little Valley Creek | Laurel Run | Headwaters downstream to mouth |
| Perry | McCabe Run | Sherman Creek | Headwaters downstream to mouth |
| Perry | North Branch Laurel Run | Laurel Run | Headwaters downstream to mouth |
| Perry | Patterson Run | Hemlock Run | Headwaters downstream to mouth |
| Perry | Raccoon Creek | Juniata River | Headwaters downstream to Kramer Run |
| Perry | Shaeffer Run | Bull Run | Headwaters downstream to mouth |
| Perry | Sherman Creek | Susquehanna River | Headwaters downstream to T-304 bridge Near Mt. Pleasant |
| Perry | Shultz Creek | Sherman Creek | Headwaters downstream to mouth |
| Perry | South Branch Laurel Run | Laurel Run | Headwaters downstream to mouth |
| Dorm | Trout Run | Fishing Creek | Headwaters downstream to mouth |
| Perry | | Fishing Creek | Headwaters downstream to mouth |
| Perry | Trout Run | Little Juniata Creek | Headwaters downstream to mouth |
| Perry Dhiladalphia | Trout Run Sebuviliil Diver | McCabe Run | Headwaters downstream to mouth |
| Philadelphia | Schuylkill River | Delaware River | Big Ck downstream to RR bridge in NW sector of Schuylkill Haven |
| Pike | Indian Swamp Run | Taylor Creek | Headwaters downstream to mouth |

| COUNTY | STREAM NAME | TRIBUTARY TO | SECTION LIMITS |
|--------|------------------------------------|------------------------------------|--|
| Pike | Adams Creek | Delaware River | Headwaters downstream to mouth |
| Pike | Bear Brook | Adams Creek | Headwaters downstream to mouth |
| Pike | Bridge Creek | East Branch Wallenpaupack Creek | Headwaters downstream to mouth |
| Pike | Bush Kill | Delaware River | Headwaters downstream to mouth |
| Pike | Bush Kill | Delaware River | Resica Fall downstream to confluence with Delaware R |
| Pike | Craft Brook | Sawkill Creek | Headwaters downstream to mouth |
| Pike | Decker Creek | Lackawaxen River | Headwaters downstream to mouth |
| Pike | Deep Brook | Vandermark Creek | Headwaters downstream to mouth |
| Pike | Diamond Creek | Wallenpaupack Creek | Headwaters downstream to mouth |
| Pike | Dimmick Meadow Brook | Sawkill Creek | Headwaters downstream to mouth |
| Pike | Dingmans Creek | Delaware River | From Nyce Lk outlet downstream to confluence with Delaware R |
| Pike | East Branch Wallenpaupack Creek | Wallenpaupack Creek | Lk Paupack outlet downstream to confluence Wallenpaupack Ck |
| Pike | East Spring Run | Middle Branch Bush Kill | Headwaters downstream to mouth |
| Pike | Freeling Run | Wallenpaupack Creek | Headwaters downstream to mouth |
| Pike | Gum Brook | Sawkill Creek | Headwaters downstream to mouth |
| Pike | Hornbecks Creek | Delaware River | Headwaters downstream to mouth |
| Pike | Kleinhans Creek | Wallenpaupack Creek | Headwaters downstream to mouth |
| Pike | Laurel Brook | Vandermark Creek | Headwaters downstream to mouth |
| Pike | Little Bush Kill | Bush Kill | Place Pd downstream to confluence with Bushkill Ck |
| Pike | Long Meadow Brook | Adams Creek | Headwaters downstream to mouth |
| Pike | Middle Branch Bush Kill | Bush Kill | Headwaters downstream to mouth |
| Pike | Mill Brook | Wallenpaupack Creek | Headwaters downstream to mouth |
| Pike | Pinchot Brook | Sawkill Creek | Headwaters downstream to mouth |
| Pike | Pond Eddy Creek | Delaware River | Headwaters downstream to mouth |
| Pike | Raymondskill Creek | Delaware River | From Raymondskill Falls downstream to conf with Delaware R |
| Pike | Sand Spring Creek | Mill Brook | Headwaters downstream to mouth |
| Pike | Savantine Creek | Sawkill Creek | Headwaters downstream to mouth |
| Pike | Saw Creek | Bush Kill | Headwaters downstream to mouth |
| Pike | Sawkill Creek | Delaware River | Headwaters downstream to mouth |
| Pike | Sheridan Brook | Wallenpaupack Creek | Headwaters downstream to mouth |
| Pike | Sloat Brook | Sawkill Creek | Headwaters downstream to mouth |
| Pike | Spruce Run | Bush Kill | Headwaters downstream to mouth |
| Pike | Sugar Hill Creek | Wallenpaupack Creek | Headwaters downstream to mouth |
| Pike | Taylor Creek | Wallenpaupack Creek | Headwaters downstream to mouth |
| Pike | Taylor Creek | Middle Branch Bush Kill | Headwaters downstream to mouth |
| Pike | Toms Creek | Delaware River | Headwaters downstream to mouth |
| Pike | Vandermark Creek | Delaware River | Headwaters downstream to mouth |
| Pike | Vantine Brook | Sawkill Creek | Headwaters downstream to mouth |
| Potter | Allard Hollow | Card Creek | Headwaters downstream to mouth |
| Potter | Ansley Hollow | Pine Creek | Headwaters downstream to mouth |
| Potter | Ash Tree Hollow | Windfall Run | Headwaters downstream to mouth |

mouth

mouth mouth mouth mouth mouth mouth mouth mouth mouth mouth

mouth

mouth mouth mouth mouth mouth mouth

mouth mouth mouth mouth mouth mouth mouth mouth

mouth mouth mouth mouth mouth mouth mouth mouth

| COUNTY | STREAM NAME | TRIBUTARY TO | SECTION LIMITS |
|--------|---------------------|----------------------------------|--------------------------|
| Potter | Avery Hollow | East Fork Sinnemahoning Creek | Headwaters downstream to |
| Potter | Bach Hollow | Germania Branch | Headwaters downstream to |
| Potter | Bachman Hollow | Windfall Run | Headwaters downstream to |
| Potter | Baders Hollow | Germania Branch | Headwaters downstream to |
| Potter | Baker Hollow | South Woods Branch | Headwaters downstream to |
| Potter | Baker Hollow | Fishing Creek | Headwaters downstream to |
| Potter | Baker Hollow | Card Creek | Headwaters downstream to |
| Potter | Baldwin Hollow | Genesee Forks | Headwaters downstream to |
| Potter | Barnes Hollow | Sunken Branch | Headwaters downstream to |
| Potter | Barrel Slide Hollow | Elk Lick Run | Headwaters downstream to |
| Potter | Barren Hollow | South Woods Branch | Headwaters downstream to |
| Potter | Bates Hollow | Mill Creek | Headwaters downstream to |
| Potter | Bear Hollow | Elm Flat Run | Headwaters downstream to |
| Potter | Beckwith Hollow | Sartwell Creek | Headwaters downstream to |
| Potter | Beech Hollow | West Branch Pine Creek | Headwaters downstream to |
| Potter | Bentley Hollow | East Fork Sinnemahoning Creek | Headwaters downstream to |
| Potter | Bergstresser Hollow | Kettle Creek | Headwaters downstream to |
| Potter | Big Bench Hollow | Windfall Run | Headwaters downstream to |
| Potter | Big Carlson Hollow | Little Portage Creek | Headwaters downstream to |
| Potter | Big Fill Hollow | Ninemile Run | Headwaters downstream to |
| Potter | Big Hollow | Elevenmile Creek | Headwaters downstream to |
| Potter | Binky Hollow | Lyman Run | Headwaters downstream to |
| Potter | Black Mark Hollow | Hammersley Fork | Headwaters downstream to |
| Potter | Black Stump Hollow | East Fork Sinnemahoning Creek | Headwaters downstream to |
| Potter | Blacksmith Hollow | Elk Lick Run | Headwaters downstream to |
| Potter | Bloss Hollow | Little Kettle Creek | Headwaters downstream to |
| Potter | Blumenthal Hollow | Little Kettle Creek | Headwaters downstream to |
| Potter | Bohunk Hollow | Lower Dry Hollow | Headwaters downstream to |
| Potter | Bohunk Hollow | Little Kettle Creek | Headwaters downstream to |
| Potter | Brainard Hollow | Bailey Run | Headwaters downstream to |
| Potter | Brizzee Hollow | Oswayo Creek | Headwaters downstream to |
| Potter | Brown Hollow | Lyman Run | Headwaters downstream to |
| Potter | Brown Hollow | Laninger Creek | Headwaters downstream to |
| Potter | Brown Hollow | Allegheny Portage Creek | Headwaters downstream to |
| Potter | Bryant Hollow | Oswayo Creek | Headwaters downstream to |
| Potter | Bundle Hollow | Kettle Creek | Headwaters downstream to |
| Potter | Burdock Hollow | Lyman Run | Headwaters downstream to |
| Potter | Burleson Hollow | Prouty Run | Headwaters downstream to |
| Potter | Burnisky Hollow | Little Indian Run | Headwaters downstream to |
| Potter | Burnt Hollow | Indian Run | Headwaters downstream to |
| Potter | Burt Hollow | Allegheny River | Headwaters downstream to |
| Potter | Butternut Hollow | Kettle Creek | Headwaters downstream to |
| Potter | Campbell Hollow | Elm Flat Run | Headwaters downstream to |
| Potter | Cassidy Hollow | Cross Fork | Headwaters downstream to |
| | | | |

| COUNTY | STREAM NAME | TRIBUTARY TO | SECTION LIMITS |
|---------|------------------------|-----------------------------------|--------------------------------|
| Potter | Cherry Hollow | Kettle Creek | Headwaters downstream to mouth |
| Potter | Cherry Hollow | Elm Flat Run | Headwaters downstream to mouth |
| Potter | Collins Hollow | Clara Creek | Headwaters downstream to mouth |
| Potter | Cooney Hollow | South Branch | Headwaters downstream to mouth |
| I otter | · | Little Portage Creek | |
| Potter | Crandall Hollow | Pine Creek | Headwaters downstream to mouth |
| Potter | Crippen Hollow | West Branch Pine Creek | Headwaters downstream to mouth |
| Potter | Croutslot Hollow | Big Moores Run | Headwaters downstream to mouth |
| Potter | Crowell Hollow | Ninemile Run | Headwaters downstream to mouth |
| Potter | Cushing Hollow | Genesee Forks | Headwaters downstream to mouth |
| Potter | Daggett Hollow | Lyman Run | Headwaters downstream to mouth |
| Potter | Dead Horse Hollow | Lower Dry Hollow | Headwaters downstream to mouth |
| Potter | Dead Horse Hollow | Lebo Run | Headwaters downstream to mouth |
| Potter | Dimmick Hollow | Sliders Branch | Headwaters downstream to mouth |
| Potter | Dodge Hollow | Cowanesque River | Headwaters downstream to mouth |
| Potter | Dry Hollow | First Fork Sinnemahoning Creek | Headwaters downstream to mouth |
| Potter | Dry Hollow | Kettle Creek | Headwaters downstream to mouth |
| Potter | Dry Hollow | Cross Fork | Headwaters downstream to mouth |
| Potter | Dry Hollow | Hammersley Fork | Headwaters downstream to mouth |
| Potter | Dump Hollow | Hammersley Fork | Headwaters downstream to mouth |
| Potter | Earl Hollow | Allegheny River | Headwaters downstream to mouth |
| Potter | Egler Hollow | Pine Creek | Headwaters downstream to mouth |
| Potter | Elevenmile Hollow | First Fork Sinnemahoning Creek | Headwaters downstream to mouth |
| Potter | Elkhorn Hollow | Hammersley Fork | Headwaters downstream to mouth |
| Potter | Ellis Hollow | Ninemile Run | Headwaters downstream to mouth |
| Potter | Elm Hollow | Ninemile Run | Headwaters downstream to mouth |
| Potter | Ernst Hollow | Sartwell Creek | Headwaters downstream to mouth |
| Potter | Falling Springs Hollow | Pine Creek | Headwaters downstream to mouth |
| Potter | Fanton Hollow | Prouty Run | Headwaters downstream to mouth |
| Potter | Fay Hollow | Baldwin Hollow | Headwaters downstream to mouth |
| Potter | Fegley Hollow | Gross Hollow | Headwaters downstream to mouth |
| Potter | Flynn Hollow | Genesee Forks | Headwaters downstream to mouth |
| Potter | Ford Hollow | Hockney Hollow | Headwaters downstream to mouth |
| Potter | Gilmore Hollow | South Branch Oswayo Creek | Headwaters downstream to mouth |
| Potter | Gleason Hollow | Allegheny River | Headwaters downstream to mouth |
| Potter | Graveyard Hollow | East Fork Sinnemahoning Creek | Headwaters downstream to mouth |
| Potter | Green Hollow | Wingerter Run | Headwaters downstream to mouth |
| Potter | Green Hollow | Windfall Run | Headwaters downstream to mouth |
| Potter | Green Hollow | Fishing Creek | Headwaters downstream to mouth |
| Potter | Gross Hollow | Sliders Branch | Headwaters downstream to mouth |
| Potter | Gross Hollow | Allegheny River | Headwaters downstream to mouth |
| Potter | Hailstone Hollow | Hammersley Fork | Headwaters downstream to mouth |
| Potter | Hanson Hollow | Sartwell Creek | Headwaters downstream to mouth |
| Potter | Hardscrabble Hollow | Genesee Forks | Headwaters downstream to mouth |
| Potter | Hartle Hollow | Genesee Forks | Headwaters downstream to mouth |
| | | | |

| COUNTY | STREAM NAME | TRIBUTARY TO | SECTION LIMITS |
|--------|-----------------------|----------------------------------|--------------------------------|
| Potter | Hartman Hollow | Hoppe Hollow | Headwaters downstream to mouth |
| Potter | Haskell Hollow | Allegheny River | Headwaters downstream to mouth |
| Potter | Healey Hollow | Brown Hollow | Headwaters downstream to mouth |
| Potter | Heath Hollow | Prouty Run | Headwaters downstream to mouth |
| Potter | Hedgehog Hollow | Sliders Branch | Headwaters downstream to mouth |
| Potter | Herring Hollow | Oswayo Creek | Headwaters downstream to mouth |
| Potter | Hi Foster Hollow | Jamison Run | Headwaters downstream to mouth |
| Potter | Hogback Hollow | Wingerter Run | Headwaters downstream to mouth |
| Potter | Hollenback Hollow | Sperl Hollow | Headwaters downstream to mouth |
| Potter | Hoppe Hollow | Little Kettle Creek | Headwaters downstream to mouth |
| Potter | Hopper House Hollow | West Branch Pine Creek | Headwaters downstream to mouth |
| Potter | Hults Hollow | Crippen Run | Headwaters downstream to mouth |
| Potter | Hungry Hollow | Cross Fork | Headwaters downstream to mouth |
| Potter | Hunter Hollow | East Fork Sinnemahoning Creek | Headwaters downstream to mouth |
| Potter | Ives Hollow | Wenzel Hollow | Headwaters downstream to mouth |
| Potter | Jacob Hollow | Lyman Run | Headwaters downstream to mouth |
| Potter | Johnson Hollow | Pine Creek | Headwaters downstream to mouth |
| Potter | Jordan Hollow | East Fork Sinnemahoning Creek | Headwaters downstream to mouth |
| Potter | Jordan Hollow | Little Lyman Run | Headwaters downstream to mouth |
| Potter | Jordan Hollow | Sartwell Creek | Headwaters downstream to mouth |
| Potter | Judson Hollow | Genesee Forks | Headwaters downstream to mouth |
| Potter | Keeney Hollow | Kettle Creek | Headwaters downstream to mouth |
| Potter | Kilbourne Hollow | Pine Creek | Headwaters downstream to mouth |
| Potter | King Smith Hollow | Kettle Creek | Headwaters downstream to mouth |
| Potter | Knickerbocker Hollow | Big Moores Run | Headwaters downstream to mouth |
| Potter | Knickerbocker Hollow | Windfall Run | Headwaters downstream to mouth |
| Potter | Knowlton Hollow | Allegheny River | Headwaters downstream to mouth |
| Potter | Kohler Hollow | Allegheny River | Headwaters downstream to mouth |
| Potter | Lawson Hollow | Oswayo Creek | Headwaters downstream to mouth |
| Potter | Left Stony Hollow | Little Kettle Creek | Headwaters downstream to mouth |
| Potter | Lehman Hollow | Genesee Forks | Headwaters downstream to mouth |
| Potter | Leman Hollow | Sartwell Creek | Headwaters downstream to mouth |
| Potter | Lent Hollow | Allegheny River | Headwaters downstream to mouth |
| Potter | Lick Hollow | Windfall Run | Headwaters downstream to mouth |
| Potter | Little Burdick Hollow | Hammersley Fork | Headwaters downstream to mouth |
| Potter | Little Carlson Hollow | Little Portage Creek | Headwaters downstream to mouth |
| Potter | Long Hollow | East Fork Sinnemahoning Creek | Headwaters downstream to mouth |
| Potter | Louis Main Hollow | Crippen Run | Headwaters downstream to mouth |
| Potter | Lower Dry Hollow | West Branch Pine Creek | Headwaters downstream to mouth |
| Potter | Lower Vag Hollow | East Fork Sinnemahoning Creek | Headwaters downstream to mouth |
| Potter | Main Lot Hollow | West Branch Pine Creek | Headwaters downstream to mouth |
| Potter | Martin Hollow | Pine Creek | Headwaters downstream to mouth |
| Potter | McCarlin Hollow | Genesee Forks | Headwaters downstream to mouth |

| 0000 | 6350 |
|------|------|
|------|------|

| COUNTY | STREAM NAME | TRIBUTARY TO | SECTION LIMITS |
|--------|---------------------|-----------------------------------|--------------------------------|
| Potter | McConnell Hollow | Bell Branch | Headwaters downstream to mouth |
| Potter | McConnell Hollow | Bell Branch | Headwaters downstream to mouth |
| Potter | McLaughlin Hollow | Laninger Creek | Headwaters downstream to mouth |
| Potter | Meeker Hollow | Pine Creek | Headwaters downstream to mouth |
| Potter | Mill Hollow | Pine Creek | Headwaters downstream to mouth |
| Potter | Mink Hollow | Windfall Run | Headwaters downstream to mouth |
| Potter | Mosch Hollow | Germania Branch | Headwaters downstream to mouth |
| Potter | Mud Hollow | Little Kettle Creek | Headwaters downstream to mouth |
| Potter | Mud Lick Hollow | Prouty Run | Headwaters downstream to mouth |
| Potter | Mud Lick Hollow | Windfall Run | Headwaters downstream to mouth |
| Potter | Nelson Hollow | Nelson Branch | Headwaters downstream to mouth |
| Potter | Nichols Hollow | Card Creek | Headwaters downstream to mouth |
| Potter | Niles Hollow | Allegheny River | Headwaters downstream to mouth |
| Potter | North Hollow | Mill Creek | Headwaters downstream to mouth |
| Potter | Osgood Hollow | West Branch | Headwaters downstream to mouth |
| | 0 | Pine Creek | |
| Potter | Palmatier Hollow | Splash Dam Hollow | Headwaters downstream to mouth |
| Potter | Parker Hollow | Cross Fork | Headwaters downstream to mouth |
| Potter | Pigeon Hollow | Allegheny River | Headwaters downstream to mouth |
| Potter | Pine Tree Hollow | Kettle Creek | Headwaters downstream to mouth |
| Potter | Pipe Line Hollow | Kettle Creek | Headwaters downstream to mouth |
| Potter | Pipe Line Hollow | Little Indian Run | Headwaters downstream to mouth |
| Potter | Planing Mill Hollow | Allegheny Portage Creek | Headwaters downstream to mouth |
| Potter | Poplar Hollow | Spring Brook | Headwaters downstream to mouth |
| Potter | Powder Horn Hollow | South Woods Branch | Headwaters downstream to mouth |
| Potter | Pritchard Hollow | Kettle Creek | Headwaters downstream to mouth |
| Potter | Prosser Hollow | Allegheny River | Headwaters downstream to mouth |
| Potter | Pump Station Hollow | Allegheny River | Headwaters downstream to mouth |
| Potter | Railroad Hollow | Left Branch Big Nelson Run | Headwaters downstream to mouth |
| Potter | Rebel Hollow | Kettle Creek | Headwaters downstream to mouth |
| Potter | Reese Hollow | Jones Run | Headwaters downstream to mouth |
| Potter | Reese Hollow | Sliders Branch | Headwaters downstream to mouth |
| Potter | Reese Hollow | Little Kettle Creek | Headwaters downstream to mouth |
| Potter | Reese Hollow | Allegheny River | Headwaters downstream to mouth |
| Potter | Rhinehimmer Hollow | Little Kettle Creek | Headwaters downstream to mouth |
| Potter | Rhulo Hollow | Cross Fork | Headwaters downstream to mouth |
| Potter | Right Stony Hollow | Little Kettle Creek | Headwaters downstream to mouth |
| Potter | Ripple Hollow | Little Portage Creek | Headwaters downstream to mouth |
| Potter | Rixford Hollow | Kettle Creek | Headwaters downstream to mouth |
| Potter | Road Hollow | Little Bailey Run | Headwaters downstream to mouth |
| Potter | Road Hollow | Hammersley Fork | Headwaters downstream to mouth |
| Potter | Robin Hollow | Windfall Run | Headwaters downstream to mouth |
| Potter | Schoolhouse Hollow | First Fork Sinnemahoning Creek | Headwaters downstream to mouth |
| Potter | Schoolhouse Hollow | West Branch Pine Creek | Headwaters downstream to mouth |
| Potter | Schoolhouse Hollow | Francis Branch Slate Run | Headwaters downstream to mouth |
| | | | |

PENNSYLVANIA BULLETIN, VOL. 33, NO. 51, DECEMBER 20, 2003

| COUNTY | STREAM NAME | TRIBUTARY TO | SECTION LIMITS |
|--------|-----------------------|--------------------------------------|--------------------------|
| Potter | Scott Hollow | Phoenix Run | Headwaters downstream to |
| Potter | Shaar Hollow | Sliders Branch | Headwaters downstream to |
| Potter | Shang Hollow | Nelson Branch | Headwaters downstream to |
| Potter | Slaughterhouse Hollow | West Branch Pine Creek | Headwaters downstream to |
| Potter | Slide Hollow | Lower Dry Hollow | Headwaters downstream to |
| Potter | Smith Hollow | Allegheny River | Headwaters downstream to |
| Potter | South Hollow | Mill Creek | Headwaters downstream to |
| Potter | Sperl Hollow | Clara Creek | Headwaters downstream to |
| Potter | Splash Dam Hollow | Lyman Run | Headwaters downstream to |
| Potter | Sprague Hollow | South Branch Little Portage Creek | Headwaters downstream to |
| Potter | Stepping Stone Hollow | Elk Lick Run | Headwaters downstream to |
| Potter | Stone Hollow | Stonylick Run | Headwaters downstream to |
| Potter | Straight Hollow | Oswayo Creek | Headwaters downstream to |
| Potter | Straley Hollow | Bach Hollow | Headwaters downstream to |
| Potter | Swartz Hollow | Lehman Hollow | Headwaters downstream to |
| Potter | Tinsmith Hollow | Kettle Creek | Headwaters downstream to |
| Potter | Tobe Hollow | Windfall Run | Headwaters downstream to |
| Potter | Toles Hollow | Earl Hollow | Headwaters downstream to |
| Potter | Tom Cabin Hollow | Pine Creek | Headwaters downstream to |
| Potter | Toombs Hollow | Allegheny River | Headwaters downstream to |
| Potter | Traplog Hollow | Little Kettle Creek | Headwaters downstream to |
| Potter | Tub Hollow | Bergstresser Hollow | Headwaters downstream to |
| Potter | Tubbs Hollow | Genesee Forks | Headwaters downstream to |
| Potter | Turkeypath Hollow | Elevenmile Creek | Headwaters downstream to |
| Potter | Tyler Hollow | Clara Creek | Headwaters downstream to |
| Potter | Upper Dry Hollow | West Branch Pine Creek | Headwaters downstream to |
| Potter | Upper Vag Hollow | Lower Vag Hollow | Headwaters downstream to |
| Potter | Wambold Hollow | Allegheny River | Headwaters downstream to |
| Potter | Warpath Hollow | Kettle Creek | Headwaters downstream to |
| Potter | Water Tank Hollow | Upper Dry Hollow | Headwaters downstream to |
| Potter | Waterfalls Hollow | Little Indian Run | Headwaters downstream to |
| Potter | Wenzel Hollow | Lyman Run | Headwaters downstream to |
| Potter | Wenzel Hollow | Little Kettle Creek | Headwaters downstream to |
| Potter | Wheaton Hollow | Pine Creek | Headwaters downstream to |
| Potter | White Choplin Hollow | Fishing Creek | Headwaters downstream to |
| Potter | Wiemer Hollow | Sartwell Creek | Headwaters downstream to |
| Potter | Williams Hollow | Kettle Creek | Headwaters downstream to |
| Potter | Wokeley Hollow | Bradley Run | Headwaters downstream to |
| Potter | Wykoff Hollow | Kettle Creek | Headwaters downstream to |
| Potter | Yaudes Hollow | Yochum Run | Headwaters downstream to |
| Potter | Yeager Hollow | Hoppe Hollow | Headwaters downstream to |
| Potter | Zeorb Hollow | Wenzel Hollow | Headwaters downstream to |
| Potter | Bailey Run | First Fork Sinnemahoning Creek | Headwaters downstream to |
| Potter | Baker Creek | Allegheny River | Headwaters downstream to |
| Potter | Barn Brook | Pine Creek | Headwaters downstream to |
| | | | |

o mouth o mouth o mouth o mouth

o mouth o mouth o mouth o mouth o mouth o mouth

o mouth o mouth o mouth o mouth o mouth o mouth o mouth o mouth o mouth o mouth o mouth o mouth o mouth o mouth o mouth o mouth

o mouth o mouth o mouth o mouth o mouth o mouth o mouth o mouth o mouth o mouth o mouth o mouth o mouth o mouth o mouth o mouth o mouth

o mouth o mouth

| COUNTY | STREAM NAME | TRIBUTARY TO | SECTION LIMITS |
|--------|------------------------------|-----------------------------------|--------------------------------|
| Potter | Bear Creek | Sartwell Creek | Headwaters downstream to mouth |
| Potter | Beech Flats Run | West Branch Pine Creek | Headwaters downstream to mouth |
| Potter | Beech Run | First Fork Sinnemahoning Creek | Headwaters downstream to mouth |
| Potter | Bell Branch | Nelson Branch | Headwaters downstream to mouth |
| Potter | Berge Run | First Fork Sinnemahoning Creek | Headwaters downstream to mouth |
| Potter | Big Moores Run | First Fork Sinnemahoning Creek | Headwaters downstream to mouth |
| Potter | Big Run | Cross Fork | Headwaters downstream to mouth |
| Potter | Big Spring Branch | Lebo Run | Headwaters downstream to mouth |
| Potter | Big Trestle Run | Lebo Run | Headwaters downstream to mouth |
| Potter | Big Widger | Fay Hollow | Headwaters downstream to mouth |
| Potter | Birch Run | East Fork Sinnemahoning Creek | Headwaters downstream to mouth |
| Potter | Boedler Branch | Germania Branch | Headwaters downstream to mouth |
| Potter | Bolich Run | Cross Fork | Headwaters downstream to mouth |
| Potter | Boone Run | Cross Fork | Headwaters downstream to mouth |
| Potter | Bradley Run | Clara Creek | Headwaters downstream to mouth |
| Potter | Buckseller Run | Pine Creek | Headwaters downstream to mouth |
| Potter | Bunnell Run | Hammersley Fork | Headwaters downstream to mouth |
| Potter | Cabin Run | Pine Creek | Headwaters downstream to mouth |
| Potter | California Creek | Genesee Forks | Headwaters downstream to mouth |
| Potter | Camp Run | East Fork Sinnemahoning Creek | Headwaters downstream to mouth |
| Potter | Card Creek | Allegheny River | Headwaters downstream to mouth |
| Potter | Cherry Run | Kettle Creek | Headwaters downstream to mouth |
| Potter | Cherry Run | Cross Fork | Headwaters downstream to mouth |
| Potter | Clara Creek | Oswayo Creek | Headwaters downstream to mouth |
| Potter | Commissioner Run | Ninemile Run | Headwaters downstream to mouth |
| Potter | Coon Chastain Run | Elm Flat Run | Headwaters downstream to mouth |
| Potter | Cow Run | Hammersley Fork | Headwaters downstream to mouth |
| Potter | Crippen Run | West Branch Pine Creek | Headwaters downstream to mouth |
| Potter | Cross Fork | Kettle Creek | Headwaters downstream to mouth |
| Potter | Darling Run | Road Hollow | Headwaters downstream to mouth |
| Potter | Deering Run | Prouty Run | Headwaters downstream to mouth |
| Potter | Dingman Run | Allegheny River | Headwaters downstream to mouth |
| Potter | Dodge Run | Phoenix Run | Headwaters downstream to mouth |
| Potter | Dry Run | South Woods Branch | Headwaters downstream to mouth |
| Potter | Dry Run | Jamison Run | Headwaters downstream to mouth |
| Potter | Dry Run | Ninemile Run | Headwaters downstream to mouth |
| Potter | Dry Run | Genesee Forks | Headwaters downstream to mouth |
| Potter | Dry Run | Trout Run | Headwaters downstream to mouth |
| Potter | Dwight Creek | Allegheny River | Headwaters downstream to mouth |
| Potter | Dyer Branch | County Line Branch | Headwaters downstream to mouth |
| Potter | Dyke Run | Cross Fork | Headwaters downstream to mouth |
| Potter | East Branch Fishing Creek | Fishing Creek | Headwaters downstream to mouth |

| COUNTY | STREAM NAME | TRIBUTARY TO | SECTION LIMITS |
|--------|----------------------------------|-----------------------------------|--------------------------------|
| Potter | East Fork Sinnemahoning Creek | First Fork Sinnemahoning Creek | Headwaters downstream to mouth |
| Potter | Elevenmile Creek | Oswayo Creek | Headwaters downstream to mouth |
| Potter | Elk Lick Run | First Fork Sinnemahoning Creek | Headwaters downstream to mouth |
| Potter | Elk Lick Run | Cross Fork | Headwaters downstream to mouth |
| Potter | Elm Flat Run | Allegheny River | Headwaters downstream to mouth |
| Potter | Face Run | Kettle Creek | Headwaters downstream to mouth |
| Potter | Fishing Creek | Allegheny River | Headwaters downstream to mouth |
| Potter | Fisk Hollow Run | Fishing Creek | Headwaters downstream to mouth |
| Potter | Freeman Run | First Fork Sinnemahoning Creek | Headwaters downstream to mouth |
| Potter | Genesee Forks | Pine Creek | Headwaters downstream to mouth |
| Potter | Genesee River | | Headwaters downstream to mouth |
| Potter | Germania Branch | Kettle Creek | Headwaters downstream to mouth |
| Potter | Gravel Lick Run | First Fork Sinnemahoning Creek | Headwaters downstream to mouth |
| Potter | Gravel Lick Run | East Fork Sinnemahoning Creek | Headwaters downstream to mouth |
| Potter | Gravel Lick Run | Cross Fork | Headwaters downstream to mouth |
| Potter | Hemlock Hollow Run | Brizzee Hollow | Headwaters downstream to mouth |
| Potter | Heth Run | South Woods Branch | Headwaters downstream to mouth |
| Potter | Hopper Run | Kettle Creek | Headwaters downstream to mouth |
| Potter | Indian Run | West Branch Pine Creek | Headwaters downstream to mouth |
| Potter | Indian Run | Kettle Creek | Headwaters downstream to mouth |
| Potter | Irish Settlement Brook | West Branch Genesee River | Headwaters downstream to mouth |
| Potter | Jackson Lick Run | East Fork Sinnemahoning Creek | Headwaters downstream to mouth |
| Potter | Jamison Run | East Fork Sinnemahoning Creek | Headwaters downstream to mouth |
| Potter | Johnson Brook | Pine Creek | Headwaters downstream to mouth |
| Potter | Jones Run | Pine Creek | Headwaters downstream to mouth |
| Potter | Kavanaugh Run | Trout Brook | Headwaters downstream to mouth |
| Potter | Kortz Run | Germania Branch | Headwaters downstream to mouth |
| Potter | Laninger Creek | Allegheny River | Headwaters downstream to mouth |
| Potter | Laurel Run | Phoenix Run | Headwaters downstream to mouth |
| Potter | Lechler Branch | Long Run | Headwaters downstream to mouth |
| Potter | Left Branch Big Nelson Run | Big Nelson Run | Headwaters downstream to mouth |
| Potter | Left Branch Lushbaugh Run | Lushbaugh Run | Headwaters downstream to mouth |
| Potter | Lehman Run | Allegheny River | Headwaters downstream to mouth |
| Potter | Lieb Run | Kettle Creek | Headwaters downstream to mouth |
| Potter | Little Bailey Run | Bailey Run | Headwaters downstream to mouth |
| Potter | Little Indian Run | Little Kettle Creek | Headwaters downstream to mouth |
| Potter | Little Joe Run | East Fork Sinnemahoning Creek | Headwaters downstream to mouth |
| Potter | Little Kettle Creek | Kettle Creek | Headwaters downstream to mouth |
| Potter | Little Lyman Run | Cross Fork | Headwaters downstream to mouth |

| 6354 |
|------|
|------|

| COUNTY | STREAM NAME | | SECTION LIMITS |
|-------------------------|--------------------------------|---------------------------------------|------------------------------------|
| <i>COUNTY</i> Potter | Little Moores Run | <i>TRIBUTARY TO</i> Big Moores Run | Headwaters downstream to mouth |
| Potter | Little Phoenix Run | Phoenix Run | Headwaters downstream to mouth |
| Potter | Little Widger | Fay Hollow | Headwaters downstream to mouth |
| Potter | Long Run | Kettle Creek | Headwaters downstream to mouth |
| Potter | Long Run | Pine Creek | Headwaters downstream to mouth |
| Potter | Ludington Run | Genesee River | Headwaters downstream to mouth |
| Potter | Lyman Creek | Mill Creek | Headwaters downstream to mouth |
| Potter | Lyman Run | West Branch | Headwaters downstream to mouth |
| | · | Pine Creek | |
| Potter | Mahon Run | First Fork Sinnemahoning Creek | Headwaters downstream to mouth |
| Potter | Marvin Run | East Fork Sinnemahoning Creek | Headwaters downstream to mouth |
| Potter | Middle Branch Genesee River | Genesee River | From Farm Pond downstream to Mouth |
| Potter | Mill Creek | Allegheny River | Headwaters downstream to mouth |
| Potter | Miller Run | Little Kettle Creek | Headwaters downstream to mouth |
| Potter | Mud Lick Run | East Fork Sinnemahoning Creek | Headwaters downstream to mouth |
| Potter | Nelson Branch | Hammersley Fork | Headwaters downstream to mouth |
| Potter | Nelson Run | Mill Creek | Headwaters downstream to mouth |
| Potter | Ninemile Run | Pine Creek | Headwaters downstream to mouth |
| Potter | Ole Bull Run | Kettle Creek | Headwaters downstream to mouth |
| Potter | Peet Brook | Allegheny River | Headwaters downstream to mouth |
| Potter | Pigs Ear Branch | Lebo Run | Headwaters downstream to mouth |
| Potter | Pine Hill Run | Jamison Run | Headwaters downstream to mouth |
| Potter | Pine Island Run | First Fork Sinnemahoning Creek | Headwaters downstream to mouth |
| Potter | Pine Run | South Woods Branch | Headwaters downstream to mouth |
| Potter | Poges Hole Run | Right Branch Lushbaugh Run | Headwaters downstream to mouth |
| Potter | Prouty Run | First Fork Sinnemahoning Creek | Headwaters downstream to mouth |
| Potter | Reed Run | Allegheny River | Headwaters downstream to mouth |
| Potter | Right Branch Bailey Run | Bailey Run | Headwaters downstream to mouth |
| Potter | Right Branch Lushbaugh Run | Lushbaugh Run | Headwaters downstream to mouth |
| Potter | Right Branch Wetmore Run | Wetmore Run | Headwaters downstream to mouth |
| Potter | Right Fork Reed Run | Reed Run | Headwaters downstream to mouth |
| Potter | Road Branch Wild Boy Run | Wild Boy Run | Headwaters downstream to mouth |
| Potter | Rock Run | Lyman Run | Headwaters downstream to mouth |
| Potter | Sawmill Run | Kettle Creek | Headwaters downstream to mouth |
| Potter | Schoolhouse Run | East Fork Sinnemahoning Creek | Headwaters downstream to mouth |
| Potter | Schoolhouse Run | First Fork Sinnemahoning Creek | Headwaters downstream to mouth |
| Potter | Shaytown Branch | Bell Run | Headwaters downstream to mouth |
| Potter | Sherwood Run | Allegheny River | Headwaters downstream to mouth |
| | | | |

| COUNTY | STREAM NAME | TRIBUTARY TO | SECTION LIMITS |
|--------|--------------------------------------|-----------------------------------|--------------------------------|
| Potter | Short Run | Cross Fork | Headwaters downstream to mouth |
| Potter | Silver Run | Kettle Creek | Headwaters downstream to mouth |
| Potter | Sliders Branch | Kettle Creek | Headwaters downstream to mouth |
| Potter | South Branch Little Portage Creek | Little Portage Creek | Headwaters downstream to mouth |
| Potter | South Branch Oswayo Creek | Oswayo Creek | Headwaters downstream to mouth |
| Potter | South Woods Branch | First Fork Sinnemahoning Creek | Headwaters downstream to mouth |
| Potter | Spring Brook | Left Branch Young Womans Creek | Headwaters downstream to mouth |
| Potter | Steer Run | Allegheny River | Headwaters downstream to mouth |
| Potter | Stony Lick Run | East Fork Sinnemahoning Creek | Headwaters downstream to mouth |
| Potter | Stony Run | East Fork Sinnemahoning Creek | Headwaters downstream to mouth |
| Potter | Stonylick Run | Phoenix Run | Headwaters downstream to mouth |
| Potter | Straight Run | Germania Branch | Headwaters downstream to mouth |
| Potter | Sugar Bush Run | West Branch Pine Creek | Headwaters downstream to mouth |
| Potter | Sunken Branch | West Branch Pine Creek | Headwaters downstream to mouth |
| Potter | Thunder Run | Johnson Brook | Headwaters downstream to mouth |
| Potter | Topeka Creek | Oswayo Creek | Headwaters downstream to mouth |
| Potter | Town Run | Allegheny River | Headwaters downstream to mouth |
| Potter | Trout Brook | Allegheny River | Headwaters downstream to mouth |
| Potter | Trout Run | Mill Creek | Headwaters downstream to mouth |
| Potter | Twin Sisters Hollows Run | Hammersley Fork | Headwaters downstream to mouth |
| Potter | West Branch Dingman Run | Dingman Run | Headwaters downstream to mouth |
| Potter | West Branch Freeman Run | Freeman Run | Headwaters downstream to mouth |
| Potter | West Branch Genesee River | Genesee River | Headwaters downstream to mouth |
| Potter | West Branch Pine Creek | Pine Creek | Headwaters downstream to mouth |
| Potter | West Branch Whitney Creek | Whitney Creek | Headwaters downstream to mouth |
| Potter | West Darian Run | First Fork Sinnemahoning Creek | Headwaters downstream to mouth |
| Potter | Wetmore Run | West Branch Pine Creek | Headwaters downstream to mouth |
| Potter | Whiting Creek | Brown Hollow | Headwaters downstream to mouth |
| Potter | Whitman Branch | Lebo Run | Headwaters downstream to mouth |
| Potter | Whitney Creek | South Branch Oswayo Creek | Headwaters downstream to mouth |
| Potter | Wild Boy Run | East Fork Sinnemahoning Creek | Headwaters downstream to mouth |
| Potter | Williams Run | East Fork Sinnemahoning Creek | Headwaters downstream to mouth |
| Potter | Windfall Run | Cross Fork | Headwaters downstream to mouth |
| Potter | Wingerter Run | Cross Fork | Headwaters downstream to mouth |

| 6356 |
|------|
|------|

| COUNTY | CTDEAM NAME | | |
|-------------------------|-----------------------------------|--|---|
| <i>COUNTY</i> Potter | STREAM NAME Woodcock Creek | <i>TRIBUTARY TO</i> Allegheny River | SECTION LIMITS Headwaters downstream to mouth |
| Potter | Yochum Run | Cross Fork | Headwaters downstream to mouth |
| Schuylkill | Negro Hollow | Messers Run | Headwaters downstream to mouth |
| Schuylkill | Baird Run | Fishing Creek | Headwaters downstream to mouth |
| Schuylkill | Bear Creek | Schuylkill River | Headwaters downstream to mouth |
| Schuylkill | Bear Hole Run | Swatara Creek | Headwaters downstream to mouth |
| Schuylkill | Beaver Creek | Cold Run | Headwaters downstream to mouth |
| Schuylkill | Black Creek | Swatara Creek | Dam at the farthest downstream reservoir |
| · | | | downstream to Mouth |
| Schuylkill | Cold Run | Little Schuylkill River | Headwaters downstream to mouth |
| Schuylkill | Cold Run | North Mahanoy Creek | Headwaters downstream to mouth |
| Schuylkill | Cold Run | UNT Cold Run | Headwaters downstream to mouth |
| Schuylkill | Crooked Run | Catawissa Creek | Headwaters downstream to mouth |
| Schuylkill | Dark Run | Catawissa Creek | Headwaters downstream to mouth |
| Schuylkill | Davis Run | Catawissa Creek | Headwaters downstream to mouth |
| Schuylkill | Dehaas Run | Fishing Creek | Headwaters downstream to mouth |
| Schuylkill | Evening Branch | Mill Creek | Headwaters downstream to mouth |
| Schuylkill | Fishing Creek | Mill Creek | Headwaters downstream to mouth |
| Schuylkill | Indian Run | West Branch Schuylkill River | Headwaters downstream to mouth |
| Schuylkill | Indian Run | Little Schuylkill River | Headwaters downstream to mouth |
| Schuylkill | Little Catawissa Creek | Catawissa Creek | Headwaters downstream to T-435 |
| Schuylkill | Little Crooked Run | Tomhicken Creek | Headwaters downstream to mouth |
| Schuylkill | Little Mahanoy Creek | Mahanoy Creek | Headwaters downstream to mouth |
| Schuylkill | Little Schuylkill River | Schuylkill River | Pine Ck downstream to Panther Ck.; Cold Run downstream to Indian Run. |
| Schuylkill | Locust Creek | Little Schuylkill River | Headwaters downstream to mouth |
| Schuylkill | Lofty Creek | Little Schuylkill River | Headwaters downstream to mouth |
| Schuylkill | Lower Little Swatara Creek Unt | Lower Little Swatara Creek | Headwaters downstream to mouth |
| Schuylkill | Lower Little Swatara Creek Unt | Lower Little Swatara Creek | Headwaters downstream to mouth |
| Schuylkill | Messers Run | Catawissa Creek | Headwaters downstream to mouth |
| Schuylkill | Muddy Branch | West West Branch Schuylkill River | Headwaters downstream to mouth |
| Schuylkill | Owl Creek | Little Schuylkill River | Headwaters downstream to mouth |
| Schuylkill | Pine Creek | Schuylkill River | Headwaters downstream to T726 bdg. |
| Schuylkill | Pine Creek | Little Schuylkill River | Headwaters downstream to mouth |
| Schuylkill | Pine Creek | Mahantango Creek | Headwaters downstream T-474 |
| Schuylkill | Pole Run | North Mahanoy Creek | Headwaters downstream to mouth |
| Schuylkill | Raccoon Creek | Tomhicken Creek | Headwaters downstream to mouth |
| Schuylkill | Rattling Run | Little Schuylkill River | Headwaters downstream to mouth |
| Schuylkill | Rattling Run | Catawissa Creek | Headwaters downstream to mouth |
| Schuylkill | Schaefer Creek | West West Branch Schuylkill River | Headwaters downstream to mouth |
| Schuylkill | Silver Creek | Schuylkill River | Headwaters downstream to Silver Ck. Rs. |
| Schuylkill | Stony Creek | Schuylkill River | Headwaters downstream to mouth |
| Schuylkill | Swope Valley Run | Swatara Creek | Headwaters downstream to mouth |
| Schuylkill | Tomhicken Creek | Catawissa Creek | Headwaters downstream to mouth |
| Schuylkill | Trexler Run | Little Catawissa Creek | Headwaters downstream to mouth |
| | | | |

| COUNTY | STREAM NAME | TRIBUTARY TO | SECTION LIMITS |
|------------|---------------------------------------|----------------------------------|--|
| Schuylkill | Tumbling Run | Schuylkill River | Headwaters downstream to mouth |
| Schuylkill | Unt Indian Run | Indian Run | Headwaters downstream to mouth |
| Schuylkill | Unt Schuylkill R Ltl (by SGL pond) | Little Schuylkill River | Headwaters downstream to mouth |
| Schuylkill | Unt Schuylkill R Ltl (W Penn) | Little Schuylkill River | Headwaters downstream to mouth |
| Schuylkill | Waste House Run | Mahanoy Creek | Headwaters downstream to mouth |
| Schuylkill | West Branch Fishing Creek | Fishing Creek | Headwaters downstream to mouth |
| Schuylkill | West Branch Schuylkill River | Schuylkill River | Mine trib (Oak Hill Bore Holes) in Duncott downstream to mouth |
| Schuylkill | West West Branch Schuylkill River | West Branch Schuylkill River | Headwaters downstream to mouth |
| Snyder | Beaver Creek | Middle Creek | Headwaters downstream to mouth |
| Snyder | Bull Run | Swift Run | Headwaters downstream to mouth |
| Snyder | Kern Run | Middle Creek | Headwaters downstream to mouth |
| Snyder | Kreb Gap Run | Middle Creek | Headwaters downstream to mouth |
| Snyder | Luphers Run | Kern Run | Headwaters downstream to mouth |
| Snyder | Mitchell Run | Beaver Creek | Headwaters downstream to mouth |
| Snyder | Moyers Mill Run | North Branch Middle Creek | Headwaters downstream to mouth |
| Snyder | North Branch Mahantango Creek | Mahantango Creek | Headwaters downstream to SR3005 |
| Snyder | Penns Creek | Susquehanna River | Headwaters downstream to Henstep Run. |
| Snyder | South Branch Middle Creek | Middle Creek | Headwaters downstream to McClure. |
| Snyder | Swift Run | North Branch Middle Creek | Headwaters downstream to mouth |
| Snyder | Ulsh Gap Run | Middle Creek | Headwaters downstream to T552 Bridge. |
| Snyder | Wetzel Run | Kern Run | Headwaters downstream to mouth |
| Somerset | Coke Oven Hollow | Laurel Hill Creek | Headwaters downstream to mouth |
| Somerset | Flugey Hollow | Sandy Run | Headwaters downstream to mouth |
| Somerset | Heckman Hollow | North Fork Bens Creek | Headwaters downstream to mouth |
| Somerset | Allen Creek | Laurel Hill Creek | Headwaters downstream to mouth |
| Somerset | Allwine Creek | North Fork Bens Creek | Headwaters downstream to mouth |
| Somerset | Beaverdam Run | Laurel Run | Headwaters downstream to mouth |
| Somerset | Blue Hole Creek | Fall Creek | Headwaters downstream to mouth |
| Somerset | Breastwork Run | Raystown Branch Juniata River | Headwaters downstream to mouth |
| Somerset | Bruck Run | Shaffers Run | Headwaters downstream to mouth |
| Somerset | Christner Run | Whites Creek | Headwaters downstream to mouth |
| Somerset | Clear Run | Laurel Hill Creek | Headwaters downstream to mouth |
| Somerset | Clear Shade Creek | Shade Creek | Headwaters downstream to mouth |
| Somerset | Coal Run | Beaverdam Run | Headwaters downstream to mouth |
| Somerset | Cole Run | Blue Hole Creek | Headwaters downstream to mouth |
| Somerset | Cove Run | McClintock Run | Headwaters downstream to mouth |
| Somerset | Cub Run | Clear Shade Creek | Headwaters downstream to mouth |
| Somerset | Enos Run | Whites Creek | Headwaters downstream to mouth |
| Somerset | Fall Creek | Laurel Hill Creek | Headwaters downstream to mouth |

6358

COUNTY Somerset Sullivan Sullivan Sullivan Sullivan Sullivan Sullivan Sullivan Sullivan Sullivan Sullivan

Sullivan

Sullivan

STREAM NAME Flat Run Garys Run Glade Run Grove Run Gum Run Harbaugh Run **Higgins Run** Isers Run Jones Mill Run Kooser Run Laurel Run Lick Run McClintock Run Mill Creek Moore Run North Branch Jennings Run North Fork Bens Creek Pine Run Pinev Run Riffle Run Roaring Run Sandy Run Shafer Run Shaffers Run Shoemaker Run Town Line Run Unnamed Tributary Unnamed Tributary Unt Beaverdam Creek Vought Run Whites Creek Wills Run Zehner Run Drv Hollow Bearwallow Run Big Run **Big Run** Birch Creek Black Creek Bloody Run Brunnerdale Run Bully Run Cape Run Cherry Run Deep Hollow Run

TRIBUTARY TO

Roaring Run Blue Hole Creek McClintock Run **Stonycreek River Roaring Run** Sandy Run Quemahoning Creek Town Line Run Laurel Hill Creek Laurel Hill Creek Wills Creek **Casselman River Casselman River** Bens Creek Shafer Run Jennings Run

Bens Creek

Roaring Run Clear Shade Creek North Fork Bens Creek **Quemahoning Creek** Laurel Hill Creek Laurel Hill Creek Wills Creek **Gladdens Run Casselman River Piney Run** Jones Mill Run **Beaverdam Creek Isers Run Casselman River** Breastwork Run Whites Creek Muncy Creek Shingle Mill Run Loyalsock Creek Muncy Creek Loyalsock Creek Little Loyalsock Creek West Branch **Fishing Creek Ogdonia** Creek **Big Run** Loyalsock Creek Muncy Creek Muncy Creek

SECTION LIMITS

Headwaters downstream to mouth Headwaters downstream to mouth

Headwaters downstream to mouth

Headwaters downstream to mouth Headwaters downstream to mouth Headwaters downstream to mouth

Headwaters downstream to mouth Headwaters downstream to mouth Headwaters downstream to mouth Headwaters downstream to mouth Headwaters downstream to mouth Headwaters downstream to mouth Headwaters downstream to mouth Headwaters downstream to mouth Headwaters downstream to mouth Headwaters downstream to mouth Headwaters downstream to mouth Headwaters downstream to mouth Headwaters downstream to mouth Headwaters downstream to mouth Headwaters downstream to mouth Headwaters downstream to mouth Headwaters downstream to mouth Mildred to mouth

Headwaters downstream to mouth Headwaters downstream to mouth

Headwaters downstream to mouth Headwaters downstream to mouth Headwaters downstream to mouth Headwaters downstream to mouth

| COLUMN | | | |
|----------|-----------------------------|------------------------------|--------------------------------|
| COUNTY | STREAM NAME | TRIBUTARY TO | SECTION LIMITS |
| Sullivan | Double Run | Loyalsock Creek | Headwaters downstream to mouth |
| Sullivan | Dry Run | Hoagland Branch | Headwaters downstream to mouth |
| Sullivan | Dry Run | Loyalsock Creek | Headwaters downstream to mouth |
| Sullivan | East Branch Mill Creek | Mill Creek | Headwaters downstream to mouth |
| Sullivan | Elk Creek | Loyalsock Creek | Headwaters downstream to mouth |
| Sullivan | Elklick Run | Muncy Creek | Headwaters downstream to mouth |
| Sullivan | Fall Run | Hoagland Branch | Headwaters downstream to mouth |
| Sullivan | Falls Run | Ogdonia Creek | Headwaters downstream to mouth |
| Sullivan | Glass Creek | Loyalsock Creek | Headwaters downstream to mouth |
| Sullivan | Heberly Run | East Branch Fishing Creek | Headwaters downstream to mouth |
| Sullivan | Hemlock Run | West Branch Fishing Creek | Headwaters downstream to mouth |
| Sullivan | Hoagland Branch | Elk Creek | Headwaters downstream to mouth |
| Sullivan | Hog Run | Elk Run | Headwaters downstream to mouth |
| Sullivan | Ketchum Run | Loyalsock Creek | Headwaters downstream to mouth |
| Sullivan | Kettle Creek | Ogdonia Creek | Headwaters downstream to mouth |
| Sullivan | Kings Creek | Elk Creek | Headwaters downstream to mouth |
| Sullivan | Laurel Run | West Branch Fishing Creek | Headwaters downstream to mouth |
| Sullivan | Level Branch | Lick Creek | Headwaters downstream to mouth |
| Sullivan | Lick Creek | Little Loyalsock Creek | Headwaters downstream to mouth |
| Sullivan | Little Swamp Run | Swamp Run | Headwaters downstream to mouth |
| Sullivan | Long Brook | Muncy Creek | Headwaters downstream to mouth |
| Sullivan | Lopez Pond Branch | Muncy Creek | Headwaters downstream to mouth |
| Sullivan | Mackeys Run | Outlet, The | Headwaters downstream to mouth |
| Sullivan | Middle Branch Mill Creek | Mill Creek | Headwaters downstream to mouth |
| Sullivan | Mill Creek | Loyalsock Creek | Sand Run to the mouth. |
| Sullivan | Mill Creek | Lick Creek | Headwaters downstream to mouth |
| Sullivan | Mill Creek | Loyalsock Creek | Headwaters downstream to mouth |
| Sullivan | Mosey Run | Big Run | Headwaters downstream to mouth |
| Sullivan | Ogdonia Creek | Loyalsock Creek | Headwaters downstream to mouth |
| Sullivan | Outlet, The | Bully Run | Headwaters downstream to mouth |
| Sullivan | Painter Run | West Branch Fishing Creek | Headwaters downstream to mouth |
| Sullivan | Peters Creek | Muncy Creek | Headwaters downstream to mouth |
| Sullivan | Pine Run | Ogdonia Creek | Headwaters downstream to mouth |
| Sullivan | Pole Bridge Run | Loyalsock Creek | Headwaters downstream to mouth |
| Sullivan | Porter Creek | Hoagland Branch | Headwaters downstream to mouth |
| Sullivan | Rock Run | Muncy Creek | Headwaters downstream to mouth |
| Sullivan | Rusty Run | Shanerburg Run | Headwaters downstream to mouth |
| Sullivan | Scar Run | Loyalsock Creek | Headwaters downstream to mouth |
| Sullivan | Shanerburg Run | Loyalsock Creek | Headwaters downstream to mouth |
| Sullivan | Shingle Mill Run | West Branch Fishing Creek | Headwaters downstream to mouth |
| Sullivan | Slab Run | Loyalsock Creek | Headwaters downstream to mouth |
| Sullivan | Slip Run | West Branch Fishing Creek | Headwaters downstream to mouth |
| | | | |

| COUNTY | STREAM NAME | TRIBUTARY TO | SECTION LIMITS |
|-------------|----------------------------------|-------------------------------------|--|
| Sullivan | Slip Run | Muncy Creek | Headwaters downstream to mouth |
| Sullivan | South Branch | Muncy Creek | Headwaters downstream to mouth |
| Buillyull | Rock Run | maney oreek | reduvaters downstream to mouth |
| Sullivan | Stony Run | Loyalsock Creek | Headwaters downstream to mouth |
| Sullivan | Streby Run | Lick Creek | Headwaters downstream to mouth |
| Sullivan | Swamp Run | Hoagland Branch | Headwaters downstream to mouth |
| Sullivan | Swanks Run | West Branch Fishing Creek | Headwaters downstream to mouth |
| Sullivan | Tamarack Run | Loyalsock Creek | Headwaters downstream to mouth |
| Sullivan | Trout Run | Muncy Creek | Headwaters downstream to mouth |
| Sullivan | Tublick Run | Muncy Creek | Headwaters downstream to mouth |
| Sullivan | UNT (RM 2.2) | Painter Run | Headwaters downstream to mouth |
| Sullivan | Weed Creek | Hoagland Branch | Headwaters downstream to mouth |
| Sullivan | West Branch Mill Creek | Mill Creek | Headwaters downstream to mouth |
| Sullivan | Wolf Run | North Branch Mehoopany Creek | Headwaters downstream to mouth |
| Susquehanna | Tinker Hollow | Little Creek | Headwaters downstream to mouth |
| Susquehanna | Apalachin Creek | Susquehanna River | Headwaters downstream to mouth |
| Susquehanna | Baldwin Creek | North Branch Wyalusing Creek | Headwaters downstream to mouth |
| Susquehanna | Bell Creek | Tunkhannock Creek | Headwaters downstream to mouth |
| Susquehanna | Butler Creek | Nine Partners Creek | Headwaters downstream to Gibson Creek |
| Susquehanna | Cork Hill Creek | Apalachin Creek | PA-NY line downstream to Apalachin Creek |
| Susquehanna | Deacon Brook | Mitchell Creek | Headwaters downstream to mouth |
| Susquehanna | Deep Hollow | Brook North Branch Hemlock Creek | Headwaters downstream to mouth |
| Susquehanna | Dundaff Creek | East Branch Tunkhannock Creek | Headwaters downstream to mouth |
| Susquehanna | East Branch Hemlock Creek | Hemlock Creek | Headwaters downstream to mouth |
| Susquehanna | East Branch Lackawanna River | Lackawanna River | Mud Pond downstream to mouth |
| Susquehanna | East Branch Tunkhannock Creek | Tunkhannock Creek | SR374 downstream to T-944 |
| Susquehanna | Fall Brook | Silver Creek | Headwaters downstream to Fisks Mills |
| Susquehanna | Gaylord Creek | North Branch Wyalusing Creek | Headwaters downstream to Brad-Susq county line |
| Susquehanna | Gibson Creek | Butler Creek | Headwaters downstream to mouth |
| Susquehanna | Hemlock Creek | Starrucca Creek | Headwaters downstream to mouth |
| Susquehanna | Idlewild Creek | East Branch Tunkhannock Creek | Headwaters downstream to mouth |
| Susquehanna | Little Butler Creek | Butler Creek | Headwaters downstream to mouth |
| Susquehanna | Little Creek | East Branch Tunkhannock Creek | Headwaters downstream to mouth |
| Susquehanna | Little Egypt Creek | Susquehanna River | Headwaters downstream to mouth |
| Susquehanna | McCormick Run | Laurel Lake Creek | Headwaters downstream to mouth |
| Susquehanna | Millard Creek | Tunkhannock Creek | Headwaters downstream to mouth |
| Susquehanna | North Branch Hemlock Creek | Hemlock Creek | Headwaters downstream to mouth |
| Susquehanna | North Branch Meshoppen Creek | Meshoppen Creek | Headwaters downstream to mouth |
| | | | |

TRIBUTARY TO COUNTY STREAM NAME SECTION LIMITS Susquehanna Rock Creek **Tunkhannock Creek** Headwaters downstream to mouth Susquehanna Silver Creek Snake Creek Confluence of Cranberry Run downstream to mouth Susquehanna South Branch Canawacta Creek Headwaters downstream to mouth Canawacta Creek Susquehanna Starrucca Creek Susquehanna River Thompson downstream to Wayne-Susq county line East Branch Susquehanna **Tinker Creek** Headwaters downstream to mouth **Tunkhannock Creek** Susquehanna **Tower Branch Tunkhannock Creek** Headwaters downstream to mouth Susquehanna UNT (Lyons Bk) (RM East Branch Headwaters downstream to mouth 17.0)**Tunkhannock Creek Tunkhannock Creek** Headwaters downstream to mouth Susquehanna UNT (RM 34.24) Lackawanna River Headwaters downstream to mouth Susquehanna West Branch Lackawanna River Susquehanna Wildcat Run Starrucca Creek Headwaters downstream to mouth Tioga Apple Tree Hollow Cushman Branch Headwaters downstream to mouth Slate Run Tioga Kettle Creek Headwaters downstream to mouth **Bailey Hollow** Tioga **Beaver Hollow** Headwaters downstream to mouth Frying Pan Run Tioga Bee Tree Hollow Pine Creek Headwaters downstream to mouth Tioga Benaur Hollow Pine Creek Headwaters downstream to mouth **Pine Creek** Headwaters downstream to mouth Tioga **Benjamin Hollow** Tioga **Big Bridge Hollow Pine Creek** Headwaters downstream to mouth Gormania Branch Headwaters downstream to mouth Tioga **Big Hollow** Elk Run Tioga Birch Hollow Bear Run Headwaters downstream to mouth Boose Hollow Wilson Creek Headwaters downstream to mouth Tioga Brackman Hollow Tioga Apple Tree Hollow Headwaters downstream to mouth Tioga Brill Hollow **Big Run** Headwaters downstream to mouth Tioga Camp Hollow Cushman Branch Headwaters downstream to mouth Slate Run Compound Hollow Asaph Run Headwaters downstream to mouth Tioga Tioga Dam Hollow Cedar Run Headwaters downstream to mouth Dark Hollow Dry Hollow Headwaters downstream to mouth Tioga Tioga **Dead Horse Hollow** Mill Run Headwaters downstream to mouth Tioga **Deadman Hollow** Painter Run Headwaters downstream to mouth Deer Lick Hollow Lick Run Headwaters downstream to mouth Tioga Elk Run Headwaters downstream to mouth Tioga **Dewey Hollow Dillon Hollow Pine Creek** Headwaters downstream to mouth Tioga Tioga Dixon Hollow **Buck Run** Headwaters downstream to mouth Tioga Dry Hollow **Kettle Creek** Headwaters downstream to mouth Farmer Shanty Hollow Cushman Branch Headwaters downstream to mouth Tioga Slate Run **Filmore Hollow** Tioga Buck Run Headwaters downstream to mouth Frost Hollow Headwaters downstream to mouth Tioga **Tioga River** Frying Pan Hollow Left Asaph Run Headwaters downstream to mouth Tioga Tioga Gas Well Hollow **Cushman Branch** Headwaters downstream to mouth Slate Run Gleason Hollow Cedar Run Headwaters downstream to mouth Tioga Good Spring Hollow **Pine Creek** Headwaters downstream to mouth Tioga Tioga Goodall Hollow Asaph Run Headwaters downstream to mouth

| COUNTY | STREAM NAME | TRIBUTARY TO | SECTION LIMITS |
|--------|------------------------|-----------------------------|--|
| Tioga | Grim Hollow | Gormania Branch Elk Run | Headwaters downstream to mouth |
| Tioga | Hamilton Hollow | Cedar Run | Headwaters downstream to mouth |
| Tioga | Herrington Hollow | Pine Creek | Headwaters downstream to mouth |
| Tioga | Hoadley Hollow | Asaph Run | Headwaters downstream to mouth |
| Tioga | Indian Bill Hollow | Frying Pan Run | Headwaters downstream to mouth |
| Tioga | Jenkins Hollow | Frying Pan Run | Headwaters downstream to mouth |
| Tioga | John Smith Hollow | Elk Run | Headwaters downstream to mouth |
| Tioga | Kinney Hollow | Marsh Creek | Headwaters downstream to mouth |
| Tioga | Kramer Hollow | Francis Branch Slate Run | Headwaters downstream to mouth |
| Tioga | Left Frying Pan Hollow | Frying Pan Hollow | Headwaters downstream to mouth |
| Tioga | Love Hollow | Dixie Run | Headwaters downstream to mouth |
| Tioga | Madison Hollow | Elk Run | Headwaters downstream to mouth |
| Tioga | Madison Hollow | Lick Run | Headwaters downstream to mouth |
| Tioga | Maple Hollow | Billings Branch | Headwaters downstream to mouth |
| Tioga | Maynard Hollow | Gormania Branch Elk Run | Headwaters downstream to mouth |
| Tioga | McCracken Hollow | Elk Run | Headwaters downstream to mouth |
| Tioga | Mitchell Hollow | Elk Run | Headwaters downstream to mouth |
| Tioga | Parker Hollow | Kettle Creek | Headwaters downstream to mouth |
| Tioga | Randall Hollow | Francis Branch Slate Run | Headwaters downstream to mouth |
| Tioga | Schanbacher Hollow | Pine Creek | Headwaters downstream to mouth |
| Tioga | Schoonover Hollow | Elk Run | Headwaters downstream to mouth |
| Tioga | Scotch Pine Hollow | Asaph Run | Headwaters downstream to mouth |
| Tioga | Shin Hollow | Pine Creek | Headwaters downstream to mouth |
| Tioga | Skunk Hollow | Dixie Run | Headwaters downstream to mouth |
| Tioga | Slide Island Draft | Cedar Run | Headwaters downstream to mouth |
| Tioga | Straitz Hollow | Elk Run | Headwaters downstream to mouth |
| Tioga | Swope Hollow | Big Hollow | Headwaters downstream to mouth |
| Tioga | Thompson Hollow | Elk Run | Headwaters downstream to mouth |
| Tioga | Walker Hollow | Left Straight Run | Headwaters downstream to mouth |
| Tioga | Water Trough Hollow | Elk Run | Headwaters downstream to mouth |
| Tioga | Water Trough Hollow | Kettle Creek | Headwaters downstream to mouth |
| Tioga | Whitney Hollow | Lick Run | Headwaters downstream to mouth |
| Tioga | Wildcat Hollow | Left Straight Run | Headwaters downstream to mouth |
| Tioga | Winnie Hollow | Bear Run | Headwaters downstream to mouth |
| Tioga | Woodruff Hollow | Pine Creek | Headwaters downstream to mouth |
| Tioga | Asaph Run | Marsh Creek | Headwaters downstream to mouth |
| Tioga | Babb Creek | Pine Creek | Benchmark 1698 upstream of Sand Run to Lick Creek. |
| Tioga | Babylon Run | Gormania Branch Elk Run | Headwaters downstream to mouth |
| Tioga | Baker Branch | Left Asaph Run | Headwaters downstream to mouth |
| Tioga | Baldwin Run | Marsh Creek | Headwaters downstream to mouth |
| Tioga | Bear Run | Tioga River | Headwaters downstream to mouth |
| Tioga | Bear Run | Pine Creek | Headwaters downstream to mouth |
| Tioga | Bear Run | Cushman Branch Slate Run | Headwaters downstream to mouth |

| COUNTY | STREAM NAME | TRIBUTARY TO | SECTION LIMITS |
|--------|--------------------------------|--------------------------|--------------------------------|
| Tioga | Bear Wallow Branch | Right Asaph Run | Headwaters downstream to mouth |
| Tioga | Bellman Run | Johnson Creek | Headwaters downstream to mouth |
| Tioga | Bend Gully Run | Long Run | Headwaters downstream to mouth |
| Tioga | Big Run | Pine Creek | Headwaters downstream to mouth |
| Tioga | Big Spring Brook | Kettle Creek | Headwaters downstream to mouth |
| Tioga | Billings Branch | Kettle Creek | Headwaters downstream to mouth |
| Tioga | Bloody Run | Elk Run | Headwaters downstream to mouth |
| Tioga | Blue Run | Long Run | Headwaters downstream to mouth |
| Tioga | Bohen Run | Pine Creek | Headwaters downstream to mouth |
| Tioga | Brown Run | Stephenhouse Run | Headwaters downstream to mouth |
| Tioga | Buck Run | Cedar Run | Headwaters downstream to mouth |
| Tioga | Burdic Run | Pine Creek | Headwaters downstream to mouth |
| Tioga | Campbells Run | Pine Creek | Headwaters downstream to mouth |
| Tioga | Canada Run | Marsh Creek | Headwaters downstream to mouth |
| Tioga | Carpenter Run | Tioga River | Headwaters downstream to mouth |
| Tioga | Chaffee Run | Elk Run | Headwaters downstream to mouth |
| Tioga | Clay Mine Run | Pine Creek | Headwaters downstream to mouth |
| Tioga | Coon Creek | South Creek | Headwaters downstream to mouth |
| Tioga | Cushman Branch Slate Run | Slate Run | Headwaters downstream to mouth |
| Tioga | Custard Run | Long Run | Headwaters downstream to mouth |
| Tioga | Dantz Run | Marsh Creek | Headwaters downstream to mouth |
| Tioga | Darling Run | Pine Creek | Headwaters downstream to mouth |
| Tioga | Deer Lick Run | Baker Branch | Headwaters downstream to mouth |
| Tioga | Dibble Run | Taylor Run | Headwaters downstream to mouth |
| Tioga | Dixie Run | Babb Creek | Headwaters downstream to mouth |
| Tioga | Dyke Creek | Sand Run | Headwaters downstream to mouth |
| Tioga | East Branch Canada Run | Canada Run | Headwaters downstream to mouth |
| Tioga | East Branch Cedar Run | Cedar Run | Headwaters downstream to mouth |
| Tioga | East Branch Sugar Works Run | Sugar Works Run | Headwaters downstream to mouth |
| Tioga | East Creek Tioga River | Tioga River | Headwaters downstream to mouth |
| Tioga | East Mine Hole Run | Mine Hole Run | Headwaters downstream to mouth |
| Tioga | Elk Run | Tioga River | Headwaters downstream to mouth |
| Tioga | Elk Run | Pine Creek | Headwaters downstream to mouth |
| Tioga | Fahnestock Run | Cedar Run | Headwaters downstream to mouth |
| Tioga | Fall Run | Cedar Run | Headwaters downstream to mouth |
| Tioga | Flower Run | Bellman Run | Headwaters downstream to mouth |
| Tioga | Fourmile Run | Pine Creek | Headwaters downstream to mouth |
| Tioga | Francis Branch Slate Run | Slate Run | Headwaters downstream to mouth |
| Tioga | French Lick Run | Roaring Branch | Headwaters downstream to mouth |
| Tioga | Fry Fork | Dixie Run | Headwaters downstream to mouth |
| Tioga | Frying Pan Run | Cedar Run | Headwaters downstream to mouth |
| Tioga | Gal Run | Long Run | Headwaters downstream to mouth |
| Tioga | Gilbert Run | East Branch Cedar Run | Headwaters downstream to mouth |
| | | | |

6364

| COUNTY | STREAM NAME | TRIBUTARY TO | SECTION LIMITS |
|--------|------------------------------|-----------------------------|--|
| Tioga | Gormania Branch | Elk Run | Headwaters downstream to mouth |
| | Elk Run | | |
| Tioga | Harrison Run | Babb Creek | Headwaters downstream to mouth |
| Tioga | Horse Run | Canada Run | Headwaters downstream to mouth |
| Tioga | Horse Run | Pine Creek | Headwaters downstream to mouth |
| Tioga | Ice Break Run | Pine Creek | Headwaters downstream to mouth |
| Tioga | Jemison Creek | Cowanesque River | Headwaters downstream to T-559 |
| Tioga | Jerry Run | Pine Creek | Headwaters downstream to mouth |
| Tioga | Johnson Creek | Tioga River | Headwaters downstream to mouth |
| Tioga | Left Asaph Run | Asaph Run | Headwaters downstream to mouth |
| Tioga | Left Branch Fourmile Run | Fourmile Run | Headwaters downstream to mouth |
| Tioga | Left Straight Run | Straight Run | Headwaters downstream to mouth |
| Tioga | Lewis Run | Elk Run | Headwaters downstream to mouth |
| Tioga | Lick Creek | Babb Creek | Headwaters downstream to mouth |
| Tioga | Lick Run | Pine Creek | Headwaters downstream to mouth |
| Tioga | Little Fall Creek | Zimmerman Creek | Headwaters downstream to mouth |
| Tioga | Little Fourmile Run | Pine Creek | Headwaters downstream to mouth |
| Tioga | Little Slate Run | Pine Creek | Headwaters downstream to mouth |
| Tioga | Long Branch | Cedar Run | Headwaters downstream to mouth |
| Tioga | Long Run | Bellman Run | Headwaters downstream to mouth |
| Tioga | Long Run | Pine Creek | Headwaters downstream to mouth |
| Tioga | Long Run | Babb Creek | Headwaters downstream to mouth |
| Tioga | Mill Creek | Lycoming Creek | Headwaters downstream to mouth |
| Tioga | Mill Run | Elk Run | Headwaters downstream to mouth |
| Tioga | Mill Run | Pine Creek | Headwaters downstream to mouth |
| Tioga | Mine Hole Run | Cedar Run | Headwaters downstream to mouth |
| Tioga | Nickel Run | Babb Creek | Headwaters downstream to mouth |
| Tioga | O'Connor Branch | Left Branch Fourmile Run | Headwaters downstream to mouth |
| Tioga | Orchard Spring | Rexford Branch | Headwaters downstream to mouth |
| Tioga | Owassee Slide Run | Pine Creek | Headwaters downstream to mouth |
| Tioga | Paint Run | Stony Fork | Headwaters to 600m downstream Rattler Mine I |
| Tioga | Painter Run | Pine Creek | Headwaters downstream to mouth |
| Tioga | Phoenix Run | Pine Creek | Headwaters downstream to mouth |
| Tioga | Pinafore Run | Pine Creek | Headwaters downstream to mouth |
| Tioga | Pine Island Run | Pine Creek | Headwaters downstream to mouth |
| Tioga | Rail Island Run | Pine Creek | Headwaters downstream to mouth |
| Tioga | Rathbone Creek | Tioga River | Headwaters downstream to mouth |
| Tioga | Red Rock Run | Cedar Run | Headwaters downstream to mouth |
| Tioga | Rexford Branch | Fourmile Run | Headwaters downstream to mouth |
| Tioga | Rice Branch | Left Asaph Run | Headwaters downstream to mouth |
| Tioga | Right Asaph Run | Asaph Run | Headwaters downstream to mouth |
| Tioga | Right Branch Fourmile Run | Fourmile Run | Headwaters downstream to mouth |
| Tioga | Right Straight Run | Straight Run | Headwaters downstream to mouth |
| Tioga | Roaring Branch | Lycoming Creek | Little Elk Run to the mouth. |
| Tioga | Roberts Branch | Right Asaph Run | Headwaters downstream to mouth |
| | | | |

Rd.

| COUNTY | STREAM NAME | TRIBUTARY TO | SECTION LIMITS |
|----------------|----------------------------------|---------------------------------|--|
| Tioga | Rocky Run | Francis Branch Slate Run | Headwaters downstream to mouth |
| Tioga | Rundall Creek | Tioga River | Headwaters downstream to mouth |
| Tioga | Sand Run | Right Asaph Run | Headwaters downstream to mouth |
| Tioga | Sand Run | Babb Creek | Headwaters downstream to mouth |
| Tioga | Sand Run | Wilson Creek | Headwaters downstream to mouth |
| Tioga | Sawmill Creek | Johnson Creek | Headwaters downstream to mouth |
| Tioga | South Creek | Tioga River | Headwaters downstream to mouth |
| Tioga | Spinning Wheel Branch | Fahnestock Run | Headwaters downstream to mouth |
| Tioga | Steele Run | Pine Creek | Headwaters downstream to mouth |
| Tioga | Stephenhouse Run | Crooked Creek | Headwaters downstream to mouth |
| Tioga | Stone Quarry Run | Pine Creek | Headwaters downstream to mouth |
| Tioga | Stony Valley Run | Cushman Branch Slate Run | Headwaters downstream to mouth |
| Tioga | Stowell Run | Pine Creek | Headwaters downstream to mouth |
| Tioga | Straight Creek | Pine Creek | Headwaters downstream to mouth |
| Tioga | Straight Run | Marsh Creek | Headwaters downstream to mouth |
| Tioga | Straight Run | Cedar Run | Headwaters downstream to mouth |
| Tioga | Sugar Works Run | Lycoming Creek | Headwaters downstream to mouth |
| Tioga | Taylor Run | Tioga River | Headwaters downstream to mouth |
| Tioga | Three Springs Run | Zimmerman Creek | Headwaters downstream to mouth |
| Tioga | Tioga River | Chemung River | Headwaters to Fall Brook |
| Tioga | Tumbling Run | Pine Creek | Headwaters downstream to mouth |
| Tioga | Tumbling Run | Cedar Run | Headwaters downstream to mouth |
| Tioga | Water Tank Run | Pine Creek | Headwaters downstream to mouth |
| Tioga | Wattles Run | Long Run | Headwaters downstream to mouth |
| Tioga | Webier Creek | Tioga River | Headwaters downstream to mouth |
| Tioga | West Branch Cedar Run | Cedar Run | Headwaters downstream to mouth |
| Tioga | West Mill Creek | Mill Creek | Headwaters downstream to mouth |
| Tioga | West Mine Hole Run | Mine Hole Run | Headwaters downstream to mouth |
| Tioga | Wetmore Run | Elk Run | Headwaters downstream to mouth |
| Union | Cowbell Hollow | White Deer Creek | Headwaters downstream to mouth |
| Union | Slide Hollow | Panther Run | Headwaters downstream to mouth |
| Union | Bartley Run | Spruce Run | Headwaters downstream to mouth |
| Union | Bear Run | Laurel Run | Headwaters downstream to mouth |
| Union | Cherry Run | Penns Creek | Headwaters downstream to mouth |
| Union | Coal Run | North Branch Buffalo Creek | Headwaters downstream to mouth |
| Union | Coral Run | Penns Creek | Headwaters downstream to mouth |
| Union | Fryingpan Gap Run | White Deer Creek | Headwaters downstream to mouth |
| Union | Furnace Run | Penns Creek | Headwaters downstream to mouth |
| Union | Halfway Run | Rapid Run | Headwaters downstream to mouth |
| Union | Henstep Run Kattla Hala Run | Penns Creek White Deer Creek | Headwaters downstream to mouth |
| Union Union | Kettle Hole Run Kurtz Con Run | | Headwaters downstream to mouth |
| Union Union | Kurtz Gap Run | Sand Spring Run Penns Creek | Headwaters downstream to mouth Headwaters downstream to mouth |
| Union Union | Laurel Run Lick Run | Penns Creek Penns Creek | Headwaters downstream to mouth Headwaters downstream to mouth |
| Union | Lick Run | White Deer Creek | Headwaters downstream to mouth Headwaters downstream to mouth |
| OHIOH | LICK IVUII | winte Deel Cleek | i icauwalei 5 uuwiisti eaili tu illuutii |

| COUNTY | STREAM NAME | TRIBUTARY TO | SECTION LIMITS |
|---------|-------------------------------|----------------------------------|--|
| Union | Little Buffalo Creek | Buffalo Creek | T442 bridge downstream to second bridge on SR 1006 |
| Union | Little Weikert Run | Weikert Run | Headwaters downstream to mouth |
| Union | Mile Run | White Deer Cr. | Headwaters downstream to mouth |
| Union | North Branch Buffalo Creek | Buffalo Creek | Headwaters downstream to mouth |
| Union | Panther Run | North Branch Buffalo Creek | Headwaters downstream to mouth |
| Union | Rapid Run | Buffalo Creek | Headwaters downstream to mouth |
| Union | Sand Spring Run | White Deer Creek | Headwaters downstream to mouth |
| Union | Sheesley Run | Laurel Run | Headwaters downstream to mouth |
| Union | Spring Creek | White Deer Hole Creek | Headwaters to T464 (Mill Rd). |
| Union | Spruce Run | Buffalo Creek | Headwaters to Spruce Reservoir. |
| Union | Weikert Run | Penns Creek | Headwaters downstream to mouth |
| Union | White Deer Creek | West Branch Susquehanna River | Headwaters to White Deer Dam. |
| Union | White Deer Hole Creek | West Branch Susquehanna River | Headwaters to State Forest Boundary. |
| Venango | Allender Run | Pithole Creek | Headwaters downstream to mouth |
| Venango | Bear Run | Pine Run | Headwaters downstream to mouth |
| Venango | Beatty Run | Sugar Creek | Headwaters downstream to mouth |
| Venango | Brannon Run | Allegheny River | Headwaters downstream to mouth |
| Venango | Browns Run | East Sandy Creek | Headwaters downstream to mouth |
| Venango | Bullion Run | Scrubgrass Creek | Headwaters downstream to mouth |
| Venango | Cherry Run | Oil Creek | Headwaters downstream to mouth |
| Venango | Cherrytree Run | Oil Creek | Headwaters downstream to mouth |
| Venango | Dennison Run | Allegheny River | Headwaters downstream to mouth |
| Venango | East Branch Sugar Creek | Sugar Creek | Headwaters downstream to mouth |
| Venango | East Sandy Creek | Allegheny River | Headwaters downstream to mouth |
| Venango | Halls Run | East Sandy Creek | Headwaters downstream to mouth |
| Venango | Hemlock Creek | Allegheny River | Headwaters downstream to mouth |
| Venango | Horse Creek | Allegheny River | Headwaters downstream to mouth |
| Venango | Kane Run | Cherrytree Run | Headwaters downstream to mouth |
| Venango | Knights Run | Norway Run | Headwaters downstream to mouth |
| Venango | Korb Run | Hemlock Creek | Headwaters downstream to mouth |
| Venango | Little Sandy Creek | Sandy Creek | Headwaters downstream to mouth |
| Venango | Little Scrubgrass Creek | Allegheny River | Headwaters downstream to mouth |
| Venango | Little Sugar Creek | East Branch Sugar Creek | Headwaters downstream to mouth |
| Venango | Lower Twomile Run | Allegheny River | Headwaters downstream to mouth |
| Venango | Lyons Run | South Sandy Creek | Headwaters downstream to mouth |
| Venango | McCauley Run | Beatty Run | Headwaters downstream to mouth |
| Venango | Norway Run | Porcupine Creek | Headwaters downstream to mouth |
| Venango | Pine Run | East Sandy Creek | Headwaters downstream to mouth |
| Venango | Pithole Creek | Allegheny River | Headwaters downstream to mouth |
| Venango | Porcupine Creek | Hemlock Creek | Headwaters downstream to mouth |
| Venango | Prather Creek | Little Sugar Creek | Headwaters downstream to mouth |
| Venango | Read Run | Twomile Run | Headwaters downstream to mouth |
| Venango | Reese Run | Hemlock Creek | Headwaters downstream to mouth |

COUNTY STREAM NAME TRIBUTARY TO SECTION LIMITS Venango Sage Run **Allegheny River** Headwaters downstream to mouth Venango Schoolhouse Run **Pithole Creek** Headwaters downstream to mouth Venango Simonds Run **Pithole Creek** Headwaters downstream to mouth Venango Slate Run Horse Creek Headwaters downstream to mouth South Sandy Creek Sandy Creek Headwaters downstream to mouth Venango Sugar Creek French Creek Headwaters downstream to conf E Br Sugar Ck at Venango Cooperstown Tarkiln Run Venango East Sandy Creek Headwaters downstream to mouth Venango **Twomile Run Allegheny River** Headwaters downstream to mouth Unnamed Trib Headwaters downstream to mouth Venango Williams Run Unnamed Tributary South Sandy Creek Headwaters downstream to mouth Venango Headwaters downstream to mouth Venango UNT Allegheny R **Allegheny River** Headwaters downstream to mouth Venango UNT Beatty Run Beatty Run Venango UNT Little East Sandy Little East Sandy Creek Headwaters downstream to mouth Creek UNT Sandy Creek Sandy Creek Headwaters downstream to mouth Venango UNT Sulphur Run Headwaters downstream to mouth Venango Sulphur Run Warden Run Sugar Creek Headwaters downstream to mouth Venango Venango West Branch Sugar Creek Headwaters downstream to mouth Sugar Creek Venango West Branch **Twomile Run** Headwaters downstream to mouth Twomile Run Venango West Pithole Creek **Pithole Creek** Headwaters downstream to mouth Whann Run **Allegheny River** Headwaters downstream to mouth Venango Venango Wolf Branch Horse Creek Headwaters downstream to mouth Woodcock Run **Pithole Creek** Venango Headwaters downstream to mouth Wykle Run Headwaters downstream to mouth Venango **Cherrytree Run** Warren Beers Hollow Queen Creek Headwaters downstream to mouth Warren Dark Hollow Headwaters downstream to mouth Queen Creek Warren Priest Hollow **Akeley Run** Headwaters downstream to mouth Warren Simons Hollow Hatch Run Headwaters downstream to mouth Warren Akeley Run **Conewango Creek** Headwaters downstream to mouth Warren Arnot Run West Branch Headwaters downstream to mouth **Tionesta Creek** Warren Bent Run **Allegheny River** Headwaters downstream to mouth Warren **Big Buckhorn Run** Perry Magee Run Headwaters downstream to mouth Warren **Billies Run** Headwaters downstream to mouth Allegheny River **Brokenstraw Creek** Warren Blue Eye Run Headwaters downstream to mouth Warren Brothwell Run Sugar Run Headwaters downstream to mouth Warren Browns Run **Allegheny River** Headwaters downstream to mouth Warren Camp Run East Hickory Creek Headwaters downstream to mouth Warren Headwaters downstream to mouth Campbell Creek Pine Creek Warren Headwaters downstream to mouth Campbell Run Kinzua Creek Warren Carr Brook Allegheny River Headwaters downstream to mouth Warren Charley Run **Allegheny River** Headwaters downstream to mouth Warren Cherry Run South Branch Headwaters downstream to mouth **Tionesta Creek** Warren Clark Run **Allegheny River** Headwaters downstream to mouth Coalbed Run Warren Queen Creek Headwaters downstream to mouth Warren Cochener Run **Tidioute Creek** Headwaters downstream to mouth

| COUNTY | STREAM NAME | TRIBUTARY TO | SECTION LIMITS |
|--------|-------------------------------|--------------------------------|--|
| Warren | Conklin Run | West Branch Tionesta Creek | Headwaters downstream to mouth |
| Warren | Coon Run | Middle Hickory Creek | Headwaters downstream to mouth |
| Warren | Cornplanter Run | Allegheny River | Headwaters downstream to mouth |
| Warren | County Line Run | Twomile Run | Headwaters downstream to mouth |
| Warren | Davis Run | West Branch Tionesta Creek | Headwaters downstream to mouth |
| Warren | Deer Lick Run | Twomile Run | Headwaters downstream to mouth |
| Warren | Dewdrop Run | Kinzua Creek | Headwaters downstream to mouth |
| Warren | Dodge Run | West Branch Tionesta Creek | Headwaters downstream to mouth |
| Warren | Double Run | Thompson Run | Headwaters downstream to mouth |
| Warren | Duck Eddy Run | Tionesta Creek | Headwaters downstream to mouth |
| Warren | Dunderdale Creek | Caldwell Creek | Headwaters downstream to mouth |
| Warren | Dunham Run | Pine Creek | Headwaters downstream to mouth |
| Warren | Dutchman Run | Browns Run | Headwaters downstream to mouth |
| Warren | East Branch Spring Creek | Spring Creek | Headwaters downstream to mouth |
| Warren | East Branch Tionesta Creek | South Branch Tionesta Creek | Headwaters downstream to mouth |
| Warren | Elkhorn Run | West Branch Tionesta Creek | Headwaters downstream to mouth |
| Warren | Farnsworth Branch | West Branch Tionesta Creek | Headwaters downstream to mouth |
| Warren | Fishburn Run | State Line Run | Headwaters downstream to mouth |
| Warren | Flat Run | Fourmile Run | Headwaters downstream to mouth |
| Warren | Fluent Run | Browns Run | Headwaters downstream to mouth |
| Warren | Fourmile Run | West Branch Tionesta Creek | Headwaters downstream to mouth |
| Warren | Fuellhart Run | Tidioute Creek | Headwaters downstream to mouth |
| Warren | George Run | Tidioute Creek | Headwaters downstream to mouth |
| Warren | Gilmore Run | Tidioute Creek | Headwaters downstream to mouth |
| Warren | Golby Run | Pine Creek | Headwaters downstream to mouth |
| Warren | Grunder Run | Allegheny River | Headwaters downstream to mouth |
| Warren | Hare Creek | Brokenstraw Creek | New York Stateline downstream to Rt 6 Bridge |
| Warren | Hatch Run | Conewango Creek | Headwaters downstream to mouth |
| Warren | Hedgehog Run | Allegheny River | Headwaters downstream to mouth |
| Warren | Hemlock Run | Allegheny River | Headwaters downstream to mouth |
| Warren | Hodge Run | Allegheny River | Headwaters downstream to mouth |
| Warren | Hook Run | Browns Run | Headwaters downstream to mouth |
| Warren | Hooks Brook | Allegheny River | Headwaters downstream to mouth |
| Warren | Jacks Run | East Hickory Creek | Headwaters downstream to mouth |
| Warren | Jackson Run | Allegheny River | Headwaters downstream to mouth |
| Warren | Jaybuck Run | East Hickory Creek | Headwaters downstream to mouth |
| Warren | Johnnycake Run | Allegheny River | Headwaters downstream to mouth |
| Warren | Jones Run | Tidioute Creek | Headwaters downstream to mouth |
| Warren | Kinzua Creek | Allegheny River | Headwaters downstream to mouth |
| Warren | Lacey Run | Arnot Run | Headwaters downstream to mouth |
| Warren | Lamb Run | West Hickory Creek | Headwaters downstream to mouth |
| Warren | Little Arnot Run | Arnot Run | Headwaters downstream to mouth |
| | | | |

| COUNTY | STREAM NAME | TRIBUTARY TO | SECTION LIMITS |
|--------|---------------------------------|--------------------------------|--------------------------------|
| Warren | Martin Run | West Hickory Creek | Headwaters downstream to mouth |
| Warren | Martin Run | South Branch Tionesta Creek | Headwaters downstream to mouth |
| Warren | Mead Run | West Branch Tionesta Creek | Headwaters downstream to mouth |
| Warren | Mead Run | Tionesta Creek | Headwaters downstream to mouth |
| Warren | Messenger Run | Tionesta Creek | Headwaters downstream to mouth |
| Warren | Middle Branch Caldwell Creek | West Branch Caldwell Creek | Headwaters downstream to mouth |
| Warren | Middle Hickory Creek | East Hickory Creek | Headwaters downstream to mouth |
| Warren | Mix Run | Wildcat Run | Headwaters downstream to mouth |
| Warren | Morrison Run | Browns Run | Headwaters downstream to mouth |
| Warren | North Branch | Fourmile Run | Headwaters downstream to mouth |
| Warren | North Branch Tracy Run | Tracy Run | Headwaters downstream to mouth |
| Warren | North Fork Sixmile Run | Sixmile Run | Headwaters downstream to mouth |
| Warren | Ott Run | Allegheny River | Headwaters downstream to mouth |
| Warren | Otter Branch | Farnsworth Branch | Headwaters downstream to mouth |
| Warren | Pedler Run | Tidioute Creek | Headwaters downstream to mouth |
| Warren | Pell Run | Tionesta Creek | Headwaters downstream to mouth |
| Warren | Perry Magee Run | Allegheny River | Headwaters downstream to mouth |
| Warren | Phillips Run | Twomile Run | Headwaters downstream to mouth |
| Warren | Pigeon Run | East Branch Tionesta Creek | Headwaters downstream to mouth |
| Warren | Piney Run | Queen Creek | Headwaters downstream to mouth |
| Warren | Possum Run | Dutchman Run | Headwaters downstream to mouth |
| Warren | Reynolds Run | Akeley Run | Headwaters downstream to mouth |
| Warren | Rock Hollow Run | Tidioute Creek | Headwaters downstream to mouth |
| Warren | Rock Run | Tionesta Creek | Headwaters downstream to mouth |
| Warren | Roystone Run | Twomile Run | Headwaters downstream to mouth |
| Warren | Shaw Run | West Branch Tionesta Creek | Headwaters downstream to mouth |
| Warren | Sill Run | Allegheny River | Headwaters downstream to mouth |
| Warren | Sixmile Run | West Branch Tionesta Creek | Headwaters downstream to mouth |
| Warren | Slater Run | Allegheny River | Headwaters downstream to mouth |
| Warren | Slater Run | Wildcat Run | Headwaters downstream to mouth |
| Warren | South Branch State Line Run | State Line Run | Headwaters downstream to mouth |
| Warren | South Branch Tionesta Creek | Tionesta Creek | Headwaters downstream to mouth |
| Warren | South Slater Run | Slater Run | Headwaters downstream to mouth |
| Warren | Spring Creek | Brokenstraw Creek | Headwaters downstream to mouth |
| Warren | Stony Hollow Run | Caldwell Creek | Headwaters downstream to mouth |
| Warren | Sulphur Spring Run | Akeley Run | Headwaters downstream to mouth |
| Warren | Thompson Run | Allegheny River | Headwaters downstream to mouth |
| Warren | Three Bridge Run | West Branch Caldwell Creek | Headwaters downstream to mouth |
| Warren | Tidioute Creek | Allegheny River | Headwaters downstream to mouth |

| COLINITI | | | |
|----------|--------------------------------|------------------------------------|---|
| COUNTY | STREAM NAME | TRIBUTARY TO | SECTION LIMITS |
| Warren | Tom Run | West Branch Tionesta Creek | Headwaters downstream to mouth |
| Warren | Tracy Run | Allegheny River | Headwaters downstream to mouth |
| Warren | Trout Run | Elkhorn Run | Headwaters downstream to mouth |
| Warren | Twomile Run | West Branch Tionesta Creek | Headwaters downstream to mouth |
| Warren | West Branch Caldwell Creek | Caldwell Creek | Headwaters downstream to mouth |
| Warren | West Branch Tionesta Creek | Tionesta Creek | Headwaters downstream to slackwaters of Chapman Lake |
| Warren | Whitney Run | Spring Creek | Headwaters downstream to mouth |
| Warren | Widdlefield Run | Akeley Run | Headwaters downstream to mouth |
| Warren | Wildcat Run | West Branch Tionesta Creek | Headwaters downstream to mouth |
| Warren | Wolcott Run | Akeley Run | Headwaters downstream to mouth |
| Warren | Wolf Run | Kinzua Creek | Headwaters downstream to mouth |
| Warren | Wolf Run | Sixmile Run | Headwaters downstream to mouth |
| Wayne | Cat Hollow | Sherman Creek | Headwaters downstream to mouth |
| Wayne | Horse Hollow | Balls Creek | Headwaters downstream to mouth |
| Wayne | Alder Marsh Brook | Rose Pond Branch | Headwaters downstream to mouth |
| Wayne | Ariel Creek | Wallenpaupack Creek | Headwaters downstream to mouth |
| Wayne | Balls Creek | West Branch Delaware River | Headwaters downstream to mouth |
| Wayne | Beaverdam Creek | Delaware River | Headwaters downstream to mouth |
| Wayne | Big Brook | Dyberry Creek | Headwaters downstream to mouth |
| Wayne | Butternut Creek | West Branch Wallenpaupack Creek | Headwaters downstream to mouth |
| Wayne | Carley Brook | Lackawaxen River | Headwaters downstream to mouth |
| Wayne | Cramer Creek | West Branch Dyberry Creek | Headwaters downstream to mouth |
| Wayne | East Branch Dyberry Creek | Dyberry Creek | Headwaters downstream to mouth |
| Wayne | Falls Creek | Shehawken Creek | Headwaters downstream to mouth |
| Wayne | Faulkner Brook | West Branch Delaware River | Headwaters downstream to mouth |
| Wayne | Headley Brook | Van Auken Creek | Headwaters downstream to mouth |
| Wayne | Hiawatha Creek | Balls Creek | Headwaters downstream to mouth |
| Wayne | Hollister Creek | Delaware River | Headwaters downstream to mouth |
| Wayne | Johnson Creek | West Branch Lackawaxen River | Headwaters downstream to mouth |
| Wayne | Manny Run | Wallenpaupack Creek | Headwaters downstream to mouth |
| Wayne | Merrigan Creek | Shadigee Creek | Headwaters downstream to mouth |
| Wayne | Middle Branch Dyberry Creek | West Branch Dyberry Creek | Headwaters downstream to mouth |
| Wayne | Mill Creek | Wallenpaupack Creek | Headwaters downstream to mouth |
| Wayne | Moss Hollow Creek | West Branch Wallenpaupack Creek | Headwaters downstream to mouth |
| Wayne | Nevin Creek | Mill Creek | Headwaters downstream to mouth |
| Wayne | Potter Creek | Wilcox Creek | Headwaters downstream to mouth |
| Wayne | Purdy Creek | Wallenpaupack Creek | Headwaters downstream to mouth |
| Wayne | Rock Port Creek | Wallenpaupack Creek | Headwaters downstream to mouth |

| COUNTY | STREAM NAME | TRIBUTARY TO | SECTION LIMITS |
|--------------|------------------------------------|------------------------------------|--|
| Wayne | Rose Pond Branch | East Branch Dyberry Creek | Headwaters downstream to mouth |
| Wayne | Seeley Brook | Wallenpaupack Creek | Headwaters downstream to mouth |
| Wayne | Shadigee Creek | Starrucca Creek | Headwaters downstream to mouth |
| Wayne | Shehawken Creek | West Branch Delaware River | Headwaters downstream to mouth |
| Wayne | Sherman Creek | West Branch Delaware River | Headwaters downstream to mouth |
| Wayne | Spinner Brook | Wallenpaupack Creek | Headwaters downstream to mouth |
| Wayne | Star Creek | Balls Creek | Headwaters downstream to mouth |
| Wayne | Starboard Creek | Sherman Creek | Headwaters downstream to mouth |
| Wayne | Stevens Creek | Wilcox Creek | Headwaters downstream to mouth |
| Wayne | Stiles Creek | East Branch Dyberry Creek | Headwaters downstream to mouth |
| Wayne | Stockport Creek | Delaware River | Headwaters downstream to mouth |
| Wayne | Swan Creek | Wallenpaupack Creek | Headwaters downstream to mouth |
| Wayne | Tarbox Brook | Balls Creek | Headwaters downstream to mouth |
| Wayne | Uban Creek | West Branch Wallenpaupack Creek | Headwaters downstream to mouth |
| Wayne | UNT (RM 35.46) | Lackawanna River | Headwaters downstream to mouth |
| Wayne | Van Auken Creek | West Branch Lackawaxen River | Headwaters downstream to mouth |
| Wayne | Wallenpaupack Creek | Lackawaxen River | Headwaters upstream to Lk Wallenpaupack Dam |
| Wayne | Webster Creek | Stevens Creek | Headwaters downstream to mouth |
| Wayne | West Branch Delaware River | Delaware River | Headwaters downstream to mouth |
| Wayne | West Branch Dyberry Creek | Dyberry Creek | Headwaters downstream to mouth |
| Wayne | West Branch Lackawaxen River | Lackawaxen River | Prompton Res inlet upstream to Belmont Lake outlet |
| Wayne | West Branch Wallenpaupack Creek | Wallenpaupack Creek | Headwaters downstream to mouth |
| Wayne | Wilcox Creek | West Branch Wallenpaupack Creek | Headwaters downstream to mouth |
| Westmoreland | Bear Pond Hollow | Freeman Run | Headwaters downstream to mouth |
| Westmoreland | Bearpen Hollow | Right Fork Mill Creek | Headwaters downstream to mouth |
| Westmoreland | Covode Hollow | Snyders Run | Headwaters downstream to mouth |
| Westmoreland | Dyke Hollow | Freeman Run | Headwaters downstream to mouth |
| Westmoreland | Loves Hollow | Hendricks Creek | Headwaters downstream to mouth |
| Westmoreland | Baldwin Creek | Conemaugh River | Headwaters downstream to mouth |
| Westmoreland | Camp Run | Indian Creek | Headwaters downstream to mouth |
| Westmoreland | Fish Run | Linn Run | Headwaters downstream to mouth |
| Westmoreland | Freeman Run | Tubmill Creek | Headwaters downstream to mouth |
| Westmoreland | Furnace Run | Laughlintown Run | Headwaters downstream to mouth |
| Westmoreland | Grove Run | Linn Run | Headwaters downstream to mouth |
| Westmoreland | Grove Run Spring | Linn Run | Headwaters downstream to mouth |
| Westmoreland | Hannas Run | Mill Creek | Headwaters downstream to mouth |
| Westmoreland | Hendricks Creek | Tubmill Creek | Headwaters downstream to mouth |
| Westmoreland | Hess Run | North Fork Mill Creek | Headwaters downstream to mouth |
| Westmoreland | Hypocrite Creek | Hendricks Creek | Headwaters downstream to mouth |

PENNSYLVANIA BULLETIN, VOL. 33, NO. 51, DECEMBER 20, 2003

6372

COUNTY

Westmoreland Westmoreland STREAM NAME

Laughlintown Run

Loyalhanna Creek

Left Fork

Linn Run

Little Run

Macks Run

Mill Creek

Naugle Run

North Fork

Mill Creek

Poplar Run

Right Fork

Mill Creek

Rock Run

Sawmill Run

Shannon Run

Snyders Run

South Fork

Mill Creek

Trout Run

Tubmill Creek

White Oak Run

Benson Hollow

Douglas Hollow

Farr Hollow

Baker Run

Beaver Run

Billings Mill Brook

Broad Hollow Run

Henry Lott Brook

Hettesheimer Run

Mehoopany Creek

Kasson Brook

Marsh Creek

Mill Creek

Miller Brook

Leonard Creek

Bowman Creek

Burgess Brook

Cider Run

Powdermill Run

Powdermill Run

McCullen Run

Mill Creek

- Westmoreland Westmoreland Westmoreland Westmoreland Westmoreland Westmoreland Westmoreland
- Westmoreland Westmoreland Westmoreland
- Westmoreland Westmoreland Westmoreland Westmoreland Westmoreland
- Westmoreland Westmoreland Wyoming Wyoming

Wyoming

- Wyoming Wyoming Wyoming Wyoming
- Wyoming Wyoming Wyoming Wyoming

Wyoming

- Wyoming Wyoming
- Wyoming
 Wyoming
- Wyoming

Wyoming

Newton Run

TRIBUTARY TO Loyalhanna Creek Mill Creek

Loyalhanna Creek Indian Creek Kiskiminetas River Mill Creek Laughlintown Run Loyalhanna Creek Laughlintown Run Mill Creek

Baldwin Creek Loyalhanna Creek Baldwin Creek Mill Creek

Linn Run Ninemile Run Conemaugh River Hendricks Creek Mill Creek

McGee Run **Conemaugh River Powdermill Run Bowman Creek** North Branch Mehoopany Creek North Branch Mehoopany Creek **Bowman Creek Bowman Creek Tunkhannock Creek** Susquehanna River **Bowman Creek** North Branch Mehoopany Creek **Bowman Creek** Mehoopany Creek **Bowman Creek** Mehoopany Creek **Bowman Creek Bowman Creek** Susquehanna River

Whitelock Creek North Branch Mehoopany Creek Roaring Run

SECTION LIMITS

Headwaters downstream to mouth Headwaters downstream to mouth

Headwaters downstream to mouth Headwaters downstream to mouth Headwaters downstream to Zimmerman Run Headwaters downstream to mouth Headwaters downstream to mouth Headwaters downstream to mouth Headwaters downstream to mouth

Headwaters downstream to mouth Headwaters downstream to mouth Headwaters downstream to mouth Headwaters downstream to mouth

Headwaters downstream to mouth Headwaters downstream to mouth Headwaters downstream to mouth Headwaters downstream to mouth

Headwaters downstream to mouth Headwaters downstream to mouth Headwaters downstream to mouth Headwaters downstream to mouth

Headwaters downstream to mouth

Headwaters downstream to mouth Headwaters downstream to mouth Headwaters downstream to mouth Headwaters downstream to mouth Headwaters downstream to mouth Headwaters downstream to mouth

Headwaters downstream to mouth Headwaters downstream to mouth Headwaters downstream to mouth Headwaters downstream to mouth Headwaters downstream to mouth Splash Dam Pond downstream to North Br. Mehoopany Ck Headwaters downstream to mouth Headwaters downstream to mouth

Headwaters downstream to mouth

| COUNTY | STREAM NAME | TRIBUTARY TO | SECTION LIMITS |
|---------|---------------------------------|-------------------------------|--|
| Wyoming | North Branch Mehoopany Creek | Mehoopany Creek | Headwaters downstream to mouth |
| Wyoming | Opossum Brook | South Brook | Headwaters downstream to mouth |
| Wyoming | Roaring Run | Bowman Creek | Headwaters downstream to mouth |
| Wyoming | Scouten Brook | Mehoopany Creek | Headwaters downstream to mouth |
| Wyoming | Somer Brook | Mehoopany Creek | Headwaters downstream to mouth |
| Wyoming | Sorber Run | Bowman Creek | Headwaters downstream to mouth |
| Wyoming | South Branch Roaring Run | Roaring Run | Headwaters downstream to mouth |
| Wyoming | South Brook | Mehoopany Creek | Headwaters downstream to mouth |
| Wyoming | South Run | Bowman Creek | Headwaters downstream to mouth |
| Wyoming | Stone Run | Bowman Creek | Headwaters downstream to mouth |
| Wyoming | Stony Brook | Mehoopany Creek | Headwaters downstream to mouth |
| Wyoming | Sugar Hollow Creek | Bowman Creek | Headwaters downstream to mouth |
| Wyoming | Sugar Run | Bowman Creek | Headwaters downstream to mouth |
| Wyoming | Tunkhannock Creek | Susquehanna River | Gelatt downstream to Nine Partners Creek |
| Wyoming | Utley Brook | Willow Brook | Headwaters downstream to mouth |
| Wyoming | White Brook | Mehoopany Creek | Headwaters downstream to mouth |
| Wyoming | Whitelock Creek | Susquehanna River | Headwaters downstream to mouth |
| Wyoming | Willow Brook | Tunkhannock Creek | Headwaters downstream to mouth |
| Wyoming | Windfall Run | Baker Run | Headwaters downstream to mouth |
| Wyoming | York Run | Bowman Creek | Headwaters downstream to mouth |
| York | Bald Eagle Creek | Muddy Creek | Headwaters downstream to mouth |
| York | Beaver Creek | Fishing Creek | Headwaters downstream to Red Lion Water Auth dam |
| York | Blymire Hollow Run | East Branch Codorus Creek | T580 to mouth |
| York | Centerville Creek | South Branch Codorus Creek | Pierceville Run to mouth |
| York | Codorus Creek | Susquehanna River | Confluence with W. Br. Codorus downstream to Oil Ck. |
| York | Conewago Creek | Susquehanna River | Headwaters downstream to SR0234 at Arendtsville |
| York | Deer Creek | Susquehanna River | Headwaters downstream to T540 Five Forks Rd. |
| York | East Branch Codorus Creek | South Branch Codorus Creek | Headwaters downstream to 1st UNT downstream county park South boundary |
| York | Fishing Creek | Muddy Creek | Headwaters downstream to mouth |
| York | Fishing Creek Unt | Fishing Creek | Headwaters downstream to mouth |
| York | Furnace Run | Sawmill Run | Headwaters downstream to mouth |
| York | Leibs Creek | South Branch Muddy Creek | Headwaters downstream to mouth |
| York | Michael Run | Susquehanna River | 1st unnamed trib downstream headwaters downstream to mouth |
| York | Neill Run | Fishing Creek | Headwaters downstream to mouth |
| York | Oakland Run | Susquehanna River | Headwaters downstream to mouth |
| York | Orson Run | Muddy Creek | Headwaters downstream to mouth |
| York | Otter Creek | Susquehanna River | T666 Hake Rd downstream to SR 2020 Gumtree Rd. |
| York | Rambo Run | North Branch Muddy Creek | Headwaters downstream to mouth |
| York | Sawmill Run | Susquehanna River | Headwaters downstream to mouth |
| York | Scott Creek | Muddy Creek | Headwaters downstream to mouth |

| COUNTY | STREAM NAME | TRIBUTARY TO | SECTION LIMITS |
|--------|--|-------------------------------|---|
| York | South Branch Codorus Creek | Codorus Creek | Headwaters downstream to T527 Grainery Rd. |
| York | South Branch Muddy Creek | Muddy Creek | Headwaters downstream to mouth |
| York | South Fork Otter Creek | Otter Creek | Headwaters downstream to mouth |
| York | Trout Run | Codorus Creek | Headwaters downstream to mouth |
| York | Unt Beaver Ck | Beaver Creek | Headwaters downstream to mouth |
| York | Unt Codorus Ck S Br (w of Railroad) | South Branch Codorus Creek | Headwaters downstream to mouth |
| York | Unt Rambo Run | Rambo Run | Headwaters downstream to mouth |
| York | Wallace Run | Oakland Run | Headwaters downstream to mouth |
| York | West Branch Codorus Creek | Codorus Creek | Lk. Marburg downstream 0.6 mi. to Codorus Creek |

[Pa.B. Doc. No. 03-2419. Filed for public inspection December 19, 2003, 9:00 a.m.]

Proposed Special Regulation Designations and Redesignations

The Fish and Boat Commission (Commission) has approved guidelines with regard to encouraging public participation on possible changes to the designation of streams, stream sections or lakes for special regulation programs. Under 58 Pa. Code Chapter 65 (relating to special fishing regulations), the Commission designates certain streams, stream sections and lakes as being subject to special fishing regulations. These designations are effective after Commission approval when they are posted at the site and a notice is published in the *Pennsylvania Bulletin*. Under the Commission's guidelines, a notice concerning the proposed designation or redesignation of a stream, stream section or lake under special regulations ordinarily will be published in the *Pennsylvania Bulletin* before the matter is reviewed by the Commissioners.

At the next Commission meeting on January 26 and 27, 2004, the Commission will consider designating or redesignating the following streams, stream sections and lakes as waters subject to special fishing regulations under 58 Pa. Code Chapter 65, effective January 1, 2005:

58 Pa. Code § 65.1. Selective Harvest Program.

The Commission will consider removing the following stream sections from the list of waters regulated and managed under the Selective Harvest Program under 58 Pa. Code § 65.1:

| County | Water on which located | Description |
|---------|-------------------------------------|--|
| Clinton | Young Womans Creek, Right Branch | From State forest property line upstream to Beechwood Trail, a distance of 5.5 miles |
| Potter | Lyman Run | Lyman Run Lake upstream to Splash Dam Hollow, a distance of 4.0 miles |

58 Pa. Code § 65.4b. All-Tackle Selective Harvest Program.

The Commission will consider removing the following stream section from the list of waters regulated and managed under the All-Tackle Selective Harvest Program under 58 Pa. Code § 65.4b:

| County | Water on which located | Description |
|------------|------------------------|--|
| Westmorela | andamp Run | From the headwaters downstream to the mouth, a distance of 4.1 miles |

58 Pa. Code § 65.6. Delayed harvest artificial lures only areas.

The Commission will consider designating the following water as a delayed harvest artificial lures only area to be regulated and managed under 58 Pa. Code § 65.6:

| County Water on which located Descr | ription |
|-------------------------------------|---------|
|-------------------------------------|---------|

Clinton Young Womans Creek From Beechwood Trail downstream to a point 0.75 mile upstream of the confluence with Young Womans Creek, Left Branch, a distance of 5.7 miles

58 Pa. Code § 65.8. Warmwater/coolwater species special conservation waters.

The Commission will consider removing the following lakes from the list of waters regulated and managed as warmwater/coolwater species special conservation waters under 58 Pa. Code § 65.8:

| Water | |
|--------------------|--|
| Colyer Lake | |
| Sugar Lake | |
| Northmoreland Lake | |
| | |

PENNSYLVANIA BULLETIN, VOL. 33, NO. 51, DECEMBER 20, 2003

58 Pa. Code § 65.9. Big bass special regulations.

The Commission will consider designating the following lakes to be regulated and managed under the big bass special regulations and adding them to the list of waters subject to 58 Pa. Code § 65.9:

| County | Water |
|---------------------|--|
| Centre | Colyer Lake |
| Crawford | Sugar Lake |
| Westmoreland | Northmoreland Lake |
| 50 D- C- J- 8 05 10 | Colort Transf Charles d. L. alex Drug draw |

58 Pa. Code § 65.10. Select Trout Stocked Lake Program.

The Commission will consider adding the following lake to the list of waters regulated and managed under the Select Trout Stocked Lake Program under 58 Pa. Code § 65.10:

| County | Water |
|--------------|-----------------|
| Westmoreland | Upper Twin Lake |

58 Pa. Code § 65.11. Panfish enhancement special regulation.

The Commission will consider adding the following lakes to the list of waters to be regulated and managed under the panfish enhancement special regulation under 58 Pa. Code § 65.11:

| County | Water | Species |
|--------------|--------------------|-----------------------------------|
| Centre | Colyer Lake | Sunfish, crappie and yellow perch |
| Westmoreland | Northmoreland Lake | Sunfish and crappie |

58 Pa. Code § 65.13. Wild brook trout enhancement.

The Commission will consider adding the following waters to the list of waters to be regulated and managed under the wild brook trout enhancement regulations under 58 Pa. Code § 65.13:

| County | Water on which located | Description |
|-------------------|--------------------------|--|
| Carbon | Jeans Run | From border of State Game Lands No. 141 upstream on Jeans Run to its headwaters, a distance of 2.5 miles, and all tributaries entering this portion of Jeans Run |
| Forest and Warren | Minister Creek Watershed | Entire watershed, which includes 5.0 miles of Minister Creek and its tributaries |
| Monroe | Kistler Run Watershed | Entire watershed, which includes 3.1 miles of Kistler Run and its tributaries |
| Monroe | Wolf Swamp Run Watershed | Entire watershed, which includes 2.1 miles of Wolf Swamp Run and its tributaries |
| Perry | Shaeffer Run | Tuscarora State Forest upstream on Shaeffer Run to its headwaters, a distance of 4.9 miles, and all tributaries entering this portion of Shaeffer Run |
| Potter | Birch Run Watershed | Entire watershed, which includes 5.3 miles of Birch Run and its tributaries |
| Potter | Lyman Run | Lyman Lake upstream on Lyman Run to its headwaters, a distance of 5.3 miles, and all tributaries entering this portion of Lyman Run |
| Westmoreland | Camp Run Watershed | Entire watershed, which includes 4.1 miles of Camp Run and its intermittent flow tributaries |

At this time, the Commission is soliciting public input concerning the designations and redesignations. Persons with comments, objections or suggestions concerning the designations and redesignations are invited to submit comments in writing to Executive Director, Fish and Boat Commission, P. O. Box 67000, Harrisburg, PA 17106-7000, within 30 days after publication of this notice in the *Pennsylvania Bulletin*. Comments submitted by facsimile will not be accepted.

Comments also may be submitted to ra-pfbcregs@state.pa.us. A subject heading of the proposal and a return name and address must be included in each transmission. In addition, all electronic comments must be contained in the text of the transmission, not in an attachment. If an acknowledgment of electronic comments is not received by the sender within 2 working days, the comments should be retransmitted to ensure receipt.

DENNIS T. GUISE, Deputy Executive Director

[Pa.B. Doc. No. 03-2420. Filed for public inspection December 19, 2003, 9:00 a.m.]

INDEPENDENT REGULATORY REVIEW COMMISSION

Actions Taken by the Commission

The Independent Regulatory Review Commission met publicly at 10:30 a.m., Thursday, December 4, 2003, and announced the following:

Regulations Approved

State Architects Licensure Board #16A-417: Firm Practice (amends 49 Pa. Code Chapter 9)

State Board of Funeral Directors #16A-4811: Renewal Fees (amends 49 Pa. Code Chapter 13)

State Board of Veterinary Medicine #16A-5714: Continuing Education Provider Approval (amends 49 Pa. Code Chapter 31)

Department of Health #10-165: Hearing Aid Sales and Registration (amends 28 Pa. Code Chapter 25)

Approval Order

Public Meeting held December 4, 2003

Commissioners Voting: John R. McGinley, Jr., Esq., Chairperson, by phone; Alvin C. Bush, Vice Chairperson; Daniel F. Clark, Esq.; Arthur Coccodrilli; Murray Ufberg, Esq.

State Architects Licensure Board—Firm Practice; Regulation No. 16A-417

On February 12, 2003, the Independent Regulatory Review Commission (Commission) received this proposed regulation from the State Architects Licensure Board (Board). This rulemaking amends 49 Pa. Code Chapter 9. The proposed regulation was published in the March 1, 2003, *Pennsylvania Bulletin* with a 30-day public comment period. The final-form regulation was submitted to the Commission on October 28, 2003.

This rulemaking updates existing regulations to include requirements for registering an architectural firm as a limited liability partnership (LLP) and a limited liability company (LLC). Act 31 of 1998 (63 P. S. § 34.13) allows architectural firms to select LLPs or LLCs as business forms.

We have determined this regulation is consistent with the statutory authority of the Board (63 P. S. §§ 34.6(a) and 34.13(j)) and the intention of the General Assembly. Having considered all of the other criteria of the Regulatory Review Act, we find promulgation of this regulation is in the public interest.

By Order of the Commission:

This regulation is approved.

Approval Order

Public Meeting held December 4, 2003

Commissioners Voting: John R. McGinley, Jr., Esq., Chairperson, by phone; Alvin C. Bush, Vice Chairperson; Daniel F. Clark, Esq.; Arthur Coccodrilli; Murray Ufberg, Esq.

State Board of Funeral Directors—Renewal Fee; Regulation No.16A-4811

On March 6, 2003, the Independent Regulatory Review Commission (Commission) received this proposed regulation from the State Board of Funeral Directors (Board). This rulemaking amends 49 Pa. Code Chapter 13. The proposed regulation was published in the March 15, 2003, *Pennsylvania Bulletin* with a 30-day public comment period. The final-form regulation was submitted to the Commission on October 28, 2003.

The Board is increasing the biennial renewal fee for funeral directors and funeral home establishments from \$130 to \$185. The Board has not raised the renewal fee since 1992. The fee increase will take effect February 1, 2004.

We have determined this regulation is consistent with the statutory authority of the Board (63 P. S. § 479.18.1) and the intention of the General Assembly. Having considered all of the other criteria of the Regulatory Review Act, we find promulgation of this regulation is in the public interest.

By Order of the Commission:

This regulation is approved.

Approval Order

Public Meeting held December 4, 2003

Commissioners Voting: John R. McGinley, Jr., Esq., Chairperson, by phone; Alvin C. Bush, Vice Chairperson; Daniel F. Clark, Esq.; Arthur Coccodrilli; Murray Ufberg, Esq.

State Board of Veterinary Medicine—Continuing Education Provider Approval; Regulation No. 16A-5714

On March 5, 2003, the Independent Regulatory Review Commission (Commission) received this proposed regulation from the State Board of Veterinary Medicine (Board). This rulemaking amends 49 Pa. Code Chapter 31. The proposed regulation was published in the March 15, 2003, *Pennsylvania Bulletin* with a 30-day public comment period. The final-form regulation was submitted to the Commission on October 28, 2003.

This regulation amends the list of the preapproved continuing education providers by adding the Registry of Approved Continuing Education of the American Association of Veterinary State Boards. The Board also updated continuing education hours and the certification title to "certified veterinary technician" to be consistent with Act 167 of 2002.

We have determined this regulation is consistent with the statutory authority of the Board (63 P. S. §§ 485.5(2), 485.11 and 485.18) and the intention of the General Assembly. Having considered all of the other criteria of the Regulatory Review Act, we find promulgation of this regulation is in the public interest.

PENNSYLVANIA BULLETIN, VOL. 33, NO. 51, DECEMBER 20, 2003

By Order of the Commission:

This regulation is approved.

Approval Order

Public Meeting held December 4, 2003

Commissioners Voting: John R. McGinley, Jr., Esq., Chairperson, by phone; Alvin C. Bush, Vice Chairperson; Daniel F. Clark, Esq.; Arthur Coccodrilli; Murray Ufberg, Esq.

Department of Health—Hearing Aid Sales and Registration; Regulation No.10-165

On June 24, 2002, the Independent Regulatory Review Commission (Commission) received this proposed regulation from the Department of Health. This rulemaking amends 28 Pa. Code Chapter 25. The proposed regulation was published in the July 6, 2002, *Pennsylvania Bulletin* with a 30-day public comment period. A final-form version of the regulation was submitted on June 30, 2003. However, this version was withdrawn prior to action on August 13, 2003. A revised final-form regulation was submitted to the Commission on October 22, 2003.

This final-form regulation amends the requirements for hearing aid fitters and dealers and for the sale of hearing aids, based on Act 153 of 1998. These changes include: increased registration fees; requirements for continuing education; and the requirement to provide written disclosure agreements and money-back guarantees.

We have determined this regulation is consistent with the statutory authority of the Department of Health (35 P. S. § 6700-205) and the intention of the General Assembly. Having considered all of the other criteria of the Regulatory Review Act, we find promulgation of this regulation is in the public interest.

By Order of the Commission:

This regulation is approved.

JOHN R. MCGINLEY, Jr., Chairperson

[Pa.B. Doc. No. 03-2421. Filed for public inspection December 19, 2003, 9:00 a.m.]

Notice of Filing of Final Rulemakings

The Independent Regulatory Review Commission (Commission) received the following regulation on the date indicated. To obtain the date and time of the meeting at which the Commission will consider this regulation, contact the Commission at (717) 783-5417 or visit its website at www.irrc.state.pa.us. To obtain a copy of the regulation, contact the promulgating agency.

| FINAI-FOI | m | |
|-----------|---|-----------------------|
| Reg. No. | Agency/Title | Received |
| 10-174 | Department of Health Out-of-Hospital Do-Not-Ro Orders | 12/5/03 esuscitate |
| | JOHN | R. MCGINLEY, Jr., |

Chairperson

[Pa.B. Doc. No. 03-2422. Filed for public inspection December 19, 2003, 9:00 a.m.]

INSURANCE DEPARTMENT

Nationwide Mutual Fire Insurance Company; Homeowners Rate Revision; Rate Filing

On December 4, 2003, the Insurance Department (Department) received from Nationwide Mutual Fire Insurance Company a filing for a proposed rate level change for homeowners insurance. The company requests an overall 4.7% increase amounting to \$9.613 million annually, to be effective June 22, 2004.

Unless formal administrative action is taken prior to February 2, 2004, the subject filing may be deemed approved by operation of law.

Copies of the filing will be available for public inspection, by appointment, during normal working hours at the Department's regional offices in Harrisburg, Philadelphia, Pittsburgh and Erie.

Interested parties are invited to submit written comments, suggestions or objections to Xiaofeng Lu, Insurance Department, Insurance Product Regulation and Market Enforcement, Room 1311, Strawberry Square, Harrisburg, PA 17120, xlu@state.pa.us within 30 days after publication of this notice in the *Pennsylvania Bulletin*.

> M. DIANE KOKEN, Insurance Commissioner

[Pa.B. Doc. No. 03-2423. Filed for public inspection December 19, 2003, 9:00 a.m.]

Review Procedure Hearings; Cancellation or Refusal of Insurance

The following insureds have requested a hearing as authorized by the act of June 17, 1998 (P. L. 464, No. 68), in connection with the termination of the insureds' automobile policies. The hearings will be held in accordance with the requirements of the act; 1 Pa. Code Part II (relating to the General Rules of Administrative Practice and Procedure); and 31 Pa. Code §§ 56.1—56.3 (relating to Special Rules of Administrative Practice and Procedure). The administrative hearings will be held in the Insurance Department's regional offices in Harrisburg and Philadelphia, PA. Failure by an appellant to appear at a scheduled hearing may result in dismissal with prejudice.

The following hearing will be held in the Administrative Hearings Office, Capitol Associates Building, Room 200, 901 N. Seventh Street, Harrisburg, PA 17102.

Appeal of Sylvia June King; file no. 03-181-11539; Pennsylvania National Insurance Company; doc. no. P03-12-004; January 7, 2004, 1:30 p.m.

The following hearing will be held in the Philadelphia Regional Office, Room 1701 State Office Building, 1400 Spring Garden Street, Philadelphia, PA 19130.

Appeal of Robert Hetrick and Wendy S. Donaldson; file no. 03-265-05278; Amica Mutual Insurance Company; doc. no. PH03-12-003; January 23, 2004, 10:30 a.m.

Parties may appear with or without counsel and offer relevant testimony or evidence. Each party must bring documents, photographs, drawings, claims files, witnesses, and the like, necessary to support the party's

case. A party intending to offer documents or photographs into evidence shall bring enough copies for the record and for each opposing party.

In some cases, the Insurance Commissioner (Commissioner) may order that the company reimburse an insured for the higher cost of replacement insurance coverage obtained while the appeal is pending. Reimbursement is available only when the insured is successful on appeal, and may not be ordered in all instances. If an insured wishes to seek reimbursement for the higher cost of replacement insurance, the insured must produce documentation at the hearing which will allow comparison of coverages and costs between the original policy and the replacement policy.

Following the hearing and receipt of the stenographic transcript, the Commissioner will issue a written order resolving the factual issues presented at the hearing and stating what remedial action, if any, is required. The Commissioner's Order will be sent to those persons participating in the hearing or their designated representatives. The Order of the Commissioner may be subject to judicial review by the Commonwealth Court.

Persons with a disability who wish to attend an administrative hearing and require an auxiliary aid, service or other accommodation to participate in the hearing should contact Tracey Pontius, Agency Coordinator, (717) 787-4298.

M. DIANE KOKEN, Insurance Commissioner [Pa.B. Doc. No. 03-2424. Filed for public inspection December 19, 2003, 9:00 a.m.]

Review Procedure Hearings; Cancellation or Refusal of Insurance

The following insurer has requested a hearing as authorized by the act of June 17, 1998 (P. L. 464, No. 68) in connection with the termination of the insureds' automobile policy. The hearing will be held in accordance with the requirements of the act; 1 Pa. Code Part II (relating to the General Rules of Administrative Practice and Procedure); and 31 Pa. Code §§ 56.1—56.3 (relating to Special Rules of Administrative Practice and Procedure). The administrative hearing will be held in the Insurance Department's regional office in Philadelphia, PA. Failure by an appellant to appear at a scheduled hearing may result in dismissal with prejudice.

The following hearing will be held in the Philadelphia Regional Office, Room 1701 State Office Building, 1400 Spring Garden Street, Philadelphia, PA 19130.

Appeal of AAA Mid-Atlantic Company; file no. 03-210-05043; Dale and Kathleen Curry, Sr.; doc. no. PH03-12-002; January 23, 2004, 11:30 a.m.

Parties may appear with or without counsel and offer relevant testimony or evidence. Each party must bring documents, photographs, drawings, claims files, witnesses, and the like, necessary to support the party's case. A party intending to offer documents or photographs into evidence shall bring enough copies for the record and for each opposing party.

In some cases, the Insurance Commissioner (Commissioner) may order that the company reimburse an insured for the higher cost of replacement insurance coverage obtained while the appeal is pending. Reimbursement is available only when the insured is successful on appeal, and may not be ordered in all instances. If an insured wishes to seek reimbursement for the higher cost of replacement insurance, the insured must produce documentation at the hearing which will allow comparison of coverages and costs between the original policy and the replacement policy.

Following the hearing and receipt of the stenographic transcript, the Commissioner will issue a written order resolving the factual issues presented at the hearing and stating what remedial action, if any, is required. The Commissioner's order will be sent to those persons participating in the hearing or their designated representatives. The order of the Commissioner may be subject to judicial review by the Commonwealth Court.

Persons with a disability who wish to attend an administrative hearing and require an auxiliary aid, service or other accommodation to participate in the hearing should contact Tracey Pontius, Agency Coordinator, (717) 787-4298.

M. DIANE KOKEN, Insurance Commissioner

[Pa.B. Doc. No. 03-2425. Filed for public inspection December 19, 2003, 9:00 a.m.]

Review Procedure Hearings under the Unfair Insurance Practices Act

The following insureds have requested hearings as authorized by section 8 of the Unfair Insurance Practices Act (40 P. S. § 1171.8) in connection with their company's termination of the insureds' policies. The administrative hearings will be held in the Insurance Department's regional offices in Harrisburg, PA. Failure by an appellant to appear at a scheduled hearing may result in dismissal with prejudice.

The following hearings will be held in the Administrative Hearings Office, Capitol Associates Building, Room 200, 901 N. Seventh Street, Harrisburg, PA 17102.

Appeal of Gary and Victoria Butzer; file no. 03-181-11474; Lititz Mutual Insurance Company; doc. no. P03-12-005; January 8, 2004, 1:30 p.m.

Appeal of Robert and Rebecca Haray; file no. 03-188-09916; State Farm Mutual Insurance Company; doc. no. P03-12-006; January 15, 2004, 1:30 p.m.

Parties may appear with or without counsel and offer relevant testimony and/or other related evidence. Each party must bring documents, photographs, drawings, claims files, witnesses, and the like, necessary to support the party's case. A party intending to offer documents or photographs into evidence shall bring enough copies for the record and for each opposing party.

Following the hearing and receipt of the stenographic transcript, the Insurance Commissioner (Commissioner) will issue a written order resolving the factual issues presented at the hearing and stating what remedial action, if any, is required. The Commissioner's Order will be sent to those persons participating in the hearing or their designated representatives. The Order of the Commissioner may be subject to judicial review by the Commonwealth Court.

Persons with a disability who wish to attend an administrative hearing and require an auxiliary aid,

service or other accommodation to participate in the hearing should contact Tracey Pontius, Agency Coordinator, (717) 787-4298.

M. DIANE KOKEN, Insurance Commissioner

[Pa.B. Doc. No. 03-2426. Filed for public inspection December 19, 2003, 9:00 a.m.]

Anthony N.G. Wakim, M.D.; Prehearing

Appeal of Anthony N.G. Wakim, M.D. under the Medical Care Availability and Reduction of Error (MCARE) Act (40 P. S. §§ 1303.101–1303.910); Doc. No. MM03-11-026

On or before January 20, 2004, the appellant shall file a concise statement setting forth the factual and/or legal basis for his disagreement with MCARE's February 28, 2003, determination. The statement may be in narrative form or in numbered paragraphs, but in either event shall not exceed two pages. A prehearing telephone conference initiated by this office is scheduled for February 10, 2004, at 9:30 a.m. Each party shall provide a telephone number to be used for the telephone conference to the Hearings Administrator on or before December 24, 2003. A hearing date shall be determined, if necessary, at the prehearing telephone conference.

Motions preliminary to those at hearing, protests, petitions to intervene or notices of intervention, if any, must be filed on or before January 30, 2004, with the Hearings Administrator, Administrative Hearings Office, Capitol Associates Building, Room 200, 901 North Seventh Street, Harrisburg, PA 17102. Answer to petitions to intervene, if any, shall be filed on or before February 6, 2004.

Persons with a disability who wish to attend the administrative hearing and require an auxiliary aid, service or other accommodation to participate in the hearing should contact Tracey Pontius, Agency Coordinator, (717) 787-4298.

M. DIANE KOKEN, Insurance Commissioner

[Pa.B. Doc. No. 03-2427. Filed for public inspection December 19, 2003, 9:00 a.m.]

LEGISLATIVE REFERENCE BUREAU

Documents Filed But Not Published

The Legislative Reference Bureau (Bureau) accepted the following documents during the preceding calendar month for filing without publication under 1 Pa. Code § 3.13(b) (relating to contents of Bulletin). The Bureau will continue to publish on a monthly basis either a summary table identifying the documents accepted during the preceding calendar month under this subsection or a statement that no documents have been received. For questions concerning or copies of documents filed, but not published, call (717) 783-1530.

Executive Board

Resolution #CB-03-311, Dated November 20, 2003. This resolution authorizes the side letter between the Commonwealth and AFSCME to amend the Human Service Appendix for the Master Agreement which modifies the wages, hours and working conditions for the licensed practical PRN nurse class.

Governor's Office

Manual M580.2—Furlough of Classified Service Employees not Covered by Labor Agreements, Amended September 25, 2003.

Management Directive No. 205.36—Right-to-Know Law, Amended November 5, 2003.

Administrative Circular No. 03-27—Appropriation, Authorization and Expenditure of Federal Funds, Dated October 27, 2003.

Administrative Circular No. 03-28—Live Christmas Trees and Decorations, Dated November 19, 2003.

MARY JANE PHELPS, Director Pennsylvania Bulletin

[Pa.B. Doc. No. 03-2428. Filed for public inspection December 19, 2003, 9:00 a.m.]

PENNSYLVANIA INFRASTRUCTURE INVESTMENT AUTHORITY AND DEPARTMENT OF ENVIRONMENTAL PROTECTION

Clean Water State Revolving Fund; Federal FY 2002 and 2003 Project Priority List

The Pennsylvania Infrastructure Investment Authority (PENNVEST) and the Department of Environmental Protection (Department) have amended the combined Federal Fiscal Year 2002/2003 Clean Water State Revolving Fund (CWSRF) Project Priority List (List) of municipal sewage construction projects.

The FY 2002/2003 List was prepared in conformance with the requirements of Title II and Title VI of the Clean Water Act (act) and Federal guidance, and was previously approved by the Untied States Environmental Protection Agency (EPA). The projects included on the List have a project priority rating established under the Department's EPA-approved Chapter 103 project priority rating system. The act stipulates that states must maintain a List of municipal sewage projects from which to develop the annual CWSRF Intended Use Plan (IUP) list of projects to be funded.

The projects added to the List will not replace any project currently on the approved FY 2002/2003 List. Projects were placed in the appropriate ranking slot in relation to other rated and ranked projects on the List. The rank order standing of projects on the List does not

dictate the order in which projects are chosen for funding in the CWSRF program. A project may be selected from any numerical rank position on the List for funding. A project's readiness to proceed and the reasonable availability of alternative sources of funds have a bearing on project selection for funding in the program.

Some projects added to the FY 2002/2003 List are expected to proceed to construction in the near future and others are being added as potential projects for future construction loan consideration. The projects expected to be ready for loan funding in the near future have submitted applications for funding and may be placed on an IUP to: (1) replace projects that have not proceeded timely toward initiation of project construction; and/or (2) fill funding gaps that have developed as a result of cost savings. Projects removed from an IUP will remain on the List and be considered for CWSRF loan funds in the future.

Projects are being removed from the FY 2002/2003 List because they have received CWSRF funding and are now either in some stage of construction or have been completed.

Interested persons are invited to express their views on the priority rating or ranking of projects on the revised FY 2002/2003 List. Persons wishing to offer comments should submit them in writing to the Administrative Services Section, Division of Municipal Financial Assistance, Bureau of Water Supply and Wastewater Management, 10th Floor, Rachel Carson State Office Building, P. O. Box 8466, Harrisburg, PA 17105-8466, (717) 787-6744, amaisano@state.pa.us.

Persons in need of accommodations as provided for in the Americans With Disabilities Act of 1990 should contact Tony Maisano at the previous telephone number or through the Pennsylvania AT&T Relay Service at (800) 654-5984 (TDD) to discuss how the Department may accommodate their needs.

A copy of the amended FY 2002/2003 List that shows all municipal sewage projects in priority and ranked order is available for public review in the following offices and through the Department's website (www.dep.state.pa.us/dep/deputate/watermgt/WSM/ WSM_TAO/ Finan_Tech_Asst.htm).

DEP—Southeast Region Water Management Program Manager Lee Park, Suite 6010 555 North Lane Conshohocken, PA 19428 (610) 832-6131

DEP—Northeast Region Water Management Program Manager 2 Public Square Wilkes-Barre, PA 18711-0790 (570) 826-2553

DEP—Southcentral Region Water Management Program Manager 909 Elmerton Avenue Harrisburg, PA 17110 (717) 705-4707

DEP—Northcentral Region Water Management Program Manager 208 West 3rd Street Williamsport, PA 17701 (570) 327-3669 **DEP**—Southwest Region Water Management Program Manager 400 Waterfront Drive Pittsburgh, PA 15222-4745 (412) 442-4000 **DEP**—Northwest Region Water Management Program Manager 230 Chestnut Street Meadville, PA 16335-3481 (814) 332-6942 DEP—Bureau of Water Supply and Wastewater Management Division of Municipal Financial Assistance Administrative Services Section 400 Market Street 10th Floor. RCSOB Harrisburg, PA 17101 (717) 787-6744 PENNVEST 22 S. Third Street 4th Floor, Keystone Building Harrisburg, PA 17101 (717) 787-8137

KATHLEEN A. MCGINTY,

Secretary Department of Environmental Protection Vice Chairperson Pennsylvania Infrastructure Investment Authority

and

PAUL K. MARCHETTI, Executive Director Pennsylvania Infrastructure Investment Authority [Pa.B. Doc. No. 03-2429. Filed for public inspection December 19, 2003, 9:00 a.m.]

PENNSYLVANIA MUNICIPAL RETIREMENT BOARD

Hearings Scheduled

Hearings have been scheduled, as authorized by Pennsylvania Municipal Retirement Law (53 P. S. §§ 881.101—881.413), in connection with the Pennsylvania Municipal Retirement Board's denial of claimants' requests concerning the indicated accounts.

The hearings will be held before a hearing examiner at the Pennsylvania Municipal Retirement Board, 1010 North 7th Street, Suite 301, Eastgate Center, Harrisburg, PA 17102:

| January 26, 2004 | John A. DeSantis (Request for Vested Benefits) | 1 p.m. |
|------------------|---|--------|
| February 9, 2004 | Samuel Sgroi (Death Benefit) | 1 p.m. |

Persons with a disability who wish to attend a listed hearing and require an auxiliary aid, service or other accommodation to participate in the proceedings should contact Tina Eisenhart at (717) 787-2065 to discuss how the Pennsylvania Municipal Retirement System may best accommodate their needs.

Parties may appear with or without counsel and offer relevant testimony or evidence to support their respective positions. The hearings will be held in accordance with

the requirements of 2 Pa.C.S. §§ 501-508 and 701-704 (relating to the Administrative Agency Law). Under 16 Pa. Code § 91.1 (relating to applicability of general rules), procedural matters will be in conformance with 1 Pa. Code Part II (relating to the General Rules of Administrative Practice and Procedure) unless specific exemption is granted.

> JAMES B. ALLEN, Secretary

[Pa.B. Doc. No. 03-2430. Filed for public inspection December 19, 2003, 9:00 a.m.]

PENNSYLVANIA PUBLIC UTILITY COMMISSION

Order

Public Meeting held December 4, 2003

Commissioners Present: Terrance J. Fitzpatrick, Chairperson; Robert K. Bloom, Vice Chairperson; Glen R. Thomas; Kim Pizzingrilli; Wendell F. Holland

Pennsylvania Public Utility Commission v. Verizon Pennsylvania Inc.; Doc. No. R-00038871

Order

By the Commission:

On October 2, 2003, Verizon Pennsylvania Inc. (Verizon or the Company) filed tariff revisions to its Services for Other Telephone Companies Tariff-Pa. PUC No. 216 to remove certain Unbundled Network Elements (UNE) and to revise terms and conditions for line sharing. The filing was said to be in compliance with the Federal Communications Commission's (FCC) *Triennial Review Order* (TRO).¹ The filing was made on 30 day's notice to become effective on November 1, 2003.

Verizon proposes to make the following revisions to its Tariff Pa. PUC No. 216:

1) Eliminate OC3 (Optical Carrier level-3)² and OC12 (Optical Carrier level-12) interoffice transport from the list of available UNEs.

2) Eliminate STS-1 (Synchronous Transport Signal-1)³ interoffice transport from the list of available UNEs.

3) Discontinue provisioning IOF (Inter Office Facility) Dark Fiber between a TC (Telephone Company) Collocation arrangement in a Telephone Company Central Office and the TC's central office (Dark Fiber Channel Termination).

4) Discontinue provisioning of new Line Sharing arrangements over copper loops or sub-loops.

The filing, which makes material changes to Verizon's tariff rules, terms and conditions, does not comply with the Commission's filing requirements under 52 Pa. Code § 53.31 mandating 60 days notice for filings. Verizon's UNE Tariff 216 consists of service offerings that cannot be added, modified or withdrawn without further action by the Commission.⁴

On October 23, 2003, the Commission, by way of a Secretarial letter, extended the review period for consideration of the previous revisions until further action of the Commission to facilitate an accurate review of this filing. In addition, Verizon also filed responses to the following staff data requests:

1) Whether all the UNEs involved in this filing are made in accordance with FCC's TRO released on August 21, 2003, which became effective October 2, 2003.

2) To clarify the Pennsylvania regulation under which the Company has made this filing effective on 30 days notice, and the reason for not providing the statutorily required 60 days notice provision including documentary support.

3) To provide the paragraph numbers of the TRO that Verizon relies upon for each of the changes previously listed.

4) To provide citation to any relevant portion of Federal rule § 51.319⁵ in this regard, which requires dark fiber transport to be offered as a UNE; whether the proposed changes conflict with this rule.

In response to No. 1, Verizon claims that all of the revisions in the above filing were in accordance with the FCC's TRO.

In response to No. 2, Verizon maintains that the regulation in 52 Pa. Code § 53.59(f)(4) provides that ministerial filings for noncompetitive services may be effective on 1 day notice. Verizon considers the instant filing to be administrative in nature and argues that it could have been effective on 1 day notice, but was submitted with 30 days notice to allow sufficient time for Commission review.

In its response to No. 3, the Company indicates that paragraph 359 and paragraph 264-269 of the TRO applies for OCn (Optical Carrier-number) dedicated transport and interoffice dark fiber and line sharing respectively.

In response to No. 4, Verizon contends that the proposed changes comply with FCC rule 37 CFR 319(e), as revised by the FCC's TRO.

Regarding the filing regulations, we have always maintained that Verizon's UNE Tariff 216 consists of service offerings that cannot be added, modified or withdrawn without Commission approval. (See Commission's Global Order at p. 64.) We do not agree with Verizon's contention that this filing is administrative in nature and hence requires only one day's notice. Our regulation in § 53.59(f)(4) addressing ministerial changes applies only to those revisions that do not make material changes to the tariff rules, terms and conditions. In the instant filing, certain services will be removed or will no longer be available for competitive carriers, and are therefore considered material.

¹ In the Matter of Section 251 Unbundling Obligation of Incumbent Local Exchange carrier, CC Docket No. 01-338, Implementation of Local Competition Provisions of the Telecommunications Capacity, CC Docket No. 98-147 (FCC 03-36), rel. August 21,

 ² Optical Carrier level-1 is 51.840 million bits per second. All higher levels are direct multiples of OC-1 (for example, OC-3 equals three times OC-1).
 ³ The optical counterpart of STS-1 is fundamental signaling rate of 51.840 Mbps on which the SONET (Synchronous Optical Network) hierarchy is based.

 $^{^4}$ See Commission Order at Docket No. R-00963759, R-000973942 and the Global Order at page 64 at Docket No. P-00991648. 5 47 U.S.C. § 51.319 imposes several specific unbundling requirements including Interoffice Transmission Facilities, High Frequency Portion of the Loop etc.

Our regulations in 52 Pa. Code § 53.31, requirement of notice, provides that unless the Commission otherwise orders, a company may not change an existing and duly established tariff except after notice of 60 days to the public. This general rule has been modified by 52 Pa. Code §§ 53.57—53.60 for certain telephone tariff filings related to "end-user consumers." The intention was to revise and streamline existing filing requirements, lessen the regulatory burdens, and achieve regulatory parity as applied to CLECs and ILECs.

The competitive carriers affected by this filing and the public advocates should have the opportunity to intervene or file complaints. This filing requires a comprehensive review before a determination can be made of its compliance. As such, we require Verizon to comply with our standard filing regulation in 52 Pa. Code § 53.31 which requires 60 days notice for this type of filing.

On October 28, 2003, Covad Communications Company (Covad) filed a complaint against Verizon's proposed tariff revisions. In its complaint, Covad alleges that the Verizon's proposed tariff amendment to Tariff 216 is in violation of the Telecommunications Act of 1996 and the provisions of the Public Utility Code. Further, Covad alleges that Verizon incorrectly interpreted the FCC's grandfathering rules for existing line sharing arrangements and unilaterally imposes additional limitations on CLECs beyond the FCC's TRO. Covad claims that it raises factual issues, that Verizon's proposed tariff will negatively impact competition for telecommunication services in Pennsylvania and that it requires a trial-type hearing.

Our review of the proposed tariff filing indicates that it may be unlawful, unjust, unreasonable and contrary to the public interest. Further, a legal determination is needed as to whether all the revisions made by Verizon in the instant filing beyond the complaint filed by Covad, fully comply with the FCC's TRO. Accordingly, we will suspend this filing for investigation and the purposes of a Recommended Decision on the relevant factual and legal issues; *Therefore*,

It Is Ordered That:

1. The revision to Verizon Pennsylvania Inc.'s Tariff-Telephone Pa. PUC No. 216, which was filed on October 3, 2003, to become effective on November 1, 2003, the effective date of which was postponed until further action of the Commission to remove certain UNEs, is suspended for a period not to exceed 6 months, or until June 4, 2004, under 66 Pa.C.S. § 1308(b).

2. Unless specifically ordered by the Commission to file revisions on less than statutory notice, Verizon shall provide 60 days notice for this type of filing in any future revision to its Tariff-Telephone Pa. PUC No. 216.

3. Verizon shall file the appropriate tariff suspension supplements.

4. In conjunction with Covad's complaint at R-00038871C0001, the Office of Administrative Law Judge shall assign this matter to an Administrative Law Judge for proceedings as shall be deemed necessary and the issuance of a Recommended Decision.

5. A copy of this Order be served upon Verizon, the Office of Consumer Advocate, the Office of Small Business Advocate, the Office of Trial Staff, the Office of Adminis-

trative Law Judge and published in the *Pennsylvania Bulletin*.

JAMES J. MCNULTY,

Secretary

[Pa.B. Doc. No. 03-2431. Filed for public inspection December 19, 2003, 9:00 a.m.]

Physical and Cyber Security Program Self Certification Requirements for Public Utilities

Public Meeting held December 4, 2003

Commissioners Present: Terrance J. Fitzpatrick, Chairperson; Robert K. Bloom, Vice Chairperson; Glen R. Thomas; Kim Pizzingrilli; Wendell F. Holland

Physical and Cyber Security Program Self Certification Requirements for Public Utilities; Doc. No. M-00031717

Order

By the Commission:

Background

In July 1998, the Pennsylvania Public Utility Commission (PUC or Commission) instituted a Year 2000 technology (Y2K) readiness formal investigation to ensure the safe and reliable delivery of utility services to citizens in this Commonwealth and to refine emergency management and response processes. Since the completion of the Y2K investigation, the PUC has been working closely with its jurisdictional utilities and the Pennsylvania Emergency Management Agency (PEMA) to ensure coordination of critical infrastructure emergency and security procedures. Following the events of September 11, 2001, and its involvement in House Resolution 361 (HR 361), the PUC began coordinating its security efforts with the State Office of Homeland Security.

As the result of recommendations made by the Commission in the September 1, 2002, HR 361 report "Protecting Critical Infrastructure: Keeping Pennsylvanians Safe," the Bureau of Fixed Utility Services, in conjunction with the Law Bureau and the Bureau of Transportation and Safety, developed a security self certification process for all PUC jurisdictional utilities. The bureaus proposed that a Physical and Cyber Security Planning Self Certification Form (Self Certification Form) be submitted to the Commission yearly as part of each utility's Annual Financial or Annual Assessment Report.

At the public meeting of July 17, 2003, the Commission adopted as its action the Motion sponsored by Commissioner Pizzingrilli in this proceeding. The corresponding Tentative Order was entered on August 5, 2003. The Tentative Order was published in the *Pennsylvania Bulletin* on August 16, 2003, with comments to the Tentative Order due by September 5, 2003.

Timely comments on the Tentative Order were filed by the Pennsylvania Telephone Association (PTA), the Energy Association of Pennsylvania (EAP), Pennsylvania-American Water Company (PA-American) and The Peoples Natural Gas Company d/b/a Dominion Peoples (Dominion Peoples). Columbia Gas of Pennsylvania, Inc. (Columbia) provided late filed comments on September 8, 2003.

Discussion

A. Confidentiality

In the Tentative Order, utilities were required to file the Self Certification Forms as an appendix to the Annual Financial or Annual Assessment Reports and any utility that desired its submitted form be kept confidential was required to file for a protective order.

The EAP, Columbia and PA-American aver that the Self Certification Forms should be automatically deemed confidential and proprietary, without the necessity of petitioning for a protective order.

Because of the potential security interests implicated by the release of a completed form, we find that the harm from release of the completed forms outweighs the public's interest in access to this information. Therefore, we deem that all completed Self Certification Forms filed with the Commission are to be treated as confidential.

B. Physical Location of the Self Certification Forms

The Tentative Order instructed utilities to append their Self Certification Form to either their Annual Financial or Annual Assessment Reports, beginning in 2004.

The EAP and PA-American believe that to the extent that submission of the Self Certification Forms is required, that the form should not reside in the utilities' Annual Financial or Annual Assessment Reports or be retained by the Secretary's Bureau. Primarily, the EAP takes the position that the Self Certification Forms should be retained at the companies' premises and an affidavit of compliance should be filed with the Commission. However, the EAP requests that security related documents filed with the Commission under this docket or any security docket should be filed with the Office of Executive Director, separately from all other documents filed with the Commission. PA-American urges the Commission to physically and/or electronically store the Self Certification Forms separately from other documents filed at the Commission.

The EAP and PA-American's request to house the Self Certification Forms in a location other that the Secretary's Bureau is based upon their assertion that the forms may be released to the public inadvertently.

To ensure the confidentiality of the Self Certification Form, we have reconsidered the filing location of the form. The Self Certification Form should be filed, beginning in 2004 at Docket No. M-00031717, and will be kept in a confidential folder by year (starting with F0004).

We have no reason to believe that the Commission's Secretary should not store these documents in the same manner that all confidential documents are handled. Additionally, we will not adopt the EAP's suggestion that an affidavit of compliance be filed with the Commission instead of the Self Certification Form.

By this Order, we are requiring each utility subject to the reporting requirements of 52 Pa. Code §§ 27.10, 61.28, 63.36, 65.19, 59.48 and 57.47^1 to submit the Self Certification Form. The form shall be submitted at the same time as the Annual Financial Reports filed on or after January 1, 2004, and each year thereafter. However, it shall be submitted under separate cover at Docket No. M-00031717. For those utilities that are not subject to the previous annual financial reporting requirements, the Self Certification Form shall be submitted by each utility subject to the reporting requirements of 52 Pa. Code §§ 29.43, 31.10 and 33.103.² For these utilities, the form shall be submitted at the same time as the Annual Assessment Reports filed on or after January 1, 2004, and each year thereafter. However, it shall be submitted under separate cover at Docket No. M-00031717.

C. Redundant Reporting Requirements and Proposed Rulemaking

In the Tentative Order, we advised that the Law Bureau, in conjunction with the Bureau of Fixed Utility Services and the Bureau of Transportation and Safety, would initiate a rulemaking to include the security self certification reporting requirements and requirements for our jurisdictional utilities to develop and maintain appropriate physical and cyber security, emergency response and business continuity plans, as a permanent part of the Commission's regulations.

Dominion Peoples states that it is concerned that the proposed subsequent rulemaking may lead to the creation of regulations that are redundant with obligations that Pennsylvania public utilities have to Federal regulators, resulting in the inefficient and unnecessary layering of regulations. Dominion Peoples states that it is not opposed to a rulemaking that results in regulations codifying the obligation to file the security Self Certification Form. However, Dominion Peoples does not want Pennsylvania utilities to be in the position of responding to redundant or multiple requirements regarding the design or implementation of its security plans.

Columbia encourages a truly integrated and coordinated approach to avoid duplication of effort and to ensure that best practices are shared across all jurisdictions. As an example of a potential coordination concern, Columbia sites an operator statement submitted to the Commission that it has met the Federal Department of Transportation's Office of Pipeline Safety's security requirements and whether this statement will be superceded by the Self Certification Form. Likewise, Columbia inquires as to whether the Workplace Security Survey checklist attached to the HR 361 report will be necessary in light of the Self Certification Form.

Columbia suggests that enhanced coordination could be accomplished through a working group rulemaking process similar to the one employed during the gas restructuring process. The working group could then develop the regulations as well as suggest any necessary changes to the Self Certification Form.

We recognize that various Federal and State agencies have already placed requirements on many of our jurisdictional utilities to develop and maintain security and emergency response related plans and we do not wish to replicate the efforts of those authorities, nor create duplicative or undue effort for our jurisdictional utilities. The comments of Dominion Peoples and Columbia will be taken into account during the upcoming rulemaking. However, until that rulemaking is completed, each utility is required to annually file the Self Certification Form following this Order as Appendix A.

 $^{^1\,\}rm This$ group includes common carriers of passengers and/or household goods and jurisdictional telecommunications, electric, gas, steam heating and water/wastewater utilities.

 $^{^{2}\,\}mathrm{This}$ group includes common carriers and forwarders of property and railroad carriers.

D. Self Certification Form Content and Dates

The EAP believes that all date related questions on the Self Certification Form should be modified to achieve the Commission's purpose of ensuring current and ongoing testing. The EAP states that testing of systems, physical security, emergency plans, cyber security and risk assessment are all ongoing and security is achieved through a sum of continuous partial testing rather than one big test undertaken over some specified time table. Additionally, the EAP avers that if the Self Certification Forms are deemed public documents and available to the public, these dates become a security threat in and of themselves.

The EAP proposes modifications to questions 3, 6, 7, 10 and 13 of the Self Certification Form to inquire if testing is done periodically, versus supplying specific testing dates.

We agree with the EAP, that in some cases, testing of physical security, cyber security, emergency response and business continuity plans are ongoing and security is achieved through a sum of continuous partial testing rather than one big test undertaken over some specified time table. Therefore, we will modify questions 3, 6, 7, 10 and 13 of the Self Certification Form to inquire if complete testing is performed annually, versus supplying specific testing dates.

Columbia submits that all parties need to understand and agree upon specific and concrete definitions for the terminology used in describing the plans and their contents. Columbia asserts that while the Tentative Order offered limited definitions, the definitions do not provide adequate guidance to ensure that all those who read them will interpret them similarly. Columbia suggests that developing more precise definitions at this point of the effort would eliminate any differences of interpretation and provide more cohesive results. Towards that end, Columbia submits that the Commission's regulations, resulting from the proposed rulemaking, should adopt standard definitions from the Disaster Recovery Institute International.

Columbia asserts that since many of the terms incorporated on the form are not yet precisely defined and the regulations have not yet been adopted, it may be impossible for a utility to compile the required plans and certify to them in a limited amount of time. Columbia is concerned with the due date for submission of the Self Certification Form. Columbia seeks clarification as to whether a Self Certification Form respondent is in compliance with the terms of the Tentative Order by answering "No" to any or all of the questions posed on the Form. Columbia submits that the timeframe for the initial submission of the Self Certification Form should provide ample time for utilities to develop, test and implement each of the various plans. Columbia suggests that a minimum of one year is required to properly design, develop, test and implement the plans.

We understand Columbia's request for additional guidance on the specifics of what the Commission expects to be included in the physical, cyber, disaster recovery, emergency response and business continuity plans. We expect these definitional issues to be dealt with in detail in the rulemaking. In the meantime, we expect each utility submitting a Self Certification Form to utilize and interpret, to the best of their ability, definitions for the various security plans provided in the Tentative Order. In reply to Columbia's clarification request, while certainly not preferred, a utility could provide a "No" response to any or all of the questions posed on the form and be in compliance with the terms of the Tentative Order and this Order. We believe it is important that the Commission become aware of utilities without physical, cyber, disaster recovery, emergency response or business continuity plans as soon as possible, and not wait a year or more until a utility has completed designing, developing, testing and implementing their plans. Recognition of these utilities will enable the Commission to provide education outreach assistance on security planning.

E. Commission's Security Educational Outreach Program

In its comments, the EAP urges the Commission to designate a person to whom the industry representatives can bring questions concerning the Self Certification Form.

Industry representatives should bring questions concerning the Self Certification Form to the Commission's Bureau of Fixed Utility Services. Furthermore, as we stated in the Tentative Order, the HR 361 report stressed the importance of communicating with smaller and midsized companies regarding security issues and the sharing of best practices. Therefore, we reiterate our directive that Commission Staff develop an educational outreach component so that the purpose and intent of the Self Certification Form and additional information relative to the security, emergency response and business continuity plans are communicated to all companies. This outreach component should include trade associations representing the affected industries, existing working groups, such as the small water task force and any other opportunities that Commission Staff deems appropriate.

F. Multiple Operating Companies' Filings

The PTA requests that, in cases of multiple companies operating together under a common ownership, those companies be permitted to file one Self Certification Form collectively.

We believe that in many cases, even companies operating under a common ownership may have separate and distinct physical, cyber, disaster recovery, emergency response or business continuity plans. Therefore, we will not grant blanket approval to filing one form for multiple companies operating together under a common ownership, however, we will review each request for this treatment on a case by case basis.

Conclusion

In addition to submittal of the Self Certification Form, each of our jurisdictional utilities should note that we intend, as necessary, to review how their security plans affect, and will in the future affect, the ability to provide service and facilities to the public.

We note that the Commission has explicit statutory authority to institute these reporting requirements and to carry out and enforce the purposes of the Public Utility Code in the public interest. 66 Pa.C.S. §§ 501 and 504. The subject matter that the Commission may examine and act on under the Public Utility Code is very broad and includes any issue, such as security, which, if left unaddressed, could pose a serious threat to the utilities' responsibility to provide safe and reliable utility service.

As a result of the foregoing and, upon full consideration of all the matters before us at this time, we determine that a self certification process for utility security programs should be instituted to determine the current and anticipated security compliance of all jurisdictional utilities; *Therefore*,

It Is Ordered That:

1. Utilities under the reporting requirements of 52 Pa. Code §§ 27.10, 29.43, 31.10, 33.103, 61.28, 63.36, 65.19, 59.48 and 57.47 be required to complete and file the Self Certification Form following this Order as Appendix A.

2. Utilities under the reporting requirements of 52 Pa. Code §§ 27.10, 61.28, 63.36, 65.19, 59.48 and 57.47 shall file the Self Certification Form at Docket No. M-00031717, at the time each Annual Financial Report is filed, beginning on or after January 1, 2004.

3. Utilities not subject to the previous reporting requirements but subject to the reporting requirements of 52 Pa. Code §§ 29.43, 31.10 and 33.103 shall file the Self Certification Form at Docket No. M-00031717, at the time each Annual Assessment Report is filed, beginning on or after January 1, 2004.

4. Blank Self Certification Forms be available to jurisdictional utilities from the Commission's website and from the Secretary.

5. Commission Staff develop and implement an educational outreach program so that the purpose and intent of the Self Certification Form and additional information relative to the security, emergency response and business continuity plans are communicated to all companies. 6. The Law Bureau, in conjunction with the Bureau of Fixed Utility Services and the Bureau of Transportation and Safety, initiate a rulemaking in an expedited manner to include the requirement for jurisdictional utilities to develop and maintain appropriate written physical and cyber security, emergency response and business continuity plans and the requirement for jurisdictional utilities to submit the security self certification form as part of the Commission's regulations.

7. Copies of this Order be provided to PEMA, the Pennsylvania Office of Homeland Security, the Department of Environmental Protection, the EAP, the PTA, the Pennsylvania Motor Truck Association, the Pennsylvania Bus Association, the Pennsylvania Taxicab and Paratransit Association, the Pennsylvania Moving and Storage Association, the Pennsylvania Limousine Association, the Pennsylvania Chapter of the National Association of Water Companies, the Pennsylvania Section of the American Water Works Association, the Pennsylvania Rural Water Association, Pennsylvania League of Cities and Municipalities, Pennsylvania State Association of Boroughs, Pennsylvania Local Government Commission, Pennsylvania State Association of Township Supervisors and the Commission jurisdictional respondents to HR 361.

8. This Order be published in the *Pennsylvania Bulletin* and posted on the Commission's website.

> JAMES J. MCNULTY, Secretary

Company Name: Utility/Industry Type: Appendix A

Year Ended

CONFIDENTIAL

Physical and Cyber Security Planning Self Certification Docket No. M-00031717F0004

(Do Not Submit Actual Physical, Cyber, Emergency Response or Business Continuity Plans)

| Item No. | Classification | Response (Yes - No - N/A*) |
|-------------|--|-------------------------------|
| 1 | Does your company have a physical security plan? | |
| 2 | Has your physical security plan been reviewed and updated in the past year? | |
| 3 | Is your physical security plan tested annually? | |
| 4 | Does your company have a cyber security plan? | |
| 5 | Has your cyber security plan been reviewed and updated in the past year? | |
| 6 | Is your cyber security plan tested annually? | |
| 7 | Has your company performed a vulnerability or risk assessment analysis as it relates to physical and/or cyber security? If so, when? | |
| 8 | Does your company have an emergency response plan? | |
| 9 | Has your emergency response plan been reviewed and updated in the past year? | |
| 10 | Is your emergency response plan tested annually? | |
| 11 | Does your company have a business continuity plan? | |
| 12 | Has your business continuity plan been reviewed and updated in the past year? | |
| 13 | Is your business continuity plan tested annually? | |

*Attach a sheet with a brief explanation if N/A is supplied as a response to a question.

The foregoing certification must be verified by the officer having control of the security planning for the respondent. I am authorized to complete this form on behalf of ______ [name of corporation/partnership/ proprietorship] being the ______ [position] of this corporation/partnership/proprietorship and verify that

NOTICES

the facts set forth above are true and correct to the best of my knowledge, information and belief. This verification is made pursuant to 52 Pa. Code § 1.36 and that statements herein are made subject to the penalties of 18 Pa.C.S. § 4904 (relating to unsworn falsification to authorities).

| Name of Officer: | |
|---------------------------|--|
| | |
| Phone Number of Officer: | |
| Email Address of Officer: | |
| | [Pa.B. Doc. No. 03-2432. Filed for public inspection December 19, 2003, 9:00 a.m.] |

Service of Notice of Motor Carrier Applications

The following temporary authority and/or permanent authority applications for the right to render service as a common carrier or contract carrier in this Commonwealth have been filed with the Pennsylvania Public Utility Commission. Formal protests and petitions to intervene must be filed in accordance with 52 Pa. Code (relating to public utilities). A protest shall indicate whether it applies to the temporary authority application, the permanent authority application, or both. Filings must be made with the Secretary, Pennsylvania Public Utility Commission, P. O. Box 3265, Harrisburg, PA 17105-3265, with a copy served on the applicant by January 12, 2004. Documents filed in support of the applications are available for inspection and copying at the Office of the Secretary between 8 a.m. and 4:30 p.m., Monday through Friday, and at the business address of the respective applicant.

Applications of the following for approval to begin operating as *common carriers* for transportation of *persons* as described under each application.

A-00120337. Best Value Limousine, Inc. (702-704 Exeter Avenue, West Pittston, Luzerne County, PA 18643), a corporation of the Commonwealth—persons, in limousine service, between points in the Counties of Luzerne and Lackawanna, and from points in said counties, to points in Pennsylvania, and return. *Attorney:* W. Boyd Hughes, 1421 E. Drinker Street, Dunmore, PA 18512.

A-00120333. C & S Ambulance Service, Inc. (P. O. Box 150, Vandergrift, Westmoreland County, PA 15690), a corporation of the Commonwealth—persons in paratransit service, between points in the Counties of Armstrong and Westmoreland.

Application of the following for approval of the *beginning* of the exercise of the right and privilege of operating motor vehicles as *common carriers* for the transportation of *household goods* as described under the application.

A-00120334. Wherley Generations, Inc. (1201 Greenwood Road, York, York County, PA 17404), a corporation of the Commonwealth—household goods in use, between points in the Counties of Adams, Cumberland, Dauphin, Lancaster and York, and from points in said counties, to points in Pennsylvania, and vice versa. *Attorney:* David H. Radcliff, 20 Erford Road, Suite 300A, Lemoyne, PA 17043.

Application of the following for the approval of the *transfer of stock* as described under the application.

A-00113647, F.5000. George W. Weaver & Sons, Inc. (165 Lamont Street, New Cumberland, Cumberland County, PA 17070), a corporation of the Commonwealth stock transfer—for the approval of the transfer of all of the issued and outstanding shares (1,000) of stock from Frederick M. Liddell and Georgia F. Liddell, husband and wife, as tenants in common to Frederick M. Liddell (1,000 shares). *Attorney:* Lloyd R. Persun, P. O. Box 5950, Harrisburg, PA 17110-0950.

Complaint

Pennsylvania Public Utility Commission, Bureau of Transportation and Safety v. John Chapman t/a Chapman's Limousine Service, 3303 Iowa Street, Pittsburgh, PA 15219; Doc. No. A-00118279, F.2 and F.6000

COMPLAINT

The Pennsylvania Public Utility Commission (Commission) is a duly constituted agency of the Commonwealth of Pennsylvania empowered to regulate public utilities within the Commonwealth. The Commission has delegated its authority to initiate proceedings which are prosecutory in nature to the Bureau of Transportation and Safety and other bureaus with enforcement responsibilities. Pursuant to that delegated authority and Section 701 of the Public Utility Code, the Bureau of Transportation and Safety Prosecutory Staff hereby represents as follows:

1. That John Chapman, t/a Chapman's Limousine Service, respondent, maintains its principal place of business a 3303 Iowa Street, Pittsburgh, Pennsylvania 15219.

2. That respondent filed for limousine authority September 6, 2001, at Application Docket No. A-00118279. Said application was dismissed on April 11, 2002, for non-compliance. On June 17, 2002, respondent filed an application for limousine emergency temporary authority at F.6000, which was approved on September 3, 2002. On October 2, 2002, respondent filed an application for permanent limousine authority in Allegheny County at Application Docket No. A-00118279, F.2. Said application was approved by Commission Order entered March 10, 2003, pursuant to compliance with requirements set forth. To date, respondent has not met all of the requirements in the compliance order.

3. On July 26, 2003, Enforcement Officer John Addison spoke with John Chapman and asked him if he was operating limousine service in Allegheny County due to a lapse in insurance on file with this Commission. Mr. Chapman stated that he let his insurance lapse because he was discontinuing service. Mr. Chapman stated that he is in the process of selling his limousine. Mr. Chapman advised Officer Addison that the last time he provided service was in December of 2002. The Respondent abandoned or discontinued limousine service without having submitted a letter to this Commission containing a statement that the service is no longer being rendered.

4. That respondent, by failing to submit a letter to this Commission containing a statement that limousine service is no longer being rendered, violated 52 Pa. Code § 3.381(a)(5) and 66 Pa.C.S. § 1102(a)(2).

WHEREFORE, the Bureau of Transportation and Safety Prosecutory Staff hereby requests that the Commission revoke John Chapman, t/a Chapman's Limousine Service's emergency temporary authority at A-00118279, F.6000 and that the Commission dismiss respondent's application at F.2 for non-compliance.

Respectfully submitted,

Michael E. Hoffman, Director Bureau of Transportation and Safety P. O. Box 3265 Harrisburg, PA 17105-3265

VERIFICATION

I, Michael E. Hoffman, hereby state that the facts above set forth are true and correct to the best of my knowledge, information and belief and that I expect to be able to prove the same at any hearing held in this matter. I understand that the statements herein are made subject to the penalties of 18 Pa.C.S. § 4904 relating to unsworn falsification to authorities.

Date: _

Michael E. Hoffman

NOTICE

A. You must file an answer within twenty (20) days of the date of service of this complaint. The date of service is the mailing date as indicated at the top of the Secretarial cover letter for this complaint and notice, 52 Pa. Code § 1.56(a). An answer is a written explanation of circumstances wished to be considered in determining the out come. The answer shall raise all factual and legal arguments that you wish to claim in your defense and must include the reference number of this complaint. Your answer must be verified and the original and three (3) copies sent to:

> James J. McNulty, Secretary Pennsylvania Public Utility Commission P. O. Box 3265 Harrisburg, PA 17105-3265

B. If you fail to answer this complaint within twenty (20) days, the Bureau of Transportation and Safety will request that the Commission issue a Secretarial Letter imposing a penalty. The penalty could include the revocation of your certificate of public convenience or other remedy.

C. If you file an answer which admits or fails to deny the allegations of the complaint, the Bureau of Transportation and Safety will request that the Commission issue a Secretarial Letter imposing a penalty (see B).

D. If you file an answer which contests the complaint, the matter will be assigned to an administrative law judge for hearing and decision.

E. Alternative formats of this material are available, for persons with disabilities, by contacting the Technical Unit at (717) 783-5945.

Complaint

JONATHAN W ALLEN 49 BALDWICK ROAD PITTSBURGH PA 15205

> In Re: Pennsylvania Public Utility Commission v.

> > Jonathan W. Allen C-20030269

Dear Respondent:

On June 13, 2003, the Bureau of Transportation and Safety instituted a complaint against Jonathan W. Allen, respondent, alleging:

"that respondent, on October 30, 2002, at approximately 11:27 a.m., at the Pittsburgh Airport, Findlay Township, Allegheny County, Pennsylvania, permitted a certain 1993 Lincoln bearing Pennsylvania License LM22671. Vehicle Identification No No 1LNLM82W6PY601745, to be operated. At that time, Enforcement Officer Roy Barlett found said vehicle to be transporting three (3) passengers from William Penn Place, Pittsburgh, Allegheny County, Pennsylvania, to Pittsburgh Airport, Coraopolis, Allegheny County, Pennsylvania, for \$40.00. Respondent stated to Officer Barlett that he operated under Crystal Limousine Service's certificate at Application Docket No. A-00119024. On December 10, 2002, Mr. Tom Reardon, of Crystal Limousine Service, denied that respondent was transporting passengers under Crystal Limousine's authority.

Respondent was duly notified that, if an answer was not filed within twenty (20) days of receipt of the complaint, the penalty would be imposed.

The complaint and notice were served on June 19, 2003; and, more than thirty (30) days later, no response has been received from respondent.

Therefore, the allegations in the complaint are admitted and the complaint is sustained.

Respondent, within twenty (20) days of the service of this letter, shall pay a penalty of five hundred dollars (\$500.00) by certified check or money order payable to the Pennsylvania Public Utility Commission, P. O. Box 3265, Harrisburg, Pennsylvania 17105-3265, as provided in the Public Utility Code, 66 Pa.C.S. §§ 3301 and 3315, and shall cease and desist from further violations of the Public Utility Code, 66 Pa.C.S. §§ 101, et seq. and the regulations of the Commission, 52 Pa. Code §§ 1.1 et seq.

The Pennsylvania Department of Transportation is directed, pursuant to 75 Pa.C.S. § 1375(a), to suspend the motor vehicle registration of the vehicle described above.

James J. McNulty Secretary

JAMES J. MCNULTY,

Secretarv

[Pa.B. Doc. No. 03-2433. Filed for public inspection December 19, 2003, 9:00 a.m.]

Telecommunications

A-311281F7000. Verizon Pennsylvania Inc. and Citynet Pennsylvania, LLC. Joint petition of Verizon Pennsylvania Inc. and Citynet Pennsylvania, LLC for approval of adoption of an interconnection agreement under section 252(i) of the Telecommunications Act of 1996.

Verizon Pennsylvania Inc. and Citynet Pennsylvania, LLC, by its counsel, filed on November 28, 2003, at the Pennsylvania Public Utility Commission (Commission), a joint petition for approval of adoption of an interconnection agreement under sections 251 and 252 of the Telecommunications Act of 1996.

Interested parties may file comments concerning the petition and agreement with the Secretary, Pennsylvania Public Utility Commission, P.O. Box 3265, Harrisburg, PA 17105-3265. Comments are due on or before 10 days after the date of publication of this notice. Copies of the Verizon Pennsylvania Inc. and Citynet Pennsylvania, LLC joint petition are on file with the Commission and are available for public inspection.

The contact person is Cheryl Walker Davis, Director, Office of Special Assistants, (717) 787-1827.

> JAMES J. MCNULTY, Secretary

[Pa.B. Doc. No. 03-2434. Filed for public inspection December 19, 2003, 9:00 a.m.]

Telecommunications

A-310186F7000. Verizon Pennsylvania Inc. and Lightyear Communications, Inc. Joint petition of Verizon Pennsylvania Inc. and Lightyear Communications, Inc. for approval of adoption of an interconnection agreement under section 252(i) of the Telecommunications Act of 1996.

Verizon Pennsylvania Inc. and Lightyear Communications, Inc., by its counsel, filed on December 4, 2003, at the Pennsylvania Public Utility Commission (Commission), a joint petition for approval of adoption of an interconnection agreement under sections 251 and 252 of the Telecommunications Act of 1996.

Interested parties may file comments concerning the petition and agreement with the Secretary, Pennsylvania Public Utility Commission, P. O. Box 3265, Harrisburg, PA 17105-3265. Comments are due on or before 10 days after the date of publication of this notice. Copies of the Verizon Pennsylvania Inc. and Lightyear Communications, Inc. joint petition are on file with the Commission and are available for public inspection.

The contact person is Cheryl Walker Davis, Director, Office of Special Assistants, (717) 787-1827.

JAMES J. MCNULTY,

Secretary

[Pa.B. Doc. No. 03-2435. Filed for public inspection December 19, 2003, 9:00 a.m.]

Wholesale Rate for Resale of Telecommunications Services Provided by Verizon Pennsylvania Inc.

Public Meeting held December 4, 2003

Commissioners Present: Terrance J. Fitzpatrick, Chairperson; Robert K. Bloom, Vice Chairperson; Glen R. Thomas; Kim Pizzingrilli; Wendell F. Holland

Wholesale Rate for Resale of Telecommunications Services Provided By Verizon Pennsylvania Inc.; R-00038516

(Order Certifying a Material Question and Staying Proceedings; Stipulation Regarding Material Question Certified to Commission)

Opinion and Order

By the Commission:

Before the Commission for consideration are: (1) an Order Certifying a Material Question and Staying Proceedings issued by Administrative Law Judge (ALJ) Michael C. Schnierle on October 23, 2003 (Order Certifying Material Question); and (2) a Stipulation Regarding Material Question Certified to Commission (Stipulation) in the previously captioned proceeding.¹ ALJ Schnierle, for reasons explained more fully, has stayed the proceeding relative to the previously captioned rate proceeding pending the Commission's Answer to the following Material Question:

Should this proceeding be terminated immediately and a new investigation begun into the combined resale rates of Verizon Pennsylvania, Inc. and Verizon North, [Inc.] or does the Commission wish to reconsider its original order regarding the scope of this proceeding, expand the scope to include Verizon North, [Inc.], and publish its reconsideration order in the Pennsylvania Bulletin with a new deadline for petitions to intervene?

Discussion

The underlying proceeding was initiated by the Com-mission for the purpose of establishing new wholesale rates for the resale of telecommunications services by Verizon Pennsylvania Inc. (formerly Bell Atlantic-Pennsylvania, Inc.) (Verizon PA) to retail subscribers under 47 U.S.C. § 252(d)(3) and other applicable law.² Verizon PA's existing wholesale rates had been declared unlawful by the United States Court of Appeals for the Third Circuit.³

By Order entered October 1, 2003, ALJ Schnierle denied a Petition filed by FSN to intervene in Verizon PA's wholesale rate proceeding. ALJ Schnierle denied the Petition based on timeliness, as FSN's Petition was filed almost 2 months after the date for intervention set by the Commission. The ALJ explained in his Order Certifying a Material Question that publication of the document in the Pennsylvania Bulletin constituted constructive notice of

¹ The Stipulation was filed by the following: Verizon Pennsylvania Inc. (Verizon PA), Verizon North Inc. (Verizon North), the Office of Consumer Advocate (OCA), the Office of Trial Staff (OTS), the Office of Small Business Advocate (OSBA), Full Service Computing Corporation t/a Full Service Network (FSN) and Curry Communications

Computing comparison of run berner retries retries (correction) and correct retries. Inc. (Curry) (collectively referred to as Stipulating Parties). ² See Wholesale Rate for Resale of Telecommunications Services Provided by Verizon Pennsylvania Inc.; Docket No. R-00038516 (Order entered June 16, 2003) (hereinafter,

Prennsylvania Inc.; Docket No. R-00038516 (Order entered June 16, 2003) (hereinafter, June 16, 2003 Order).
 ³ MCI Telecom. Corp. v. Bell Atlantic-Pa., 271 F.3d 491, 519-520 (3d Cir. 2001), cert. denied 123 S. Ct. 340 (2002) (reversing District Court judgment upholding the rates). The relevant District Court proceeding is MCI Telecom. Corp. v. Bell Atlantic-Pa., Civil Action No. 03-685 (E.D. Pa.), originally filed at Civil Action No. CV-97-1857 (M.D. of Pa.).

the order to all persons. 45 Pa.C.S. § 904; 52 Pa. Code § 5.201. Furthermore, the ALJ indicated in his Order Certifying a Material Question that he reviewed the list attached to the Commission's Order in the Commission's document folder for the case and determined that FSN was listed as one of the carriers served. (Order Certifying Material Question at 3.)

On October 3, 2003, FSN filed a Motion for Reconsideration or Certification of a Material Question and Stay of Proceedings, or in the alternative, to certify the ALJ's denial to the Commission. FSN also sought a stay of proceedings pending consideration of the certification question. On October 7, 2003, Curry filed its Petition to intervene. Curry's Petition is currently being held in abeyance pending Commission action on the Material Question.

On October 8, 2003, Verizon PA filed its direct testimony. That testimony included resale cost studies for both Verizon PA and Verizon North. Verizon's witness, Bruce Meacham, proposed in his testimony to expand the scope of the investigation to include Verizon North and set a single discount rate for both Verizon PA and Verizon North. (Verizon St. 1.0 at 31.) Verizon witness Meacham testified that "it would be an expeditious and efficient use of party and Commission resources to set a statewide discount for both companies in the same proceeding." (Verizon St. 1.0 at 7-8.)

FSN, joined by the OTS and the OCA, are all of the opinion that FSN should not be held to the deadlines established in the Commission's June 16, 2003 Order, because FSN does not subscribe to the *Pennsylvania Bulletin* and it has no record of ever having received the Order in the mail. These Parties argue that the June 16, 2003 Order, instituting this proceeding, was not served by certified mail, and consequently, the Commission has no proof that FSN actually received the order.⁴

In addition to the previous arguments in support of FSN, the OCA individually argues that because Verizon PA has attempted to expand the scope of this proceeding by including Verizon North, as well as Verizon PA, publication of the Commission's Order, which mentioned and concerned only Verizon PA, was inadequate to serve as notice of the true scope of the proceeding. Verizon PA responded that the *Pennsylvania Bulletin* may be viewed on the Pennsylvania World Wide Web site for free and that granting the relief sought by FSN would defeat the purpose of setting a deadline for intervention and publishing said deadline in the *Pennsylvania Bulletin*.

The ALJ agreed with the OCA's argument concerning the scope of this proceeding. The ALJ reasoned that if Verizon PA's belated attempt to expand the proceeding to include Verizon North is allowed, then the publication of the Commission's Order in the *Pennsylvania Bulletin* constitutes inadequate notice. At the same time, the ALJ agrees with Verizon PA that addressing both companies' wholesale discount rates in the same proceeding would be more efficient, but that it can be done only after the public is given proper notice. Based on the foregoing, the ALJ reasoned that this case must either be terminated and a new one, begun with proper notice published in the *Pennsylvania Bulletin* or that the Commission must reconsider its June 16, 2003 Order, modify the scope of the proceeding and publish its reconsideration order in the *Pennsylvania Bulletin* with a new deadline for petitions to intervene.

Consistent with the previous reasoning, the ALJ stayed the proceeding pending the Commission's Answer to the subject Material Question. Instead of having the Commission respond to the certified Material Question posed by the ALJ, the Stipulating Parties⁵ propose that the case proceed in the following manner:

3. The Stipulating Parties consent to the entry of an order stating that the scope of this proceeding will include determining the wholesale rate for resale of telecommunications services provided by Verizon Pennsylvania Inc. and Verizon North Inc. to retail subscribers pursuant to 47 U.S.C. § 252(d)(3). The order will promptly be published in the *Pennsylvania Bulletin* and will provide that, in light of the addition of Verizon North to this proceeding, a new intervention deadline will be established and any Petition to Intervene must be filed within 20 days after publication of such order in the *Pennsylvania Bulletin*. A proposed form of Order is attached.

4. The Stipulating Parties agree that the petitions to intervene of FSN and Curry should be granted.

5. Within one week after the new intervention deadline, the Stipulating Parties and any additional parties that file timely interventions will submit an agreed-upon procedural schedule to the presiding officer, or to the extent the parties are unable to agree will submit any unresolved scheduling matters to the presiding officer for resolution.

(Stipulation at 2.)

Based on our review and evaluation of the Stipulation, we conclude that the proposed resolution, as set forth in the Stipulation, is in the public interest and would result in an efficient use of the Parties' and this Commission's time and resources. Therefore, we shall grant the Stipulation Regarding Material Question Certified to Commission, consistent with the ordering paragraphs drafted by the Stipulating Parties, with minor modifications, and which are incorporated in the Ordering Paragraphs of this Opinion and Order. Finally, we note that our granting of the Stipulation will render the certified Material Question moot; *Therefore*,

It Is Ordered That:

1. The proceeding initiated by our Order entered June 16, 2003, at Docket No. R-00038516, is modified and shall include the determination of wholesale rate(s) for resale of telecommunications services provided by Verizon Pennsylvania Inc. and Verizon North Inc. to retail subscribers under 47 U.S.C. § 252(d)(3) and other applicable law.

2. The expanded proceeding shall be assigned to the Office of Administrative Law Judge (OALJ), for further proceedings before the OALJ as shall be consistent with this Opinion and Order.

3. The Petitions to Intervene filed by Full Service Computing Corporation t/a Full Service Network and Curry are granted.

 $^{^{\}rm 4}$ It is noted that, in addition to publication in the *Pennsylvania Bulletin*, the Commission mass-mailed supplemental notices to all telecommunications resellers of record. That mass mailing was not mailed as "certified mail." The ALJ opined that although the noncertified mailing of supplemental notice was not necessary, it is not prohibited (45 Pa.C.S. § 907) and the supplemental, noncertified, mailing of notice to all resellers did not undermine the effectiveness of the notice published in the *Pennsylvania Bulletin*. (Order Certifying Material Question at 3.)

 $^{^5}$ Stipulating Parties comprise the following: Verizon PA, Verizon North, the OCA, the Commission's OTS, the OSBA, FSN and Curry.

4. The Secretary shall cause this Opinion and Order to be published in the *Pennsylvania Bulletin*.

5. Any Petition to Intervene must be filed within 20 days after publication in the *Pennsylvania Bulletin*.

6. The certified Material Question presented by ALJ Schnierle on October 22, 2003, is rendered moot.

JAMES J. MCNULTY, Secretary

[Pa.B. Doc. No. 03-2436. Filed for public inspection December 19, 2003, 9:00 a.m.]

PUBLIC SCHOOL EMPLOYEES' RETIREMENT BOARD

Hearings Scheduled

Hearings have been scheduled, as authorized by 24 Pa.C.S. Part IV (relating to Public School Employees' Retirement Code), in connection with the Public School Employees' Retirement System's (System) denial of claimants' requests concerning the indicated accounts.

The hearings will be held before a hearing examiner at the Public School Employees' Retirement System, 5 North Fifth Street, Harrisburg, PA 17101:

| January 14, 2004 | Lawrence Nydes (Purchase of Service) | 1 p.m. |
|-------------------|--|-----------|
| | Shirley McIntire (Health Option) | 2:30 p.m. |
| January 21, 2004 | James H. Hudson (Class T-D Membership) | 1 p.m. |
| | Heather N. Scullin (Class T-D Membership) | 2:30 p.m. |
| February 4, 2004 | Theodore A. Reitz (Act 234) | 1 p.m. |
| | Ralph A. Cardella (Class T-D Membership) | 2:30 p.m. |
| February 25, 2004 | Joseph A. Digiorgio (Purchase of Service) | 1 p.m. |
| | Joyce Hughes (Purchase of Service) | 2:30 p.m. |

Persons with a disability who wish to attend the listed hearings and require an auxiliary aid, service or other accommodation to participate in the proceedings should contact Marilyn Fuller-Smith, Assistant to the Executive Director, (717) 720-4921 to discuss how the System may best accommodate their needs.

Parties may appear with or without counsel and offer relevant testimony or evidence to support their respective positions. The hearings will be held in accordance with the requirements of 2 Pa.C.S. §§ 501—508 and 701—704 (relating to the Administrative Agency Law). Under 22 Pa. Code § 201.1 (relating to applicability of general rules), procedural matters will be in conformance with 1 Pa. Code Part II (relating to the General Rules of Admini-

istrative Practice and Procedure) unless specific exemption is granted.

> JEFFREY B. CLAY, Executive Director

[Pa.B. Doc. No. 03-2437. Filed for public inspection December 19, 2003, 9:00 a.m.]

STATE BOARD OF EDUCATION

Meetings Scheduled for 2004

Regular meetings of the State Board of Education (Board), Councils of Basic and Higher Education (Councils) and the State Board for Vocational Education will be held on the following dates:

January 21—22, 2004 March 17—18, 2004 May 19—20, 2004 July 21—22, 2004 September 15—16, 2004 November 17—18, 2004

Unless due and timely notice to the contrary is given, these meetings will be held in the Conference Rooms on the Lobby Level and First Floor of the Education Building, 333 Market Street, Harrisburg.

Persons with disabilities needing special accommodations to attend the meetings may contact the Board at (717) 787-3787 at least 24 hours in advance so that arrangements can be made.

This schedule of meetings as well as future notices of special meetings, hearings and roundtables of the Board, the Councils and committees will be posted on the Board's website.

> KARL R. GIRTON, Chairperson

[Pa.B. Doc. No. 03-2438. Filed for public inspection December 19, 2003, 9:00 a.m.]

STATE EMPLOYEES' RETIREMENT BOARD

Hearings Scheduled

Hearings have been scheduled, as authorized by 71 Pa.C.S. Part XXV (relating to State Employees' Retirement Code), in connection with the State Employees' Retirement System's denial of Claimants' requests concerning the indicated accounts.

The hearings will be held before a hearing examiner at the State Employees' Retirement System, 30 North Third Street, Fifth Floor, Harrisburg, PA 17101:

| January 28, 2004 | Julius W. Taylor, Jr. (AA Service Credit) | 1 p.m. |
|------------------|---|--------|
| January 29, 2004 | Arthur Randal Thomas (Purchase of Service) | 1 p.m. |

Parties in each respective case may appear with or without counsel and offer relevant testimony or evidence to support their respective positions. The hearings will be held in accordance with the requirements of 2 Pa.C.S. \S 501—508 and 701—704 (relating to the Administrative Agency Law). Under 4 Pa. Code § 250.01 (relating to applicability of general rules), procedural matters will be in conformance with 1 Pa. Code Part II (relating to the

General Rules of Administrative Practice and Procedure) unless specific exemption is granted.

JOHN BROSIUS,

Secretary

[Pa.B. Doc. No. 03-2439. Filed for public inspection December 19, 2003, 9:00 a.m.]

STATE CONTRACTS INFORMATION DEPARTMENT OF GENERAL SERVICES

Act 266 of 1982 provides for the payment of interest penalties on certain invoices of "qualified small business concerns". The penalties apply to invoices for goods or services when payments are not made by the required payment date or within a 15 day grace period thereafter.

Act 1984-196 redefined a "qualified small business concern" as any independently owned and operated, for-profit business concern employing 100 or fewer employees. See 4 Pa. Code § 2.32. The business must include the following statement on every invoice submitted to the Commonwealth: "(name of business) is a qualified small business concern as defined in 4 Pa. Code 2.32."

- A business is eligible for payments when the required payment is the latest of:
- The payment date specified in the contract.

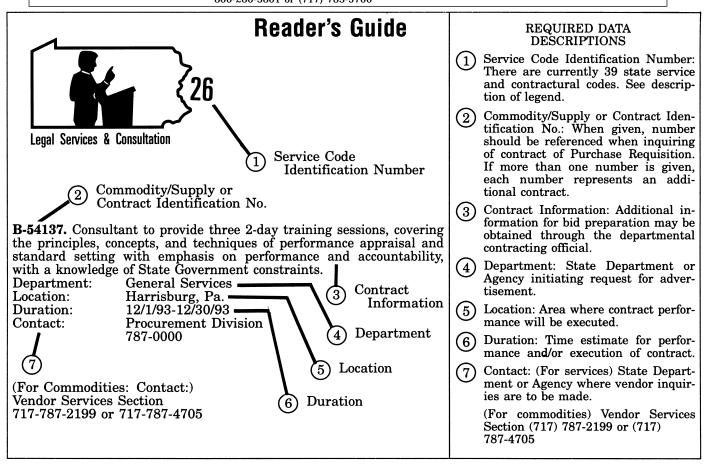
30 days after the later of the receipt of a proper invoice or receipt of goods or services.

The net payment date stated on the business' invoice.

A 15-day grace period after the required payment date is provided to the Commonwealth by the Act.

For more information: contact: Small Business Resource Center

PA Department of Community and Economic Development 374 Forum Building Harrisburg, PA 17120 800-280-3801 or (717) 783-5700



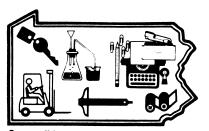
PA TREASURY BUSINESS OUTLET—PLUG INTO IT!

The Treasury Department's Bureau of Contracts and Public Records can help you do business with state government agencies. Our efforts focus on guiding the business community through the maze of state government offices. The bureau is, by law, the central repository for all state contracts over \$5,000. Services are free except the cost of photocopying contracts or dubbing a computer diskette with a list of current contracts on the database. A free brochure explains how to take advantage of available services.

Contact: Bureau of Contracts and Public Records

Pennsylvania State Treasury Room 201 Finance Building Harrisburg, PA 17120 717-787-4586 1-800-252-4700 BizOutlet@patreasury.org

> BARBARA HAFER, State Treasurer




Commodities

020S21 Temporary rental of new or used modular office approximately 64' x 24'. Will probably be placed on blacktop parking lot. To request a bid package, e-mail to JAMIELE@state.pa.us or fax to 814-765-0424 to attention of Janis Miele, your company name, address, contact person, phone, fax, and e-mail address.

| Department: | Transportation |
|-------------|--|
| Location: | Engineering District 2-0, Clearfield, PA |
| Duration: | Estimated 1-year contract with two separate 1-year renewals at |
| | PENNDOT's option |
| Contact: | Janis Miele, (814) 765-0404 |

SERVICES



Barber Services

CN# 00006422 Beauty/barber services for individuals of the Altoona Center. Contrac-tor will perform haircuts, permanents and styling. Vendor will supply his/her own equipment and supplies. Altoona Center will provide space and chair. Vendor will provide service anytime after the evening meal, weekdays and Saturdays at the vendor's convenience. All work must be performed at the Altoona Center. Vendor must provide a copy of current license. Although services are for the Altoona Center, the paperwork will be done at the Ebensburg Center. Complete bid specifications can be obtained from the Purchasing Office at Ebensburg Center. Department: Public Welfare Location: Altoona Center. 1515 Fourth Street. Altoona. PA 16601

Location:

Altoona Center, 1515 Fourth Street, Altoona, PA 16601 Contract is anticipated to begin July 1, 2004, and end June 30, 2007. Nannette McCreary, Purchasing Office, (814) 472-0290 Duration: Contact:




Computer Related Services

IFB No. 103-I-1936030000 Data entry services required by the Campaign Finance Division of the Bureau of Commissions, Elections and Legislation. **Department:** State

Location: Duration: **Contact:**

Room 308, North Office Building, Harrisburg, PA 17120 Judith Holjes, (717) 783-7210



Construction & Construction Maintenance

1500-20225 Contractor shall provide all equipment, material and labor to repair a 210 ft. red radio brick chimney at Boiler Plant at State Correction Institution at Camp Hill, PA.

| Department: Location: | Corrections State Correction Institution at Camp Hill, Boiler Plant, 2500 |
|--------------------------|--|
| | Lisburn Rd., Camp Hill, PA 17011 |
| Duration: | January 18, 2003 to June 30, 2004 |
| Contact: | Jeffery Wright, (717) 975-5200 |

Engineering Services

PennDOT-ECMS The Pennsylvania Department of Transportation has established a website advertising for the retention of engineering firms. You can view these business opportunities by going to the Department of Transportation's Engineering and Construction Management System at www.dot2.state.pa.us.

| Department: | Transportation |
|-------------|---------------------|
| Location: | Various |
| Contact: | www.dot2.state.pa.u |
| | |



Environmental Maintenance Service

OSM 35(3738)101.1 Abandoned Mine Reclamation, North Golf Course. The principal items of work and approximate quantities include 97,350 cubic yards of grading and 7.5 acres of seeding. This project issues on December 19, 2003 and bids will be opened on January 13, 2004 at 2:00 p.m. Payment in the amount of \$10.00 must be received before bid documents will be sent. Federal funds are available for this project from the \$37.8 million 2001 Pennsylvania AML Grant.

| Department: | En | vir | onme | ental | Pro | tection | |
|-------------|----|-----|------|-------|-----|---------|--|
| | | | | | | | |

- Location:
- Taylor Borough, Lackawanna County, PA 160 calendar days after the official starting date. Construction Contracts Section, (717) 783-7994 Duration: Contact:



Janitorial Services

FM 8709 Furnish materials, equipment, and labor to perform janitorial services three (3) visits per week at the Troop D, New Castle Station. The detailed work schedule and bid specifications must be obtained from the Facility Management Division, 717-705-5952.

Department: State Police

Troop D, New Castle, RD #5, Box 5265, New Castle, PA 16105 March 1, 2004 through June 30, 2006 Helen M. Fuhrman, (717) 705-5952 Location: **Duration**:

Contact:

FM 8710 Furnish all materials, equipment, and labor to perform janitorial services three (3) visits per week at the PA State Police, Troop B, Findlay Station, as per bid specification FM 8710. The detailed work schedule and bid specifications will be forwarded upon notification of request for quote from the Facility Management Division.

| Department: | State Police |
|-------------|---|
| Location: | Troop B, Findlay Station, 449 McCormick Road, Moon Township, PA |
| | 15108 |
| Duration: | February 1, 2004, through June 30, 2005 |
| Contact: | Helen M. Fuhrman, (717) 705-5952 |



Property Maintenance

W-0508-0308 Remove existing built-up tar roofing. Install foam insulation and E.D.P.M. roofing on north wing of Reed Bldg.

| Department: | Public Welfare |
|-------------|--|
| Location: | North Central Secure Treatment Unit, Reed Building, 210 Clinic |
| | Road, Danville, PA (located on the grounds of the Danville State |
| | Hospital) |
| Duration: | Unknown |
| Contact: | Nikki Koser, Purchasing Agent, (717) 789-5508 |

091908 Roadside Mowing, along I-99 including ramps, in Bedford County. Estimated 274.1 acres per cycle. Two (2) required cycles with a 3rd and 4th cycle possible as conditions dictate during a 12 month period. This will be a 2 year contract with possible renewal/extensions. **Department**: Transportation D

| Jepartment: | Transportation |
|-------------|-------------------------|
| anation | I 00 Deedeide and Domne |

| Duration: | 2 year contract with possible renewal/extensions. Starting date is |
|----------------|--|
| | May 1, 2004. |
| ~ · · · | T D V (014) 000 7110 |

Contact: Thomas R. Yocum, (814) 696-7116

093907 Roadside Mowing, along State Routes 22 and 219, to include ramps, in Cambria County. Estimated 312.7 acres per cycle. Two (2) required cycles with a 3rd and 4th cycle possible as conditions dictate during a 12 month period. This will be a 2 year contract with possible renewal/extensions. Must submit a request for bid package

year contract with possible renewal categories by December 31, 2003. Department: Transportation Location: State Routes 22 and 219 and ramps. Duration: 2 year contract with possible renewal/extensions. Starting date is July 1, 2004. The Department of the start of the start




Security Services

113-1076 Contractor to furnish, install and maintain resident wander protection system. To be above or approved equal to Watchmate as manufactured by Functional Systems, Dix Hills, NY 11746. **Department:** Military Affairs **Location:** Southwestern Veterans Center, 7060 Highland Dr., Pittsburgh, PA 15206 Department: 01/0004 or 20/0004

Duration: Contact:

01/01/2004—06/30/2004 Kenneth Wilson, (412) 665-6727



Miscellaneous

RFA Application guidelines for Charter School Planning, Implementation and Dissemi-nation Grants will be available beginning Monday, December 8, 2003. Grant eligibility requirements and deadlines for grants can be found at the Pennsylvania Department of Education's website at www.pde.state.pa.us/charter_schools under Grants and Funding, Through the Charter School Competitive Grant process, PDE seeks to expand the number of quality charter schools; improve the services of recently established charter schools; and dissemination best practices of highly successful charter schools and also by calling the Office of School Services at (717) 705-8019. Department: Education Location: Office of School Services, 333 Market St., 5th Floor, Harrisburg, PA 17126-0333 Duration: See grant annitization for deadlines for each tier.

See grant application for deadlines for each tier. JaneAnn Baney, (717) 705-8019 **Duration**:

Contact: [Pa.B. Doc. No. 03-2440. Filed for public inspection December 19, 2003, 9:00 a.m.]

DESCRIPTION OF LEGEND

- 1 Advertising, Public Relations, Promotional Materials
- 2 Agricultural Services, Livestock, Equipment, Supplies & Repairs: Farming Equipment Rental & Repair, Crop Harvesting & Dusting, Animal Feed, etc.
- **3** Auctioneer Services
- **4** Audio/Video, Telecommunications Services, Equipment Rental & Repair
- 5 Barber/Cosmetology Services & Equipment
- **6** Cartography Services
- 7 Child Care
- 8 Computer Related Services & Equipment Repair: Equipment Rental/Lease, Programming, Data Entry, Payroll Services, Consulting
- **9** Construction & Construction Maintenance: Buildings, Highways, Roads, Asphalt Paving, Bridges, Culverts, Welding, Resurfacing, etc.
- **10** Court Reporting & Stenography Services
- 11 Demolition—Structural Only
- **12** Drafting & Design Services
- **13** Elevator Maintenance
- 14 Engineering Services & Consultation: Geologic, Civil, Mechanical, Electrical, Solar & Surveying
- **15** Environmental Maintenance Services: Well Drilling, Mine Reclamation, Core & Exploratory Drilling, Stream Rehabilitation Projects and Installation Services
- **16** Extermination Services
- 17 Financial & Insurance Consulting & Services
- **18** Firefighting Services
- **19** Food
- **20** Fuel Related Services, Equipment & Maintenance to Include Weighing Station Equipment, Underground & Above Storage Tanks
- 21 Hazardous Material Services: Abatement, Disposal, Removal, Transportation & Consultation

- 22 Heating, Ventilation, Air Conditioning, Electrical, Plumbing, Refrigeration Services, Equipment Rental & Repair
- 23 Janitorial Services & Supply Rental: Interior
- 24 Laboratory Services, Maintenance & Consulting
- 25 Laundry/Dry Cleaning & Linen/Uniform Rental
- 26 Legal Services & Consultation
- 27 Lodging/Meeting Facilities
- 28 Mailing Services
- **29** Medical Services, Equipment Rental and Repairs & Consultation
- **30** Moving Services
- **31** Personnel, Temporary
- 32 Photography Services (includes aerial)
- **33** Property Maintenance & Renovation—Interior & Exterior: Painting, Restoration, Carpentry Services, Snow Removal, General Landscaping (Mowing, Tree Pruning & Planting, etc.)
- **34** Railroad/Airline Related Services, Equipment & Repair
- **35** Real Estate Services—Appraisals & Rentals
- **36** Sanitation—Non-Hazardous Removal, Disposal & Transportation (Includes Chemical Toilets)
- **37** Security Services & Equipment—Armed Guards, Investigative Services & Security Systems
- **38** Vehicle, Heavy Equipment & Powered Machinery Services, Maintenance, Rental, Repair & Renovation (Includes ADA Improvements)
- **39** Miscellaneous: This category is intended for listing all bids, announcements not applicable to the above categories

DONALD T. CUNNINGHAM, Jr. Secretary